





Cherokee County, KS Flood Risk Review Meeting

Hybrid Meeting

March 6, 2023

While we are waiting, please enter your name and community in the chat box!

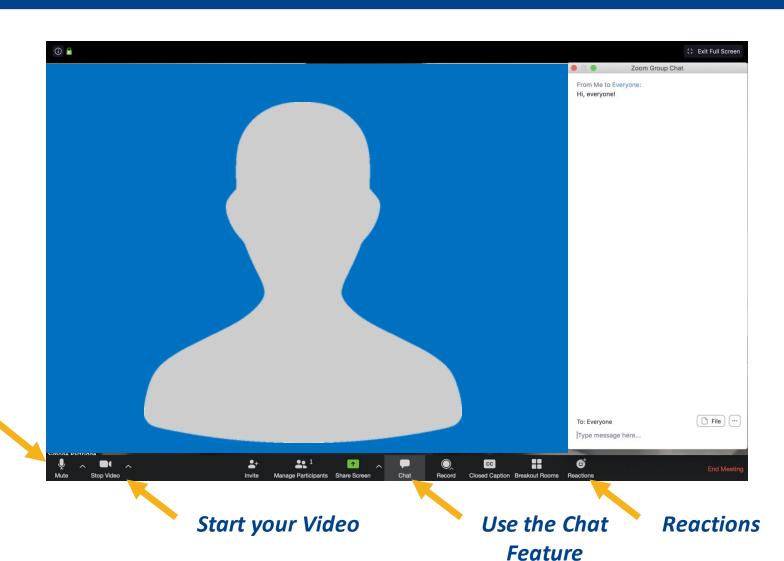
THARKOU

We appreciate the time you are giving to this work and we want to use it wisely.

Your feedback at this point in the project is very important.

Zoom Features





Mute / Unmute



Rules of the Road

- Attendees joining on Zoom will be muted during the presentation to help eliminate background noise.
- Use the chat to ask questions during the presentation! We will pause for questions at various stopping points.
- If you want to share your video, please do!
- For technical difficulties, send a private chat to William Pace; or email William.Pace@ks.gov
- We'll be recording this webinar for those who aren't able to attend today.

Intros



Kansas Department of Agriculture

Joanna Rohlf, CFM, GISP Floodplain Mapping Coordinator

William Pace, CFM
Floodplain Mapping Specialist

Patrick Bonine
Floodplain Mapping Specialist

Tara Lanzrath, CFM
State NFIP Coordinator

Cheyenne Sun Eagle, CFM NFIP Specialist

FEMA - Region VII

Dawn Livingston – Regional Project Officer



WSP USA Environment & Infrastructure Inc.

Larry Sample, PE - Project Manager

Lisa Tuckwin, GISP, CFM – Lead GIS Analyst



Today's Goals



- Review how we developed your flood risk data
- Get your feedback on the flood risk data
- Review future steps

Main Takeaway: We want your feedback while your map is still in draft form and there is time to incorporate feedback

First, a brief recap



Over the past 30 years, flooding has been more dangerous in the U.S. than any other weather-related problem. To minimize flood damage, we must first understand where the risk is.

Why Have Floodplain Maps?



- Understand the risk so you can make informed planning decisions and avoid future flood damage in your community.
- Determine where flood insurance is needed and rate its cost.
 - Flood Insurance Rate Map (FIRM)
- Provide the basis for updating community floodplain management ordinances.
 - These ordinances are your tool for reducing your community's vulnerability to flood risk.

FEMA Floodplain Mapping Program



- Risk Mapping Assessment and Planning (Risk MAP)
- Supports the National Flood Insurance Program (NFIP); performed on a watershed basis.
- Consists of both Regulatory and Non-Regulatory Products.
- Through Risk MAP, we provide updated floodplain maps, as well as other (free!) data and tools that can help you plan to reduce your community's risk.





National Flood Insurance Program



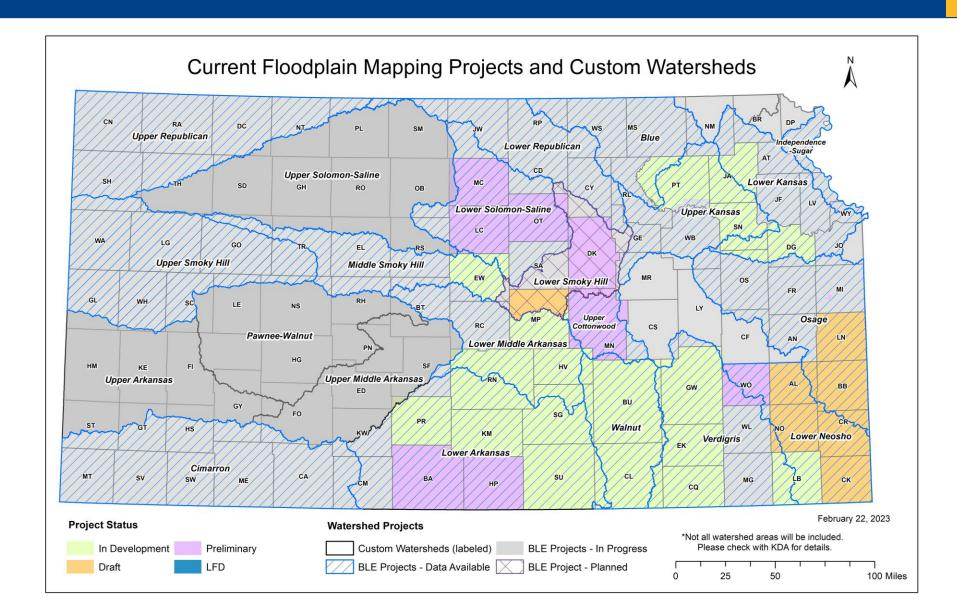
Benefits of the NFIP

- Property owners would be able to insure against flood losses
- Qualify for federal grants or loans for development
- Qualify for federal disaster assistance for damages caused by a flood
- Adoption of a floodplain management ordinance leads to smart development against flood risk

Any questions?

We Do This Work Across Kansas





How Did We Get Here?



- Base Level Engineering (BLE) 2020
 - Gives us early insight into your flood risk
 - Lower Neosho Upper DD Watershed BLE Project
 - Kickoff Meeting held on November 19, 2019
 - Discovery and Initial Map Review Meeting held April 15, 2020
 - Cherokee County Effective Mapping is dated November 2008
 - Through Discovery and conversations with County stakeholders, it was determined that updated modeling and mapping would benefit Cherokee County.

How Did We Get Here?



- Data Development 2021- 2023
 - Kickoff Meeting held on July 15, 2021
 - Discussed Project Scope & Modeling Methods
 - Enhance the engineering analysis
 - Develop regulatory draft floodplain maps
 - Develop Flood Insurance Study
 - Develop flood risk data tools for your community



Cherokee County 2021 Proposed Mapping Updates

Scoped Studies

New Zone A - Gage Analysis

New Zone A studies will be developed for these streams using 2D "excess rainfall-on grid" hydrology calibrated to Gage Analysis Flows, and 2D Hec-Ras hydraulics.

New Zone A - Excess Rainfall on Grid

New Zone A studies will be developed for these streams using 2D "excess rainfall-on grid" hydrology and 2D Hec-Ras hydraulics.

New Enhanced Zone A - Excess Rainfall on Grid

New Enhanced Zone A studies will be developed for these streams using 2D "excess rainfall-on grid" hydrology and 2D Hec-Ras hydraulics. Floodways will not be developed. Field measured structure data will be incorporated into the modeling.

New Enhanced Zone A -Gage Analys is

New Enhanced Zone A studies will be developed for these streams using 2D "excess rainfall-on grid" hydrology calibrated to Gage Analysis Flows, and 2D Hec-Ras hydraulics. Floodways will not be developed. Field measured structure data will be incorporated into the modeling.

New Zone AE with Floodway - Excess Rainfall on Grid

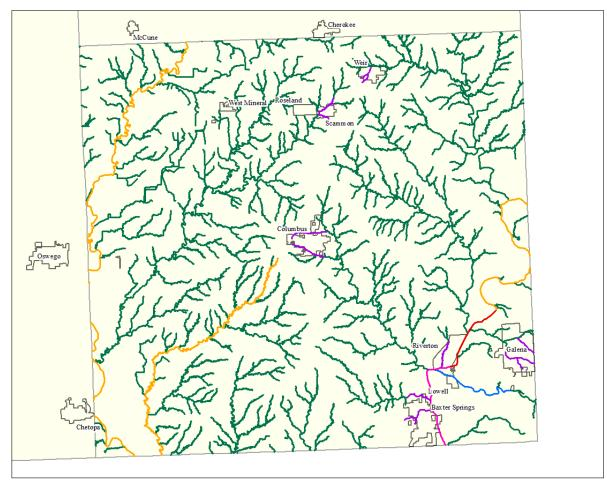
New Zone AE studies will be developed for these streams using 2D "excess rainfall-on grid" hydrology and 2D Hec-Ras hydraulics. Floodways will be developed. Field measured structure data will be incorporated into the modeling. BFEs will be shown on the maps.

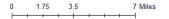
New Zone AE - Excess Rainfall on Grid

New Zone AE studies will be developed for these streams using 20 "excess rainfall-on grid" hydrology and 2D Hec-Ras hydraulics. Field measured structure data will be incorporated into the modeling. Floodways will not be developed. BFEs will be shown on the maps.

New Zone AE - Gage Analysis

New Zone AE studies will be developed for these streams using 2D "excess rainfall-on grid" hydrology calibrated to Gage Analysis Flows and 2D Hec-Ras hydraulics. Field measured structure data will be incorporated into the modeling. BFEs will be shown on the maps.

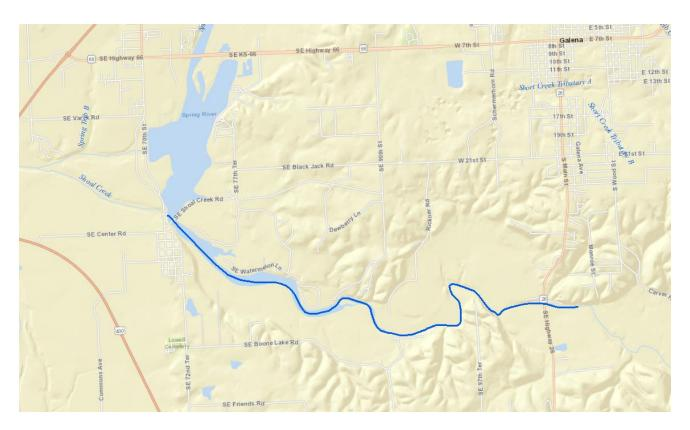






Zone AE with Floodway - one-dimensional (1D) model utilizing excess rainfall on grid hydrology and the inclusion of field measured structures.

Shoal Creek near Galena





Zone AE without Floodway – two-dimensional (2D) model utilizing excess rainfall on grid hydrology and the inclusion of field measured structures

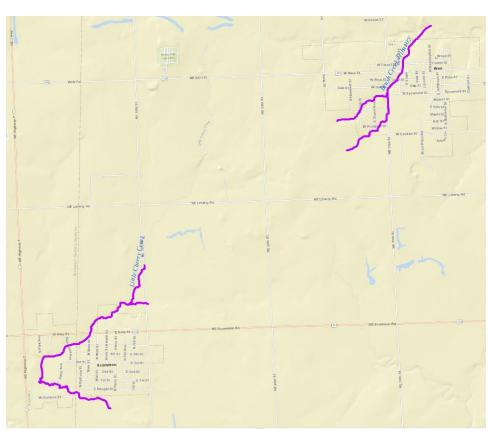
Spring River near Galena





Enhanced Zone A - two-dimensional (2D) models utilizing excess rainfall on grid hydrology and the inclusion of field measured structures

- Little Cherry Creek and 2 Tributaries near Scammon
- 2 Tributaries to Brush Creek near Weir





Enhanced Zone A - two-dimensional (2D) models utilizing excess rainfall on grid hydrology and the inclusion of field measured structures

2 Tributaries to Brush Creek near Columbus

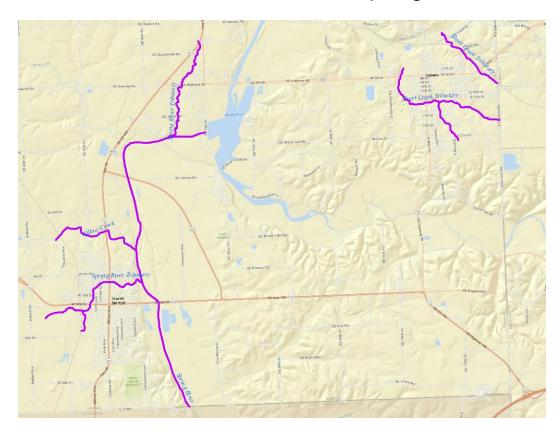




Enhanced Zone A - two-dimensional (2D) models utilizing excess rainfall on grid hydrology and the inclusion of field measured structures

Spring River and 3 Tributaries and Willow Creek near Baxter Springs

 3 Tributaries to Short Creek near Galena

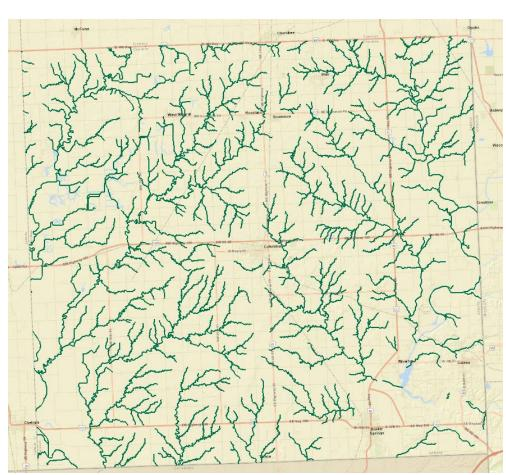




Zone A - Base Level 2D Hydrology and Hydraulic models utilizing excess rainfall

on grid hydrology

Remainder of County



Definitions





Hydrology *How Much Water?*



Hydraulics
How High Will Water Get?



Data Gathered

- Information gathered during the BLE Phase of the project was incorporated and/or used for validation of modeling
- Survey and as-built plan information was gathered for bridge and culvert openings for enhanced areas



LiDAR Data

- Updated digital floodplain maps will be developed on the 2012 acquired LiDAR
- 2018 LiDAR recently became available
- Comparison between the 2018 and 2012 LiDAR was performed
- Did not result in enough change in ground elevation to significantly impact the floodplain boundaries

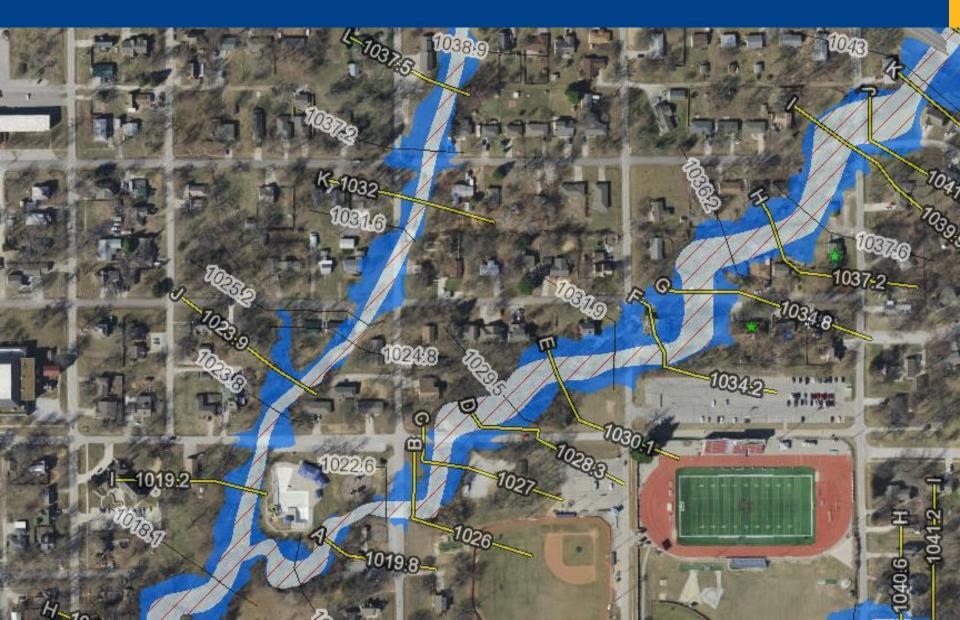


Levees

- There are 6 non-accredited agricultural levees in the county.
 - LCK-0006 Neosho River
 - LCK-0031 Cherry Creek
 - LCK-0032 Cherry Creek
 - LCK-0034 Cherry Creek
 - LCK-0048 Fly Creek
 - LLB-0005 Neosho Creek
- These levees are overtopped for the 1% annual chance storm and are considered hydraulically insignificant.
- The new mapping is based on a Natural Valley Procedure which reflects the levee geometry in the hydraulic model but allows water to flow on either side of the levee.

Example of Zone AE with Floodway





Example of Zone A

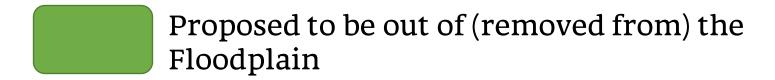




Changes Since Last FIRM

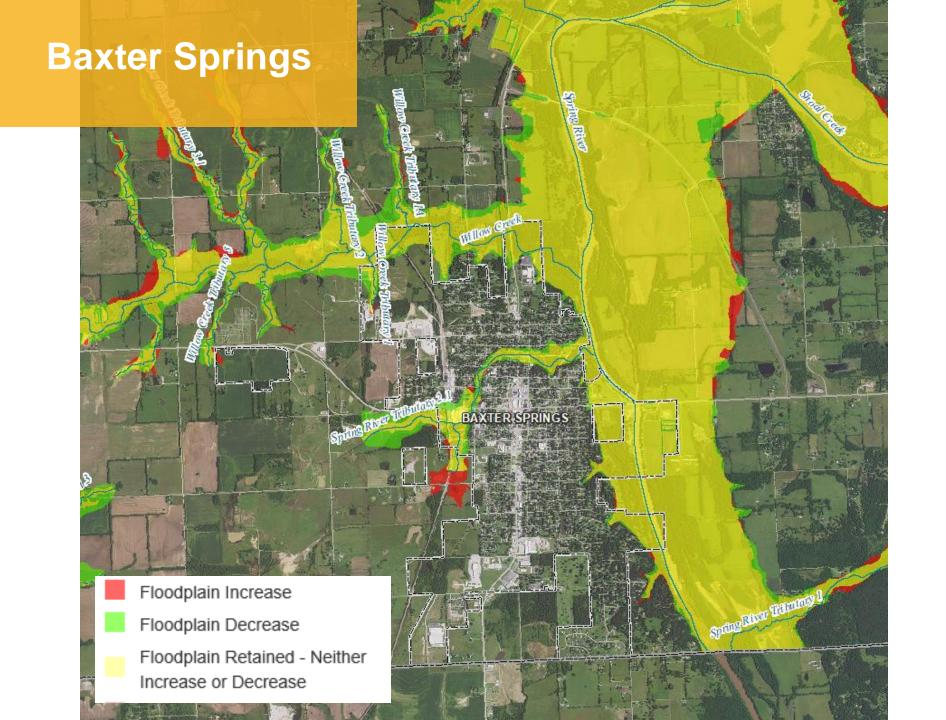


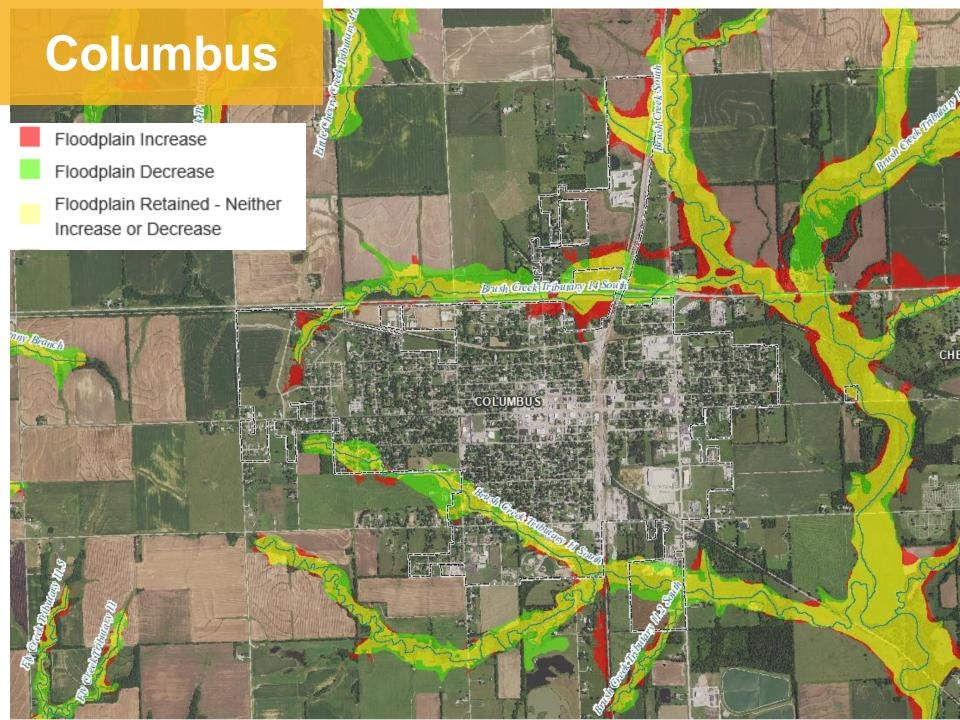
Compares the Draft Floodplains to the Current Effective Floodplains

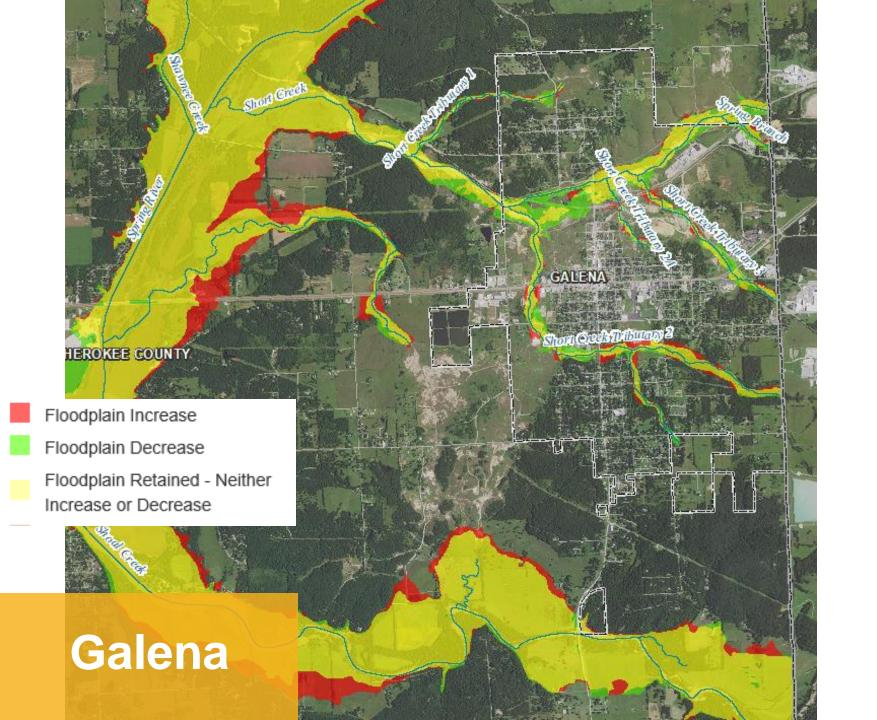


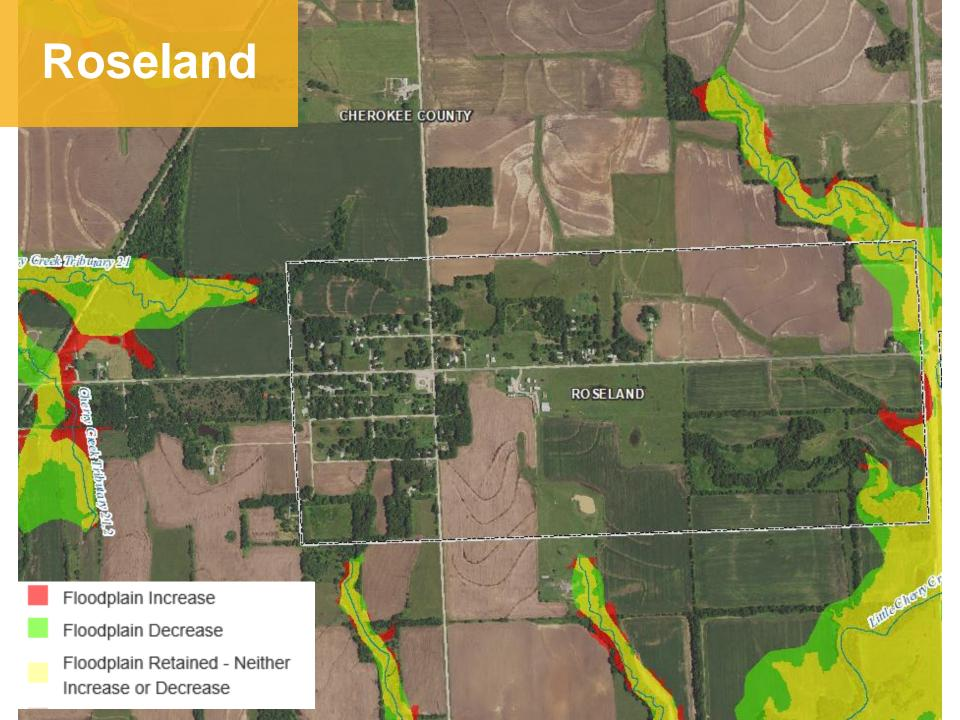
Proposed to remain in the Floodplain

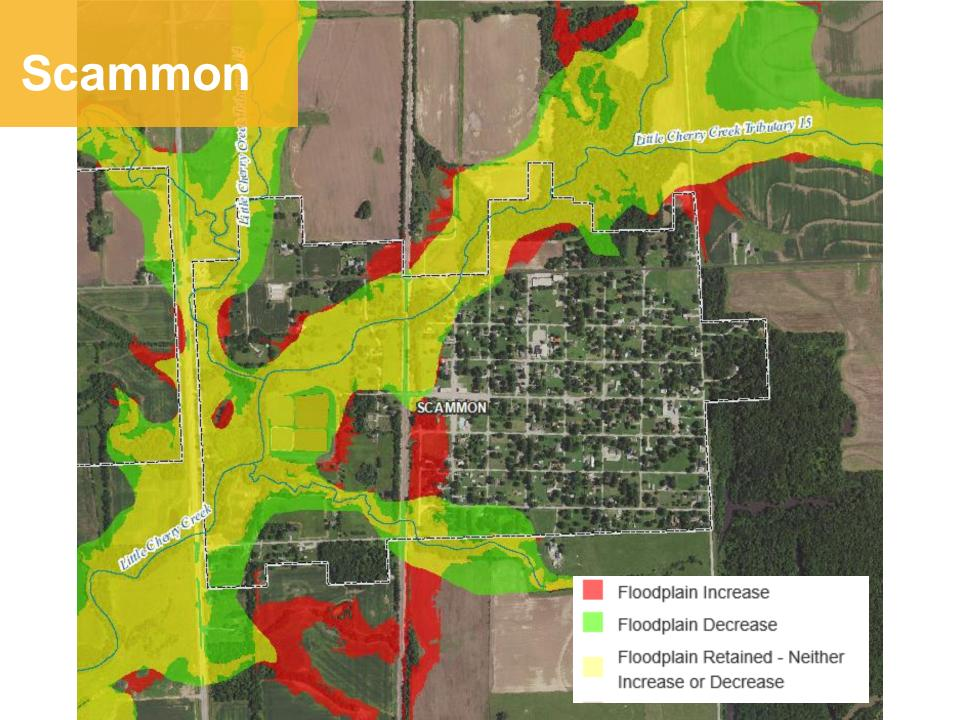
Proposed to be in (added to) the Floodplain

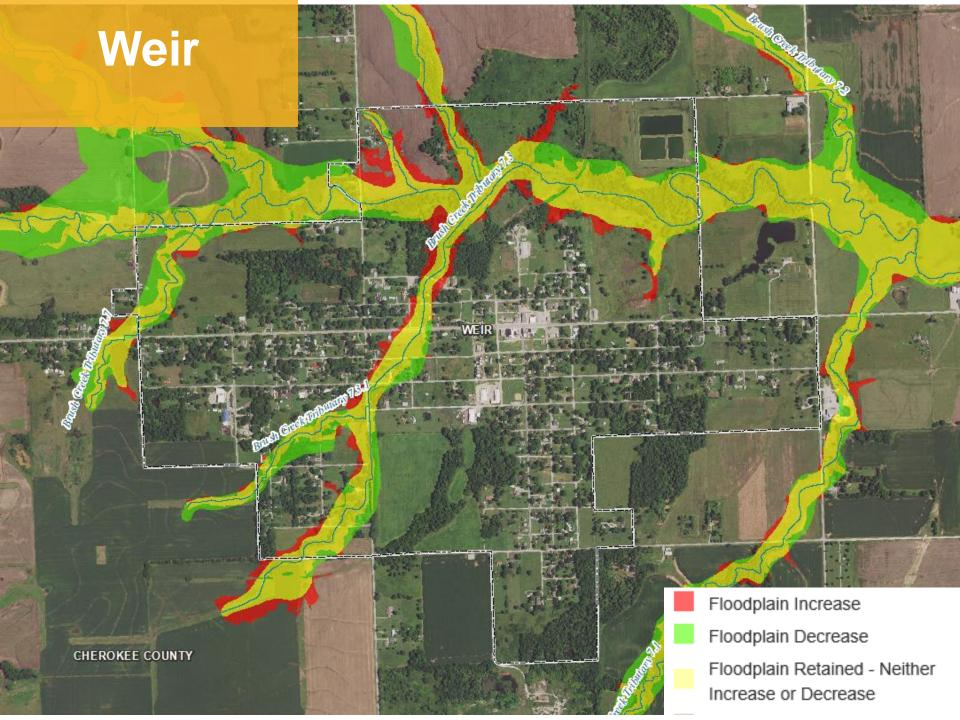


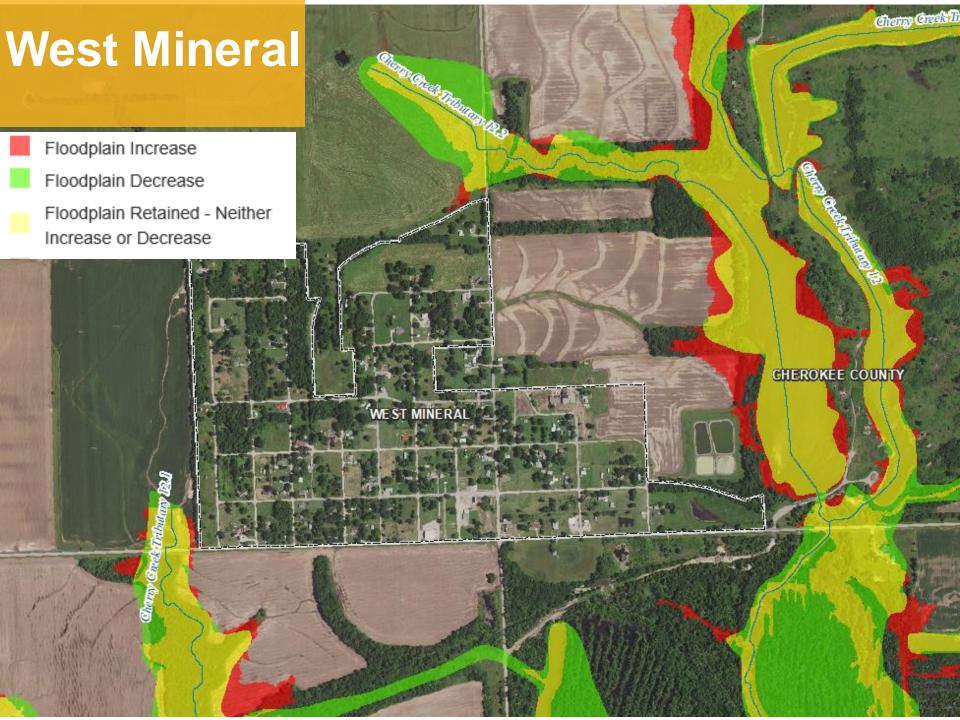












GIS Base Map Coordination

Leverage Studies

New Studies

DFIRM Production

Post-Processing

Map Adoption

Project Tasks

- 1. Discovery
- Base Map Preparation
- 3. Survey and Topography
- New Studies
- DFIRM and FIS Production
- 6. Post-Preliminary

Finishing this phase: data development

Your Maps Undergo Significant Review



- WSP USA
 - Engineering reviewed by separate WSP USA office
- Independent Technical Review (ITR)
 - Third party review of engineering
 - AECOM
- KDA Review
 - Visual review
 - Eye test
 - Identify impact of the map
- FEMA Review
 - Formal quality review process of regulatory products
- Your Review!
 - Community Review
 - Public Review

Community Map Review



Your Map Review



This is your opportunity to have an impact!

- We want to agree on what your map looks like before Preliminary Status
 - That's when we enter the regulatory map-making phase, and it's harder to change things
- A web map has been provided for review <u>https://gis2.kda.ks.gov/gis/cherokee/</u>
- This is where YOU look out for YOU: please provide your comments by April 6, 2023

Cherokee County Floodplain Mapping Draft Floodplain Mapping updated 2/28/2023. To request a Ba

Q Enter an address or place

UNINUTE PROPERTY OF THE PROPER	pping operator Description	e la company de la company					Walter Company	28/70 NRSA (2	1
▼ Legend	Î +		To the last			7.	Pitts	sburg	
Floodplain Data									
Draft Special Flood Hazard Area - 2/28/2023	A	100	McCı	ine .	YER I				を表する
Zone A				THE PARTY OF	NAME OF TAXABLE	Cherokee	Crawford		Оро [
Zone AE			Descript.	Y THE PARTY OF			Cherokee		
Zone AE with Floodway		MIT I		24	NY C	We	ir Z		
▼ Layers (Click to expand)			1	Wes	st Mineral Rose land	Scammon)	A M		Ø.
⊕ □ Comments				上级广队	人,从	+ 13			
☐ ☑ Floodplain Data									
⊕ Community Boundaries	Labe	ette				TAI			
⊕ ☐ Streams									É
⊕ □ Levee		THE RESERVE			() [] () () () () () () () () () (* CAN		P 1/2
⊕ □ Draft Base Flood Approxim (BFA) - 2/28/2023									1
⊕ □ Draft Whole Foot Base Flor Elevation (BFE) - 2/28/202						olumbus		Mark.	
⊕ ☐ Draft Lettered Cross-section 2/28/2023	ons -			Copyright /	1/14	10		-	
⊕ □ Draft Unlettered Cross-sec 2/28/2023		I CAN					137		NSAS
⊕ ☐ Draft Changes Since Last - 2/28/2023	FIRM		15						KA
⊕ Draft Special Flood Hazar Area - 2/28/2023	d							Galena	
⊕ □ Draft Advisory Floodplains				la V					1
⊕ □ BLE Data			hetopa	KUF		111		10.170	N
⊕ ☐ Current Effective Floodplain Data							Baxter :		
⊞ □ NG911		ALCO I		KANSAS		W	Springs	2 4	
▼ Editor	IA III	4	5	O KLAHO M	IA .	Picher			
Leave Comment		1 1 1				Quapaw	Quapaw Otsa		40

Your Map Review





Recent construction (e.g., a new building development that incorporated fill or changes to roadways, bridges, or culverts)



High Water Marks showing past flooding impacts



Floodplain boundaries that align with your experience of large-scale flooding



Model stream extents (where floodplains begin and end)



Political boundaries, especially if there is a recent annexation







IMPORTANT STEP: All community comments will be addressed/reviewed before doing a public review

Your Residents Also Have the Opportunity to Review the Draft Data



- Can review and comment online, using same Review Web Map
- Will run for at least 30 days
- We will also hold an Open House
 - Typically consists of computer stations where public can discuss draft floodplains with KDA, engineers, mapping experts, and insurance specialists
- We'll need your help notifying your residents and finding location
- Tentatively scheduled for July 2023







Open Discussion

Zoom attendants unmute your phones and let's talk about this.

Our questions:

- What location should we hold the Open House?
- Could you help promote an Open House?
- If so, how would you do that?
 Social media? Newsletters?
 Website posting? Direct mail?

What are your questions? We know you have some...

Next Steps



Timeline Review



- Your Review
 - Please get comments in by April 6, 2024
- Public Open House
 - Estimated: July 2023
- Preliminary Map Distribution
 - Estimated: January 2024
- Preliminary DFIRM Community
 Coordination Meeting
 - Estimated: February 2024
- Appeal Period
 - Estimated: May-August 2024
- Letter of Final Determination
 - Estimated: December 2024
- Effective Maps
 - Estimated: June 2025

Where we still have flexibility to change the data

Where you have to follow a more formal process (with higher effort) to request any changes to the data

Your Next Steps

Review your community's maps and comment on areas of concern AND/OR areas that look right.

There are a few ways to do this:







Lead the public outreach for your community

We can help you target who most needs to know; but will need your help to lead the outreach effort

Let us know if you need help or have any remaining questions!



Key Take-aways

Floodplain Mapping Projects take time

Your involvement in this process will result in better flood information for your community

Get it right before Preliminary!

DON'T HESITATE TO CALL, WE ARE HERE TO HELP

Where to go for...



Online Project Information



Project Website

- https://agriculture.ks.gov/divisionsprograms/dwr/floodplain/mapping/mappingprojects/lists/mapping-projects/lower-neosho
- Scoping Maps, Project Timeline, Meeting Presentations, Newsletters, Technical Reports, Web Review Map

Web Review Map

- https://gis2.kda.ks.gov/gis/cherokee/
- Draft Floodplain Review

Story Maps

- Project Info
- "Floodplain Current": Mapping Process 'Nuts and Bolts'

Base Flood Elevation Portal



Kansas Department of Agriculture	Kansas	Base	Flood	Elevation	Portal
Home	About	Help			
Portal Regist	ration				
First Name					
Last Name					
User name					
Title					
Phone					
Email Address					
Address					
City					
Zip					
State	Kansas	,			
		Re	egister		

For Zone A floodplains, you can request BFE Data. Keep in mind that the data is still subject to change.

Contact Information



KDA

Joanna Rohlf, GISP, CFM

Joanna.Rohlf@ks.gov

D: 785-296-7769

Floodplain Mapping Coordinator

William Pace, CFM

William.Pace@ks.gov

D: 785-296-5440

Floodplain Mapping Specialist

Patrick Bonine

Patrick.Bonine@ks.gov

D: 785-296-4622

Floodplain Mapping Specialist

Tara Lanzrath, CFM

Tara.Lanzrath@ks.gov

D: 785-296-2513

M: 785-276-9359

State NFIP Coordinator

Cheyenne Sun Eagle, CFM

Cheyenne.Suneagle@ks.gov

D: 785-296-0854

NFIP Specialist

Contact Information



WSP USA

Larry Sample, PE

Larry.Sample@wsp.com

O: 785-272-6830

M: 785-207-7899

Project Manager

Lisa Tuckwin, GISP, CFM

Lisa.Tuckwin@wsp.com

O: 785-272-6830

M: 785-806-8391

Lead GIS Analyst

FEMA

Dawn Livingston

Dawn.Livingston@fema.dhs.gov

O: 816-283-7055

M: 816-810-1609

Regional Project Officer







And now...

We are going to show you how to make comments and review your community's map

Any questions first?