In the Matter of the City of Hays' and the City of Russell's
Applications for Approval to Change the Place of Use, the Point of Diversion and the
Use Made of the Water Under an Existing Water Right,
regarding the following existing water rights:

FILE NOS.

21,729-D1; 21,729-D2; 21,730; 21,731; 21,732-D1; 21,732-D2; 21,733; 21,734; 21,841; 21,842; 22,325; 22,326; 22,327; 22,329; 22,330; 22,331; 22,332; 22,333; 22,334; 22,335; 22,338; 22,339; 22,340; 22,341; 22,342; 22,343; 22,345; 22,346; 27,760; 29,816; 30,083; and 30,084.

MASTER ORDER CONTINGENTLY APPROVING CHANGE APPLICATIONS REGARDING R9 WATER RIGHTS

The Chief Engineer of the Division of Water Resources, Kansas Department of Agriculture, after giving careful consideration to the Change Applications submitted by the Cities in the above matter, makes the following factual findings, legal conclusions, and order, which are contingent on the approval of the Cities' Water Transfer Application and on other conditions, as explained herein.

CONTENTS

DEFINITIONS		3			
GENERAL APPLICA	ABLE LAW	6			
MIXED FINDINGS (OF FACT AND CONCLUSIONS OF LAW	8			
I. Background.	Background				
A. Genera	al Background	8			
B. The Ch	hange Applications	8			
C. Review	w of the Change Applications	10			
a.	Draft Proposed Master Order	10			
b.	Public Meeting and Comments	11			
II. Change in Be	Change in Beneficial Use				
III. Quantities for	Quantities for Municipal Use (consumptive use determination)				
A. Applic	cable Law	14			
B. Review	w and Discussion of Consumptive Use Determination	15			

	C.	. Conclusions on Consumptive Use					
IV.	Limi	Limitations on Quantities for Municipal Use					
	A.	TYF	RA Lin	nitation	18		
		is of TYRA Limitation	18				
		b.	Mod	leling Supporting the TYRA Limitation	20		
			i.	The GMD5 Model	20		
			ii.	The Modeled Scenarios	22		
		c.	c. Review and Discussion of the TYRA Limitation				
			i.	Have groundwater levels declined or are they expected to decline at excessive rate?			
			ii.	Is the groundwater modeling completed by the Cities sufficient for evaluating the proposed changes?	28		
		d.	Con	clusions on the TYRA Limitation	32		
	B.	Reas	sonable	e-Need Limitations	35		
V.	Trea	tment Losses					
VI.	Chai	nange in Places of Use38					
VII.	Rate	s of D	iversio	on	38		
	A.	Rate	es of D	iversion for Consolidated Municipal Wells	38		
	B.	Reductions of Rates of Diversion for R9 Water Rights					
	C.			s on Rates of Diversion for R9 Water Rights When Sharing a Common and Municipal Well			
VIII	. Chai	nge in	Points	of Diversion	40		
	A.	Mur	nicipal	Wells	40		
	B.	-					
	C.	C. Summary of Findings Regarding Points of Diversion					
IX.	Loca	ıl Sour	ce of S	Supply	42		
X.	Mon	itoring	g and R	Reporting Requirements	43		
ORDEI	R				43		
XI.	Bene	eficial	Use		44		
XII.	Qua	ntities	for Mu	unicipal Use (consumptive use determination)	44		
XIII	. Limi	tation	s on Q	uantities for Municipal Use	44		
	A.	TYF	RA Lin	nitation	44		
	B. Reasonable-Need Limitations				45		
		a.	Imp	osition of Reasonable-Need Limitations	45		
		b.	Met	hod to Establish Reasonable-Need Limitations	46		

XIV. Summary of Quantities for Municipal Use, and Limitations Thereon	47
XV. Treatment Losses	47
XVI. Places of Use	47
XVII.Rates of Diversion	47
XVIII. Points of Diversion	48
XIX. Local Source of Supply	49
XX. Monitoring and Reporting Requirements	49
XXI. Effective Date and Expiration Date	50
XXII.Petition for Administrative Review	51
CERTIFICATE OF SERVICE	53
Appendix A: Legal Description of the R9 Ranch	54
Appendix B: Table 1	56
Appendix C: K.A.R. 5-5-9 (1994 version)	61
Appendix D: Calculation of Hays' Reasonable-Need Limitation	63
Appendix E: Calculation of Russell's Reasonable-Need Limitation	65
Appendix F: Authorized Places of Use for the R9 Water Rights, as Contingently Changed by this Master Order from Irrigation to Municipal Use	68
Appendix G: Table 2	69
Appendix H: Table 3	70
Appendix I: R9 Ranch Water Use Report	
Exhibits 1–32: Change Approvals	
Exhibit 33: The boundaries of the R9 Ranch, the approximate locations of the proposed municipal wells, and the areas excluded from any new municipal well (shown in gray)	

Exhibit 34: Water Level & Water Quality Monitoring Plan for the R9 Ranch, February 2019

DEFINITIONS

The following terms, as used in this Master Order and in the Change Approvals, are defined as follows:

- 1. **"BGW"** means Balleau Groundwater, Inc., modeling consultants hired by GMD5 to study issues concerning the Project and the Change Applications.
- 2. **"BMcD"** means Burns & McDonnell, engineering and modeling consultants hired by the Cities to assist with issues concerning the Project and the Change Applications.

- 3. "Cities" mean, collectively, the City of Hays, Kansas, the City of Russell, Kansas, and the respective successors and assigns of any of such Cities' ownership interests in the R9 Water Rights. "City" means either the City of Hays, Kansas, or the City of Russell, Kansas, as the case may be, along with such City's successors and assigns of any of such City's ownership interest in the R9 Water Rights.
- 4. **"Change Applications"** means the applications that the Cities originally submitted to the Chief Engineer on June 26, 2015, as later amended by various amendments, which applications request contingent approval to change the use made of the water, the places of use, and the points of diversion under the R9 Water Rights.
- 5. **"Change Approvals"** means the individual contingent approvals of the Change Applications, which approvals concern the various individual R9 Water Rights, are signed and issued by the Chief Engineer, and are attached to this Master Order as **Exhibits 1–32** and incorporated herein.
- 6. **"DWR"** means the Division of Water Resources of the Kansas Department of Agriculture.
- 7. **"DWR Review"** means the document dated March 26, 2019 and entitled DWR Staff Review of R9 Ranch Pumping and Water Levels, which is posted on DWR's website for this matter and archived with DWR's files for this matter.
 - 8. "GMD5" means the Big Bend Groundwater Management District No. 5.
 - 9. **"Hays"** means the City of Hays, Kansas.
- 10. **"KAPA"** means the Kansas Administrative Procedure Act, K.S.A. 77-501, *et seq.*
- 11. **"KBE"** means Keller-Bliesner Engineering, LLC, the water consulting firm headed by Dr. Andrew Keller of Logan, Utah, and whom Water PACK hired to study issues concerning the Project and the Change Applications.
 - 12. **"KJRA"** means the Kansas Judicial Review Act, K.S.A. 77-601, et seq.
- 13. **"Limitation"** means a term or condition imposed by the Chief Engineer on a water right pursuant to K.S.A. 82a-707(e), K.S.A. 82a-708b, K.A.R. 5-5-8, and/or K.A.R. 5-5-9 (1994 version), that, depending on the particular circumstances, limits the authorized rate(s) of diversion and/or the authorized annual quantity(ies) of water when a junior water right(s) is combined with a senior water right(s), to a rate of diversion or annual quantity of water that is less than the sum of the combined water rights' individual authorized rates of diversion or annual quantities of water. Depending on the particular circumstances, Limitations might be added, removed, or modified in an approval of an application to change the characteristics of a water right. Limitations are binding conditions unless and until they are removed or modified in a

subsequent final order issued by the Chief Engineer. Specific Limitations are further defined herein (see the Reasonable-Needs Limitations and the TYRA Limitation).

- 14. "Master Order" means this document signed and issued by the Chief Engineer, including its **Appendices A–I**, and **Exhibits 1–34**, all of which are incorporated into this Master Order.
- 15. **"Project"** means the diversion and transportation infrastructure planned by the Cities, including any future infrastructure expansions, to divert water from the R9 Water Rights and to transport it for municipal use in such places that are described on **Appendix F**, in addition to such other places that may be approved by DWR in the future. The Project's transportation infrastructure, to the extent that it delivers water for municipal use in the aforementioned specific places, and to other places and users upon approval of any future change applications, is a "common distribution system" as that term is used in K.A.R. 5-1-1(vv).
- 16. **"Public Meeting"** means the informational public meeting that the Chief Engineer held in Greensburg, Kiowa County, Kansas, on June 21, 2018, to explain the issues being considered regarding the Change Applications and to receive comments from the public.
- 17. **"R9 Ranch"** means that ranch historically known as such and comprised of various parcels of land located in Edwards County, Kansas, as visually depicted on the map attached as **Exhibit 33** and as more specifically described in the legal description attached as **Appendix A**.
- 18. **"R9 Water Rights"** means the existing, certified water appropriation rights with points of diversion on the R9 Ranch and assigned file numbers 21,729-D1; 21,729-D2; 21,730; 21,731; 21,732-D1; 21,732-D2; 21,733; 21,734; 21,841; 21,842; 22,325; 22,326; 22,327; 22,329; 22,330; 22,331; 22,332; 22,333; 22,334; 22,335; 22,338; 22,339; 22,340; 22,341; 22,342; 22,343; 22,345; 22,346; 27,760; 29,816; 30,083; and 30,084.
- 19. **"Reasonable-Need Limitations"** means those certain Limitations explained herein in Subsection IV.B. and ordered herein in Subsection XIII.B.
- 20. **"Region Five"** means Phillips, Rooks, Ellis, Rush, Pawnee, Edwards, Kiowa, and Comanche Counties in Kansas.
- 21. "Region Six" means Smith, Jewell, Osborne, Mitchell, Russell, Lincoln, Ellsworth, Barton, Rice, Stafford, Reno, Pratt, Kingman, Barber, and Harper Counties in Kansas.
 - 22. "Russell" means the City of Russell, Kansas.
 - 23. "Secretary" means the Secretary of the Kansas Department of Agriculture.

- 24. **"TYRA Limitation"** means the Ten-Year Rolling Aggregate Limitation, that certain Limitation explained herein in Subsection IV.A. and ordered herein in Subsection XIII.A.
- 25. **"Transfer Application"** means the Cities' application, as amended, to transfer water for the Project, which application originally was filed on January 6, 2016.
- 26. **"Transfer Order"** means an order issued by the water transfer hearing panel pursuant to the Kansas Water Transfer Act, K.S.A. 82a-1501, *et seq*.
- 27. **"Treatment Losses"** means the quantity of the waste stream from the treatment of the water from the R9 Water Rights (whether treatment takes place on the R9 Ranch or before or after delivery to any water user) in order to meet regulatory standards and aesthetic concerns.
 - 28. "USGS" means the United States Geological Survey.
- 29. **"Water PACK"** means the Water Protection Association of Central Kansas.

GENERAL APPLICABLE LAW

- 30. The Chief Engineer is charged with the responsibility "to control, conserve, regulate, allot and aid in the distribution of the water resources of the state for the benefits and beneficial uses of all of its inhabitants in accordance with the rights of priority of appropriation." K.S.A. 82a-706.
- 31. The Chief Engineer is permitted to adopt, amend, and enforce reasonable rules, regulations, and standards to achieve the purposes of the Kansas Water Appropriation Act. K.S.A. 82a-706a.
- 32. In approving a new application or change application, the Chief Engineer may approve an application for a smaller amount of water than requested and may approve an application "upon such terms, conditions, and limitations as he or she may deem necessary for the protection of the public interest." K.S.A. 82a-712; see also K.S.A. 82a-708b.
- 33. The Kansas Water Appropriation Act permits owners of water appropriation rights to apply for permission to change the place of use, the point of diversion, or the use made of the water without losing priority of right. K.S.A. 82a-708b(a).
- 34. In order to change these characteristics, an applicant must demonstrate that the change is reasonable, that it will not impair existing rights, and that water will be diverted from the same local source of supply. *Id*.

- 35. Applicable DWR regulations govern the quantities addressed in this Master Order, including prohibiting an increase in consumptive use as a result of the change in use, *see*, *e.g.*, K.A.R. 5-5-9(a) (1994 version); prohibiting the authorized quantity for the new use from exceeding the maximum annual quantity for the original use that was authorized by the particular water right, K.A.R. 5-5-9(a)(4) (1994 version); and imposing a reduction or placing a Limitation on the quantity reasonably needed for the new use, K.A.R. 5-5-9(a)(6) (1994 version).
- 36. Approval of a change application is not permitted if a proposed change will cause the extent of consumptive use to increase substantially. K.A.R. 5-5-3.
- 37. Approval of a change from irrigation to another type of beneficial use is not permitted if the change will cause the net consumptive use from the local source of water supply to be greater than the net consumptive use from the local source of water supply by the original irrigation use. K.A.R. 5-5-9(a) (1994 version).
- 38. Appropriation rights in excess of the reasonable needs of the appropriator are not allowed. K.S.A. 82a-707(e).
- 39. For perfected (certified) water rights being changed to a new use, no statute or regulation specifically defines the time period that the Chief Engineer must consider when determining the appropriator's reasonable needs.
- 40. Approvals of applications to change a point of diversion generally require that new wells be "completed substantially as shown on aerial photograph, topographic map, or plat" as defined at K.A.R. 5-1-1(q).
- 41. A well with a source of supply in an alluvium that is in a basin that is fully appropriated or is in an area closed to new appropriations may not be moved more than 10 percent closer to the centerline of the stream. K.A.R. 5-5-13.
- 42. Regulations recommended by GMD5, adopted by the Chief Engineer, and applicable within GMD5 and to the Cities' R9 Water Rights include several well-location requirements:
 - a. Municipal wells may not be moved more than 2,640 feet from the currently authorized points of diversion. *See* K.A.R. 5-25-2a(a).
 - b. All municipal wells must be completed in the aquifer or aquifers in which the currently authorized wells were authorized to be completed. *See* K.A.R. 5-25-2a(d).
 - c. All municipal wells must be more than 1,320 feet from wells that carry an earlier priority except those wells owned by the Cities. *See* K.A.R. 5-25-2(a).

d. All municipal wells must be more than 660 feet from all existing domestic wells, except those domestic wells owned by the Cities. *See id*.

MIXED FINDINGS OF FACT AND CONCLUSIONS OF LAW

43. After careful review and consideration of the documents and information referenced herein, the Chief Engineer finds that the Change Applications should be contingently approved for the reasons and on the terms and conditions set out in this Master Order, which includes the various Change Approvals attached as Exhibits 1–32 that are incorporated herein.

I. Background

A. General Background

- 44. The Cities have determined that they need access to an additional source of water to meet their future, long-term needs, due to existing water shortages, projected population increases, and other regional water needs. To help meet these increased water needs, the Cities purchased the R9 Ranch and the R9 Water Rights and conceived of the Project. The R9 Ranch is within the boundaries of GMD5.
- 45. Before the Project can be lawfully realized, changes to the use made of the water, the places of use, and the points of diversion for the R9 Water Rights must be contingently approved by the Chief Engineer. *See* K.A.R. 5-50-2(x)(2)(A)–(C); K.A.R. 5-50-7(b)(1)–(3). Then, the actual intended transfer of the water from the R9 Ranch to the Cities and otherwise in accordance with the Project must be approved by the water transfer hearing panel in accordance with the Water Transfer Act, K.S.A. 82a-1501, *et seq*.
- 46. The approvals made by the Chief Engineer in this Master Order are contingent and conditioned upon certain factors as provided herein, including the Cities later receiving a Transfer Order as provided herein.

B. The Change Applications

- 47. On June 26, 2015, the Cities submitted the original Change Applications, which applications, as amended, seek contingent approval of changes of the use made of water, the places of use, and the points of diversion under the R9 Water Rights.
- 48. The Change Applications were filed in anticipation of the Cities' desired transfer, in accordance with the Project and pursuant to the Water Transfer Act, of more than 2,000 acre-feet of water per year from the R9 Ranch to Schoenchen, Kansas, and then on to Hays and to Russell.

- 49. On January 6, 2016, the Cities filed the Transfer Application, which application necessarily was incomplete when filed because the Change Applications had not yet been contingently approved by the Chief Engineer as required by K.A.R. 5-50-2(x)(2)(A)–(C) and K.A.R. 5-50-7(b)(1)–(3).
- 50. The original Change Applications sought the Chief Engineer's contingent approval to convert 7,625.7 acre-feet of water per calendar year from irrigation to municipal use. The Change Applications were specifically conditioned upon (1) the entry of this Master Order as a final, non-appealable order; and (2) a final, non-appealable order approving the Transfer Application for a quantity of at least 7,625.7 acre-feet of water per calendar year.
- 51. After extensive discussion between the Cities and the Chief Engineer, the Cities agreed with nearly all of the terms set out in this Master Order and amended the Change Applications accordingly, including amendments reducing the total quantity from 7,625.7 acre-feet of water per calendar year to 6,756.8 acre-feet of water per calendar year for municipal use, as long as this Master Order and its incorporated Change Approvals are issued and become final orders on the exact terms as originally issued on March 27, 2019, or on amended terms that are acceptable to the Cities.
- 52. The Change Applications seek to make the following changes to the R9 Water Rights:
 - a. Change the use made of water under each of the R9 Water Rights from irrigation to municipal use.
 - b. Change the places of use for the R9 Water Rights, from only the R9 Ranch to:
 - i. the R9 Ranch;
 - ii. the City of Hays, Kansas, and its immediate vicinity as well as related areas in the Northeast Quarter (NE/4) of Section 19 and the Northwest Quarter (NW/4) of Section 36, Township 13 South, Range 18 West, Ellis County, Kansas; and
 - iii. the City of Russell, Kansas, and its immediate vicinity.
 - c. Change the points of diversion for each of the R9 Water Rights as authorized in their respective certificates of appropriation and approved changes, if any, that predate this Master Order, and as set out in Table 1 attached as **Appendix B**. The approximate locations of the proposed municipal wells are shown on the map attached as **Exhibit 33** and are more specifically described in each of the Change Applications and the maps attached thereto.

- 53. The Change Applications originally were filed before K.A.R. 5-5-9 was amended by changes effective September 22, 2017. Accordingly, the Cities based the Change Applications on the 1994, pre-amended version of K.A.R. 5-5-9.
- 54. Given the timing of when the Change Applications originally were filed, the Chief Engineer finds that K.A.R. 5-5-9, as it existed in 1994 on the date when the Change Applications originally were filed, should be and is applied to the changes in use requested by the Cities. *See* **Appendix C**.

C. Review of the Change Applications

55. The Chief Engineer and DWR staff have carefully reviewed the original Change Applications and all of their amendments and attachments, the BMcD modeling report and the related modeling files discussed below, the documents in DWR's files for each of the R9 Water Rights, the public comments received at or related to the Public Meeting, and such other documents and sources of information normally consulted when considering similar change applications, all in light of the applicable statutory and regulatory requirements of K.S.A 82a-708b and K.A.R. 5-5-1 through K.A.R. 5-5-16.

a. Draft Proposed Master Order

- 56. In the course of such review, the Chief Engineer and DWR met with the Cities, their attorneys and engineers, and otherwise gave careful consideration to the merits of the Cities' requested changes. These discussions resulted in a draft, proposed Master Order and related draft Change Approvals, to better narrow the issues for the public's information and the Chief Engineer's consideration.
 - 57. Such draft, proposed documents included the following key features:
 - The proposed amount of water to be converted to municipal use, based on not increasing consumptive use, totaled 6,756.8 acre-feet.
 - The Cities' plans to consolidate the 56 existing irrigation wells on the R9 Ranch to 14 municipal wells.
 - Water withdrawals under the R9 Water Rights would be limited by a TYRA Limitation of 48,000 acre-feet of water (an average of 4,800 acre-feet per year), based on the reasonable long-term yield of the R9 Ranch as determined from a series of model runs using the GMD5 Model. The long-term yield analysis was requested by the Chief Engineer and completed by BMcD for the Cities.
 - Such TYRA Limitation could be relaxed in the future, based on improved science, and potentially could be removed entirely if the basin is opened to

- new appropriations or the restrictions of the Arkansas River IGUCA are relaxed.
- The initial Reasonable-Need Limitations for the Cities, i.e., the respective Limitations imposed on each City's municipal use of water under the R9 Water Rights, when combined with that City's use of water from all other municipal water rights, would be 5,670.23 acre-feet per year for Hays and 1,841.3 acre-feet per year for Russell, with the ability to increase the Reasonable-Need Limitations in the future based on documented, reasonable increased municipal need of a City.
- Various reductions and Limitations regarding the rates of diversion for many wells.
- Prescribed reporting requirements, including a monitoring plan.
- 58. DWR provided the Change Applications, the BMcD modeling report and the related modeling files, and proposed drafts of this Master Order and the Change Approvals to GMD5 for its review under K.A.R. 5-25-1 through K.A.R. 5-25-21. These documents were also made available to the public via DWR's website.

b. Public Meeting and Comments

- 59. Further, the Chief Engineer held the informational Public Meeting in Kiowa County on June 21, 2018, to explain the issues being considered regarding the Change Applications and to receive comments from the public. In addition, to allow for a fuller record, the Chief Engineer provided an extended public comment process and timeline and accepted public comments through September 2018, which included the opportunity for consultants to review and comment on one another's work. At the Public Meeting, oral public comments were received from the following: Richard Wenstrom, Kent Wetzel, Pat Wetzel, John Janssen, Pat Janssen, George Hetzel, and Kim Gamble.
- 60. Recommendations were received from GMD5 on August 29, 2018 and supplemented on September 14, 2018. In addition, GMD5 provided a PowerPoint presentation that summarized BGW's review of the Cities' groundwater modeling as well as BGW's August 30, 2018, in-line comments in response to the work of Water PACK's consultant, KBE.
- 61. Water PACK and its consultant, KBE, provided comments and analyses at the Public Meeting, and subsequently in writing. At the Public Meeting, Dr. Keller of KBE provided a pre-recorded audio presentation and an accompanying PowerPoint presentation entitled *Water Level Trends & Consumptive Use on the R9 Ranch*. Subsequently, Water PACK provided KBE's technical report, entitled *R9 Ranch*

Consumptive Use Analysis, as corrected on November 12, 2017. In addition, Water PACK provided letters of comment dated July 10, 2018; July 25, 2018; and September 11, 2018. For the most part, these letters supported concerns articulated by Water PACK's consultant, KBE, which concerns are summarized below. KBE also provided its review of BMcD's modeling report dated August 21, 2018.

- 62. The Cities provided responses to comments and analyses by Water PACK and GMD5 and their respective consultants, on August 6, 2018, September 14, 2018, and September 18, 2018, as well as a revised Modeling Report dated September 25, 2018, and an e-mail exchange with the manager of GMD5 regarding their modeling.
- 63. In addition, written public comments were received from Jane Wenstrom, Jared Stegman, Barry Mayhew, William Burr, Lee Borck of Innovative Livestock Services, Inc., Quentin Hirsh, Leroy Wetzel, and Richard Wenstrom. Several of the public comments opposed allowing the Cities to take more water out of the basin than can be diverted without causing any present or future water level declines, or questioned whether DWR had done enough to ensure that the Cities' requested changes are reasonable. Other comments included the following questions, concerns, or requests:
 - whether the Cities would be allowed to pump the wells in the southeast part
 of the R9 Ranch at their full authorized quantity year after year and whether
 this is what was modeled (DWR confirmed that the modeling assumed these
 wells would be pumped at approximately 90% of their annual authorized
 quantity, as explained herein);
 - whether water quality monitoring would be required (a feature that has been required and ordered herein as a result of this public comment and recommendation of GMD5);
 - what level of depletion (to the local aquifer) the Chief Engineer would find acceptable;
 - how model uncertainties would be addressed;
 - whether the Cities' model was the appropriate tool for a decision of this scale;
 - whether the lack of recharge from the Arkansas River was properly considered;
 - concern that a transfer of 6,756.8 acre-feet causes, or might cause, declines that some people may consider excessive and that could lead to impairment complaints both for and against the Cities;
 - request that the TYRA Limitation be allowed to be decreased based on observed water levels declining at a rate greater than anticipated; and

- challenged DWR's determination of consumptive use available for converting the R9 Water Rights from irrigation to municipal use based on K.A.R. 5-5-9(c) (1994 version) (note: DWR's use of alternative crops is based on K.A.R. 5-5-9(b) (1994 version)).
- 64. As a result of the received public comments, the Chief Engineer identifies and addresses further herein the following significant issues raised by the public, in addition to such other issues relevant to the Cities' Change Applications: whether the consumptive use determined by DWR is appropriate, whether groundwater levels have declined or are expected to decline at an excessive rate, whether the groundwater modeling completed by the Cities is sufficient for evaluating the Change Applications, and whether the Limitations proposed to be placed on such requested changes, including the TYRA Limitation, are reasonable.
- 65. To assist in his review of the public comment received, the Chief Engineer directed DWR staff to assess select data provided via the process and to analyze local data and model outputs. Documentation of this work is summarized in the DWR Review. More specifically, the document: (1) summarizes the spatial distribution of the water data level evaluated by KBE in its letter of August 21, 2018, (2) provides an independent review of the available water level measurements and water level trends on the R9 Ranch and within the adjacent area, (3) provides an independent assessment of modeled water levels on the R9 Ranch and within the adjacent area, both in the historical simulation and two future simulations, and (4) compares modeled and measured water level data for the R9 Ranch as a whole, for three portions of the R9 Ranch (southwest, northeast, and southeast), and for two adjacent areas with nearby water rights to the south and northeast of the R9 Ranch.
- 66. The Chief Engineer carefully considered the public input received that was germane to the Chief Engineer's decisions regarding the Change Applications, specifically the decisions required by K.S.A. 82a-708b, i.e., whether the applicant has demonstrated that any proposed change is reasonable, will not impair existing rights, and relates to the same local source of supply as that to which the water right relates.
- 67. Public comments were also received that are related to issues to be considered in the subsequent water transfer proceeding. These comments were reviewed and considered to the extent appropriate for consideration of the Change Applications, but not beyond this.
- 68. GMD5's recommendations of August 29, 2018, included: (1) that the TYRA Limitation should be a lower figure of 40,000 acre-feet, (2) that certain modeling issues should be corrected, (3) that any issued master order approving the Change Applications should allow for a future change to the TYRA Limitation, either greater or lesser than the amount initially imposed, and that a hearing on such should be required

before any change is made, (4) that the "master order should be revised to include the current management program adopted by the District and approved by the Chief Engineer," and (5) that the Cities' monitoring plan for the R9 Ranch should be modified to include water quality monitoring. In its supplemental recommendation of September 14, 2018, GMD5 recommended that the Chief Engineer use K.A.R. 5-5-9(c) (1994 version) to determine the new consumptive use for the Change Applications based on site-specific data.

69. GMD5's recommendations are discussed in the relevant subsections of these MIXED FINDINGS OF FACT AND CONCLUSIONS OF LAW and implemented in the ORDER section as appropriate, except the following recommendations are addressed here: (a) the Cities fixed the model errors cited by GMD5's consultant as noted in the Cities' revised model report dated September 24, 2018 and (b) the Cities have provided a revised monitoring plan with a water quality component, attached as **Exhibit 34**.

II. Change in Beneficial Use

70. After careful review of the documents and information referenced herein, the Chief Engineer finds that conversion of the R9 Water Rights from irrigation to municipal use under the terms and conditions set out in this Master Order is reasonable, will not impair existing rights, and relates to the same local source of supply as that to which the R9 Water Rights relate. *See* K.S.A. 82a-708b(a). Accordingly, the conversion of the R9 Water Rights from irrigation to municipal use should be contingently approved on the terms and conditions set out in this Master Order.

III. Quantities for Municipal Use (consumptive use determination)

A. Applicable Law

- 71. Because approving a change in the authorized beneficial use of a water right may, under K.A.R. 5-5-9 (1994 version) and its concept of consumptive use, effectively result in a reduction in the authorized quantity for the water right for its new use, the Chief Engineer must apply that regulation here in the course of contingently approving the changes in use requested by the Cities.
- 72. Changing the use made of water from irrigation use to municipal use may be approved if the change does not cause the net consumptive use from the local source of water supply for the new use to exceed the net consumptive use from the same local source of water supply by the original irrigation use. K.A.R. 5-5-9(a) (1994 version).
- 73. The maximum annual quantity of water allowed to be changed from irrigation to municipal use is the net irrigation requirement ("NIR") for the 50% chance rainfall for the county of origin, multiplied by the maximum acreage legally irrigated

under the authority of the water right in any one calendar year during the perfection period. K.A.R. 5-5-9(a)(1) (1994 version).

- 74. The applicant, however, may attempt to demonstrate to the Chief Engineer a more accurate estimate of the historic net consumptive use than the net consumptive use calculated under the methodology set forth in K.A.R. 5-5-9(a)(1). K.A.R. 5-5-9(b) (1994 version).
- 75. The NIR for the 50% chance rainfall for Edwards County, Kansas, is 13.0 inches for corn and 20.9 inches for alfalfa.

B. Review and Discussion of Consumptive Use Determination

- 76. A review of the information in DWR files, as supplemented by information provided by the Cities, shows that the R9 Ranch was principally an alfalfa operation during the perfection periods for the R9 Water Rights.
- 77. Accordingly, pursuant to K.A.R. 5-5-9(b) (1994 version) attached as **Appendix C**, and as set out in Table 1 attached as **Appendix B**, the NIR for alfalfa was used for the R9 Ranch irrigation circles that were planted to alfalfa during the perfection periods for each of the R9 Water Rights and, pursuant to K.A.R. 5-5-9(a) (1994 version), the NIR for corn was used for the remaining acreage of the R9 Ranch. Pursuant to K.A.R. 5-5-9(a)(4) (1994 version), however, no resulting quantity for a particular R9 Water Right was allowed to exceed the maximum certified annual quantity.
- 78. Using this procedure under K.A.R. 5-5-9 (1994 version), the approval of the Change Applications would permit the diversion of a total of up to 6,756.8 acre-feet of water per calendar year from all of the R9 Water Rights combined.
- 79. With respect to KBE's consumptive use analysis, Dr. Keller's presentation at the Public Meeting provided an overview of KBE's technical report, entitled *R9 Ranch Consumptive Use Analysis*. KBE's work cites K.A.R. 5-5-9(c) (1994 version) that allows for site-specific consumptive use determinations where the default determinative methods listed in the regulation appear to be unrealistic and could result in the impairment of other water rights. Water PACK commissioned KBE to complete a site-specific analysis. The KBE report details its methods and estimates of average consumptive use by alfalfa and corn for the period 1980–2009 using American Society of Civil Engineers' methods applied to climate conditions for the period and adjusted for the stress factor found from a METRIC ("Mapping EvapoTranspiration at high Resolution with Internalized Calibration") analysis of 1984 and 1985. In the end, KBE estimates a site-specific average consumptive use by corn to be 13.6 inches and by alfalfa to be 20.6 inches. These values are close to the values used by DWR.

- To determine the appropriate amount of water to be transferred, KBE 80. states the following on page 3 of its report, regarding their study methodology: "Because the effective rainfall is greater under post-transfer dryland/natural grassland conditions than under pre-transfer irrigated conditions (i.e. more rainfall is consumed by dryland/natural grasslands than irrigated land), the effective rainfall used in the net consumptive irrigation use calculation for transferable water should be equivalent to the consumptive use under dryland conditions." As applied, on the bottom of page 5, the report states: "In other words, we estimate the annual average effective precipitation under water transfer conditions on the R9 Ranch will be 21.1 inches, as opposed to the 15.4 inches for irrigated alfalfa and 12.2 inches for irrigated corn (Table 1)." On page 7, the report concludes: "These yield transferable quantities of 12.0 inches (1.00 ac-ft/ac) for alfalfa circles and 4.7 inches (0.40 ac-ft/ac) for corn circles. Accordingly, and based on the Chief Engineer's Office preliminary findings of 2,901 acres of irrigated alfalfa and 2,246.7 acres of irrigated corn water rights, the total transferable water from the R9 Ranch would be 3,790 ac-ft per year."
- 81. GMD5 initially found that DWR's application of K.A.R. 5-5-9 (1994 version) was done correctly. After reconsidering the matter, however, GMD5 recommended, without providing specific justification or method, that the Chief Engineer rely on site-specific data per K.A.R. 5-5-9(c) (1994 version) to determine how much water should be allowed to be converted from irrigation use to municipal use.
- 82. In BGW's PowerPoint presentation entitled *Technical Assessment of City of Hays Water Transfer/R9 Ranch Development Scenarios and Commentary on WaterPACK Analysis*, BGW commented on KBE's consumptive use analysis which proposed reducing the transferable amount of water by post-transfer consumption on the R9 Ranch, stating that BGW had not reviewed the details but, as a general approach, such consideration of post-transfer water consumption maintains a hydrologic balance compared to baseline agricultural use.
- 83. The Cities provided a response to KBE's consumptive use analysis on August 8, 2018, with attached comments by BMcD, as well as in the Cities' letter of September 18, 2018. In the Cities' August 8 letter, they state that the use of the alternate consumptive use calculation under K.A.R 5-5-9(c) (1994 version) requires that the default method in the regulation produce a quantity of water available to change to a different type of beneficial use that both: (1) appears to be unrealistic and (2) possibly results in impairment of other water rights. Because there has been no showing of potential impairment, the Cities contend that the regulation should not be applied. Second, the Cities point out that calculating the amount of water available to change to a different type of beneficial use and then deducting the future use of the R9 Ranch as grassland is "not only unfair to the Cities on its face, it is also speculative, inadequately

explained and documented, contradicts the longstanding approach required by Kansas law and adopted by DWR for every other water user, and violates the plain text of K.A.R. 5-5-9." The Cities further argue that the DWR regulations in place when the original Change Applications were submitted (and which regulations are found to apply in this Master Order) also required that the "consumptive use must be based on the original irrigation use made of water during the year of record, evaluated (as DWR always has) on a water-right-by-water-right basis." The Cities argue in their August 8 letter that consumptive use under both K.A.R. 5-5-9(a) and (c) (1994 version) looks to the actual net consumptive use during the perfection period, whereas KBE's analysis with its reduction is "based on an estimation of the dramatically greater consumptive use he [Keller] argues will exist under the post-transfer dryland/natural grassland conditions, which is unfair to the Cities."

- 84. BMcD notes that "after calculating evapotranspiration rates, KBE switches to an elementary daily soil balance model based on numerous assumptions to propose that an additional quantity should be subtracted from historical consumptive use of applied irrigation. KBE proposes consideration of a future increase in the effective precipitation under restored grassland conditions. In addition, KBE incorrectly compares changes to effective precipitation and subsequent aquifer recharge by equating a theoretical daily soil-water balance budget for switchgrass to the calculated annual 50-percent probable effective precipitation under corn and alfalfa."
- 85. In the Cities' September 18 letter, they add that "Keller and the GMD ignore the fact that K.S.A. 82a-708b allows changes without losing priority of right. There is no evidence that the proposed changes would impair water rights that are senior to the water rights on the R9 Ranch—nor do Keller or the GMD even suggest that approving the Change Applications could potentially cause impairment. Moreover, direct impairment is very unlikely because the changes will result in fewer well locations, adequate well spacing, and reduced pumping rates."

C. Conclusions on Consumptive Use

- 86. The Chief Engineer finds that the consumptive use determined by DWR was done in conformity with applicable DWR regulations. DWR properly applied K.A.R. 5-5-9(b) (1994 version) at the request of the applicant Cities to consider the use of alternate crops such as alfalfa. Furthermore, no compelling evidence has been offered to substantiate concerns of impairment and therefore K.A.R. 5-5-9(c) (1994 version) is not applicable in this instance.
- 87. The TYRA Limitation of 48,000 acre-feet limits the long-term supply that can be taken from the R9 Ranch. The TYRA Limitation is over and above the reduction required by the consumptive use determination. Imposing the TYRA Limitation on the consumptive use determination allows the Cities to meet their future peak demands but

limits the Cities to using only about 70% of the annual allowable diversion from the R9 Ranch, over the long-term.

- 88. Considering the reduced pumping rates, the distances between the Cities' wells and the wells of nearby water rights, the groundwater modeling results provided by the Cities, and the TYRA Limitation on diversions from the R9 Water Rights, the Chief Engineer finds, pursuant to K.S.A. 82a-708b(a)(2), that for each of the wells for which the Cities have applied to change from irrigation use to municipal use as requested in the Change Applications and explained herein, the Cities have demonstrated in each case that the proposed quantities for municipal use as requested in the Change Applications and explained herein are reasonable and will not impair existing rights.
- 89. The Chief Engineer finds that approval of the Change Applications, which will permit the diversion of a total of up to 6,756.8 acre-feet of water per calendar year from all of the R9 Water Rights combined, will not cause the net consumptive use from the local source of water supply for the new municipal use to exceed the net consumptive use from the same local source of water supply by the original irrigation use.
- 90. The resulting total authorized quantity for municipal use for each R9 Water Right, after the changes contingently approved herein, must be the lesser of the net consumptive use or the maximum annual quantity authorized (i.e., certified, in the case of each of these R9 Water Rights) for irrigation use for each such R9 Water Right. K.A.R. 5-5-9(a)(4) (1994 version).
- 91. Accordingly, the Chief Engineer finds that because of the changes contingently approved herein, and subject to the Limitations and conditions provided herein, the total authorized quantities that may be diverted for municipal use for each R9 Water Right are the amounts listed in Table 1 attached as **Appendix B**, which listed amounts are the lesser of the net consumptive use or the maximum annual quantity authorized (certified) for irrigation use for each R9 Water Right. For all R9 Water Rights combined, this contingently authorized total quantity for municipal use is 6,756.8 acrefeet of water per calendar year (subject to the Limitations and conditions as further provided herein).

IV. Limitations on Quantities for Municipal Use

A. TYRA Limitation

a. Basis of TYRA Limitation

92. The Kansas Water Appropriation Act provides that any owner of a water right may change the place of use, the point of diversion, or the use made of the water

without losing priority of right, provided such owner demonstrates to the Chief Engineer that any proposed change is reasonable and will not impair existing rights. K.S.A. 82a-708b.

- 93. Furthermore, the Kansas Water Appropriation Act provides the Chief Engineer with authority to control, conserve, regulate, allot, and aid in the distribution of the water resources of this state for the benefits and beneficial uses of all of its inhabitants in accordance with the rights of priority of appropriation. K.S.A. 82a-706.
- 94. The Chief Engineer finds that the aforementioned considerations and authority of K.S.A. 82a-706 and 82a-708b, along with the unique aspects of the Project, including but not limited to (a) its being subject to the Water Transfer Act, (b) the need to make as clear as possible the expected nature of impacts into the long-term future, and (c) the Cities' request for a procedure to allow the reasonable quantity for municipal use to inflate over an indefinite time, necessitate a realistic assessment of the long-term impacts of the Project on the R9 Ranch wellfield and the surrounding area and a finding that the long-term withdrawals for municipal use allowed pursuant to this Master Order are consistent with the quantity of water that reasonably can be diverted from the water resources on the R9 Ranch wellfield over the long-term without unreasonable effects to the area.
- 95. Thus the Chief Engineer finds that it is appropriate to allow the Cities to divert in any calendar year, or a series of calendar years, the full amount of 6,756.8 acrefeet of water for municipal use from all R9 Water Rights combined, as determined herein and consistent with the R9 Ranch's historic consumptive use, while imposing the TYRA Limitation, to wit: a Limitation on the quantity of water that can be diverted from the combined R9 Water Rights for municipal use during any rolling 10-year period, based on an estimate of the quantity that can be reasonably diverted from the water resources on the R9 Ranch wellfield over the long-term without unreasonable effects to the area.
- 96. To establish the TYRA Limitation, the Chief Engineer required the Cities to develop modeling work to form the basis of such Limitation and to assess the impact of this pumping of the R9 Water Rights on the surrounding area. The Cities' model results explained below in Subsection IV.A.b. suggest that 48,000 acre-feet of water during any, each, and every ten consecutive calendar years (i.e., a ten-year rolling aggregate of 48,000 acre-feet, or an average of 4,800 acre-feet per calendar year) is a reasonable Limitation to impose on the long-term yield from all of the R9 Water Rights combined. In other words, the quantity diverted during a calendar year from all of the R9 Water Rights combined, plus the total of the quantities diverted from all of the R9 Water Rights combined during each of the 9 previous calendar years, should not exceed 48,000 acre-feet of water.

97. The Cities' model results suggest that if this TYRA Limitation is applied on such a rolling-aggregate basis, then the overall mass-balance of water extracted versus water entering the area demonstrates that the effects on the area of pumping from the R9 Water Rights will not be unreasonable.

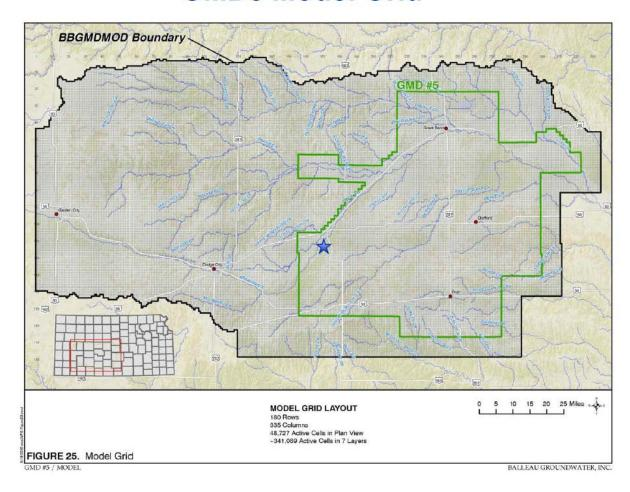
b. Modeling Supporting the TYRA Limitation

98. The following model results obtained by the Cities and confirmed by the Chief Engineer support the imposition of the TYRA Limitation, as discussed above.

i. The GMD5 Model

- 99. Quantifying and analyzing the effects of the 48,000 acre-feet of water figure (or 4,800 acre-feet of water per calendar year, on average), which figure the Chief Engineer has imposed as the TYRA Limitation, was accomplished by the Cities' modelers using a three-dimensional groundwater flow model developed by BGW for GMD5 (the "GMD5 Model").
- 100. A detailed report describing the construction and calibration of the GMD5 Model can be found in the BGW report titled *Hydrologic Model of Big Bend Groundwater Management District No. 5*, dated June 2010 (the "BGW Report").
- 101. The Cities' modelers, BMcD, acquired the BGW Report and model files from DWR through a Kansas Open Records Act request. The results of the BMcD modeling are discussed in their modeling report dated February 13, 2018, which report was submitted to the Chief Engineer that day. On or about February 16, 2018, the BMcD modeling report was posted on DWR's website for this matter and the related groundwater modeling files were made available to interested parties. As is noted elsewhere, as a result of the public review process, a relatively minor error was found in the modeling work done by BMcD. BMcD fixed the error, made new model runs, and provided a revised model report dated September 24, 2018.
- 102. As shown in the GMD5 Model Grid below, the GMD5 Model area encompasses the entirety of GMD5, a substantial area up-gradient of the district, and additional area down-gradient from the district.

GMD5 Model Grid



- 103. The GMD5 Model utilizes USGS' MODFLOW™2000 three-dimensional groundwater-flow modeling code. It includes the recharge, streamflow, pumping, and other pertinent data for the 68-year period from December 1939 through December 2007.
- 104. BMcD imported the model construction, hydrogeological parameters, and well-pumping data contained in the GMD5 root MODFLOW files into Groundwater Vistas Version 6.0 ("GWV"), pre- and post-processing software, to run the GMD5 Model. GWV provides a graphical user interface to streamline data entry and processing of model results.
- 105. BMcD completed an initial run to verify that the GMD5 Model was correctly imported and set up in GWV. BMcD did not make any changes to the data or hydrogeological parameters of the GMD5 Model during the verification process.

- 106. Verification was accomplished by direct comparison of the mass-balance results, drawdown values, and water-level contours to the values from the BGW Report and the model output files obtained from DWR.
- 107. The water-level, drawdown, and mass-balance results calculated during the evaluation run correlated very well with the values reported for the base case in the BGW Report and output files.
- 108. To evaluate the long-term yield from the water resources on the R9 Ranch, the internal Hydrostratigraphic Units ("HSU") package in GWV was utilized for the computation of sub-regional water balances instead of the USGS ZONEBUDGET package.
- 109. These two packages perform the same function and provide equivalent results, essentially calculating the mass budget for a sub-region of the model.
- 110. The GMD5 Model was utilized to estimate the amount of water that flows into and out of the R9 Ranch HSU. Properties evaluated include recharge, evapotranspiration, well pumping, lateral groundwater flow into and out of the HSU from the surrounding aquifer, streamflow, and groundwater storage.
- 111. The GMD5 Model simulates a period of time from December 1939 through December 2007. As BGW points out in the BGW Report, DWR has metered records of the volumes pumped from individual wells after 1990. Since those metered quantities for 1991 to 2007 provide the highest quality data, BMcD utilized this time period to complete the initial evaluation of the aquifer.

ii. The Modeled Scenarios

- 112. BMcD completed multiple model runs using an iterative process to determine a maximum average quantity of water that could be diverted without adverse effects on the aquifer. The pumped quantities from the proposed municipal wells were increased and decreased in successive model runs and the effects of the changes on the model output parameters and water levels were evaluated. In consultation with DWR, it was determined that the aquifer could sustain an average of 4,800 acre-feet per year with reasonable changes in water levels.
- 113. "Short-Term Baseline Irrigation Scenario": BMcD first developed a "baseline" 1991–2007 scenario within GWV (the "Short-Term Baseline Irrigation Scenario"), which included all of the existing irrigation and irrigation return wells on the R9 Ranch as in the GMD5 Model. (Irrigation return wells were utilized in the GMD5 Model development to simulate the volume of water that infiltrates back into the aquifer during irrigation operations. See the BGW Report for further description and explanation of how the return flows were calculated.)

- 114. "Short-Term Maximum Average Scenario": A second 1991–2007 scenario was developed in which those irrigation and irrigation return wells were then removed from the GMD5 Model and replaced with the proposed municipal wells (the "Short-Term Maximum Average Scenario"). Pumping in the portion of the R9 Ranch HSU outside the R9 Ranch remained unchanged. The municipal wells were pumped at 4,800 acre-feet of water on a 24-hour per day, 365.25-day per year basis for the 17-year period. According to the model, at the end of the 17-year period, pumping 4,800 acre-feet of water per calendar year resulted in approximately 0.3 feet of additional drawdown at the R9 Ranch boundary.
- 115. To simulate the effects of long-term municipal pumping, BMcD used the data from the model runs for 1991–2007 to simulate a 51-year period.
- 116. The hydrologic data for the 17-year period from 1991 to 2007 was used for years 1 through 17, repeating the same data to simulate years 18 through 34, and repeating the data again for years 35 through 51.
- 117. All but two of the hydrogeologic parameters in the 51-year model remained unchanged.
 - a. The Arkansas River gage at the Dodge City and the former Kinsley gage reflect a significant decrease in flow after 2006. To recognize diminished flows in the Arkansas River, BMcD set the upstream flow contribution in the Arkansas River to zero after year 16 in the 51-year model.
 - b. In the GMD5 Model, the elevation of the Arkansas River declined linearly each year to account for erosion of the bottom of the channel. Since flow in the stream channel was removed, continued down-cutting of the riverbed elevation would not take place.
- 118. "Long-Term Baseline Irrigation Scenario": As with the 17-year model, after setting up the 51-year model, BMcD ran the model with the irrigation and irrigation return wells on the R9 Ranch to arrive at the "Long-Term Baseline Irrigation Scenario".
- 119. "Long-Term Maximum Average Scenario": To demonstrate the long-term effects of withdrawing water available from the R9 Ranch under the TYRA Limitation, an additional 51-year scenario was developed by removing the irrigation and irrigation return wells on the R9 Ranch and inserting the proposed municipal wells (the "Long-Term Maximum Average Scenario"). Pumping in the portion of the R9 Ranch HSU outside the R9 Ranch remained unchanged. The model was then run pumping at 4,800 acre-feet of water, 24 hours per day on a 365.25-day per year basis for the 51-year period resulting in approximately 0.8 feet of additional drawdown at the R9 Ranch boundary after 51 years of pumping versus the Long-Term Baseline Irrigation Scenario.

- 120. "Long-Term Projected Operations Scenario": To demonstrate the long-term effects of the Cities' projected actual withdrawal of water from the R9 Ranch, an additional 51-year scenario was developed by assigning municipal wells pumping rates equal to the projected operation of the R9 Ranch as a municipal water supply (the "Long-Term Projected Operations Scenario"). The wells were installed in phases and pumping was cycled among the wells operating at the actual projected rates. Production was stepped up over time based on the projected increase in municipal demand. Pumping was also increased in June, July, and August of each year to reflect increased demand during the hot summer months.
- 121. The Long-Term Projected Operations Scenario produced higher water levels over most of the R9 Ranch and the surrounding area than the Long-Term Baseline Irrigation Scenario. When compared to the Long-Term Baseline Irrigation Scenario, there was a water level rise of approximately 0.5 feet at the R9 Ranch boundary to the north and east after 51 years of pumping.
- 122. "Long-Term Projected Operations with 2% Drought Scenario": At DWR's request, a 2% drought scenario (the "Long-Term Projected Operations with 2% Drought Scenario") was inserted in the 51-year model. Data for the 1952 to 1957 historical period was extracted from the GMD5 Model and inserted as years 35 through 39 in the 51-year simulation. This placed the drought two-thirds of the way through the 51-year model and after water demand has increased.
- 123. BMcD ran the model using the assigned pumping rates equal to the projected operation of the R9 Ranch as a municipal water supply described above for the previous model run but with substantially increased pumping during the drought. After the drought, the pumping returned to the previous pattern.
- 124. The *Long-Term Projected Operations with* 2% *Drought Scenario* maximized the quantity pumped from the R9 Ranch during the drought without exceeding the TYRA Limitation.
- 125. "Long-Term Baseline Irrigation with 2% Drought Scenario": To evaluate the long-term effects of municipal pumping on the R9 Ranch in the event of a 2% drought, BMcD developed an additional long-term baseline irrigation scenario adjusted for the recharge parameters related to the drought sequence (the "Long-Term Baseline Irrigation with 2% Drought Scenario").
- 126. The Long-Term Projected Operations 2% Drought Scenario resulted in higher water levels over most of the R9 Ranch and the surrounding area versus the Long-Term Baseline Irrigation with 2% Drought Scenario. When the Long-Term Projected Operations with 2% Drought Scenario was compared to the Long-Term Baseline Irrigation with 2%

Drought Scenario, there was a water level rise of approximately 0.4 feet at the R9 Ranch boundary to the north and east after 51 years of pumping.

c. Review and Discussion of the TYRA Limitation

- 127. The quantity of the TYRA Limitation was the subject of considerable public comment at the Public Meeting and thereafter.
- 128. It should be noted at the outset that the Cities contend that the Chief Engineer does not have the authority to impose the TYRA Limitation. The Chief Engineer acknowledges but does not agree with the Cities' contention.
- 129. GMD5 correctly acknowledged that DWR does not routinely impose Limitations of the type or magnitude of the TYRA Limitation on orders approving change applications.
- 130. GMD5 recommended lowering the TYRA Limitation to 40,000 acre-feet, on the grounds that (1) an average of 4,000 acre-feet per calendar year is the average pumping from the R9 Ranch in the baseline (historic) scenario, and (2) while an average of 4,800 acre-feet per calendar year is near equilibrium, GMD5's consultant believed that a more realistic equilibrium, and one that would have no effect in the basin, would be closer to an average of 4,000 acre-feet per calendar year.
- 131. Water PACK and its consultant expressed concern that the Cities' modeling work understates the water level declines near the R9 Ranch. One public comment asked what level of depletion to the aquifer would be allowed by the Chief Engineer. There were significant comments on the sufficiency of the modeling work done by the Cities as a basis for the TYRA Limitation. Water PACK and others opined that the TYRA Limitation should be based on an amount of water that could be diverted from the R9 Ranch without causing any present or future water level declines. These opinions may be based on the incorrect assumption that the Chief Engineer proposed the TYRA Limitation to prohibit all present or future declines.
- 132. Because of the unique nature of the Cities' Change Applications, the Chief Engineer had required the Cities to use the robust GMD5 model to determine the long-term yield from the R9 Water Rights if changed from irrigation to municipal use.
- 133. DWR was consulted during BMcD's adaptation of the GMD5 Model described in the revised Modeling Report dated September 25, 2018, and DWR's technical staff reviewed and commented on the modeling work as it was being developed.
- 134. After receiving public comment, DWR made an independent review of the model performance and water level changes on the R9 Ranch and immediate vicinity, including comparing historical data with the model results.

- 135. KBE agreed that the GMD5 Model could be an appropriate tool to evaluate regional water-management actions, provided that certain updates and calibrations are made.
- 136. The Chief Engineer finds that no such updates or calibrations are necessary to rely on the GMD5 Model for the purposes herein. The Chief Engineer understands that groundwater modeling is not a perfect science, but as discussed in detail below, the Chief Engineer has confidence in the modeling results based on the existing characteristics of the GMD5 Model. The GMD5 Model is the best tool available to evaluate the likely effect that approving the Change Applications will have on the area's water resources.
- 137. The Cities are entitled to make reasonable beneficial use of the R9 Water Rights. The GMD5 Model shows that the Cities' intended usage of the R9 Water Rights will cause the water levels of the R9 Ranch to continue to decline at varying but reasonable rates, while the neighboring water-right owners to the R9 Ranch will continue to deplete the aquifer as well but without being subject to such unique Limitations as the TYRA Limitation imposed on the Cities.
- 138. These arguments and the related evidence are further reviewed and discussed below.

i. Have groundwater levels declined or are they expected to decline at an excessive rate?

- 139. With respect to groundwater level trends, Dr. Keller's PowerPoint presentation at the public meeting showed trends at 10 monitoring wells in the general area from the Kansas Geological Survey's Wizard water level data set over the period 1995–2016. He argued that rates of water level decline shown warrant extra attention and should be considered in the determination of the amount that could be changed to municipal use and transferred out of the basin. Pertinent data are the two wells on the R9 Ranch (well #s 4 and 5) and nearby well #3, approximately one mile south of the southeast boundary of the R9 Ranch. His examination of the hydrographs on the R9 Ranch show an average decline rate of approximately 0.15 ft/year and well #3 south of the R9 Ranch declining at approximately 0.50 ft/year over the period noted. Dr. Keller also created a spatial analysis from the aforementioned Wizard water level data set for the period 2001–2016, determining rates of decline of approximately 0.33 ft/year on the north side of the R9 Ranch, up to 0.67 ft/year on the southeast part of the R9 Ranch. Dr. Keller reported a mean decline rate on the R9 Ranch of 0.53 ft/year for the 2001-2016 period.
- 140. In an August 6, 2018 letter by BMcD, the Cities provided a response to KBE's June 21, 2018 presentation on groundwater level trends at the Public Meeting.

BMcD states, "we evaluated the information presented using publicly available data from the Kansas State Weather Data Library, Office of the State Climatologist, the U.S. Drought Monitor, and the Kansas Geological Survey Water Well Level Database. In addition, we reviewed data from 15 water-level monitoring wells installed on the R9 Ranch to evaluate whether KBE's conclusion that water levels are declining is consistent with observed water levels on and near the R9 Ranch." BMcD concluded that KBE's analysis is flawed in the following ways: (1) only two of the ten wells KBE analyzed are actually on the R9 Ranch; the remaining analyzed wells range from 1.25 miles away to 4.5 miles from the R9 Ranch boundary; (2) additional data was publicly available and not used; and (3) the period selected, 1995-2016, illustrates "a skewed and unrealistically negative picture" of water level trends by starting with a wet period and ending with a dry period. BMcD provided additional information showing how water levels fluctuate with precipitation on three long-term wells on the R9 Ranch and in other wells in the area. The letter also provided a summary of 2014–18 data collected by the Cities from the monitoring well network established on the R9 Ranch. BMcD concludes: "Each of the hydrographs presented above for sites on the R9 Ranch clearly fluctuate with precipitation and provide no evidence of a declining trend as KBE incorrectly concludes. In addition, the above results are consistent with monitoring wells installed across the R9 Ranch, which all have water levels that are stable or in slight incline over the past several years."

- 141. DWR independently examined water levels on the R9 Ranch and in the immediate vicinity using historical observations, the water levels incorporated in the historical groundwater model simulations, and the GMD5 Model's future simulated water levels. DWR found good correlation between the trends in observed water levels and modeled trends in the historical simulations (see Figures 3–6 of the DWR Staff Review), which provided confidence in the modeling.
- 142. In examining the model future simulations, DWR determined the average rates for groundwater declines on the R9 Ranch and vicinity, for both the base case and the 4,800 acre-feet per year future (see Table 2 of the DWR Staff Review, and Figures 9, 10, 13, and 14 therein), with the values for the base run and 4,800 acre-feet per year simulations being nearly identical. Total 51-year declines and rates of declines (in parentheses) for the 4,800 acre-feet per year simulation for the R9 Ranch were: R9 Ranch overall, 5.2 feet (0.10 feet/year); southwest R9 Ranch, 3.0 feet (0.06 feet/year); northeast R9 Ranch, 5.4 feet (0.11 ft/year); southeast R9 Ranch, 10.2 feet (0.20 ft/year). Immediately south of the R9 Ranch, the 51-year decline was 11.6 feet (0.23 feet/year) and just northwest of the R9 Ranch the 51-year decline was 1.6 feet (0.03 feet/year).

- 143. As is noted by BMcD's work and others, water levels on the R9 Ranch and in the vicinity do fluctuate over periods of wet and dry cycles as noted in the data and do exhibit a gradual downward trend.
- 144. The Chief Engineer finds that these trends, however, do not undermine confidence in the use of the GMD5 Model to simulate the effects of the Cities' planned operation of the wells on the Ranch, and that the low to moderate rates of water level decline evidenced in the record and anticipated in the future are not inconsistent with the long-term yields determined for the R9 Ranch by BMcD's modeling analysis and are acceptable for purposes of determining the Limitations discussed in this Section IV.

ii. Is the groundwater modeling completed by the Cities sufficient for evaluating the proposed changes?

- of City of Hays Water Transfer/R9 Ranch Development Scenarios and Commentary on Water PACK Analysis, prepared by its consultant, BGW. BGW's PowerPoint is a summary of their review of the modeling work done by BMcD on behalf of the Cities. With respect to the Cities' modeling, BGW identified an error in the model's stream routing but commented that the effect of the error might not be significant. While BGW stated that the Cities' modeling demonstrated little effect on nearby wells from the change from irrigation to municipal use under the scenarios presented, it believed the error reported above should be fixed and a drought scenario with higher pumping by area irrigators along with the Cities' increased use is needed to confirm this finding, again acknowledging that the differences might not be significant. With respect to BMcD's assessment of the long-term available supply with reasonable water level change, BGW believed 4,400 acre-feet/year is nearer the point of no declines.
- 146. As noted above, BGW identified a technical error in BMcD's modeling, specifically the operation of the Streamflow Routing Package, which was not correctly routing flow from cell to cell along the river flow paths. BGW also noted that simulated river stages had been adjusted. BMcD had modified streambed elevation along the Arkansas River to halt streambed downcutting beyond the first 17-year cycle as a consequence of low projected flows. BMcD corrected errors in both the routing and their adjustment of streambed elevations, and provided a revised model report dated September 24, 2018, along with revised model runs. According to the report, "The corrected model runs result in somewhat more water available to the Cities and further support the conservative approach taken by BMcD in the original model report. Nevertheless, the results of the corrected model runs do not change BMcD's overall conclusions contained the original model report. The water level changes and model

mass balance from the corrected model runs support the conclusion that 4,800 acre-feet per year is a sustainable pumping rate for the R9 Ranch."

- 147. KBE provided their review of BMcD's modeling report in a letter of August 21, 2018, expressing concerns with the modeling approach, results, and reporting. The introduction states: "We have not attempted to run the hydrogeological model...nor have we quantified the potential impact on model results and conclusions resulting from the concerns." Further, the letter expresses "confidence in the BGW GMD#5 model as an appropriate tool...to evaluate regional water-management actions" and notes that such model could be "a good basis for modeling localized actions...provided it is updated and calibrated with measured data from the vicinity of the potentially impacted area rather than relying on the model-wide assumptions and calculations." KBE lists five concerns with the BMcD modeling approach and assumptions. In addition, KBE provided a list of BMcD modeling results and reporting concerns. GMD5 provided BGW's in-line comments, dated August 27, 2018, on the August 21, 2018 KBE letter. Finally, on behalf of the Cities, BMcD provided a September 13, 2018 letter responding to both KBE's and BGW's comments. Key concerns and responses are summarized below along with pertinent DWR findings.
- 148. First, KBE stated that the historical model simulation should have been updated and recalibrated to simulate conditions to the present to provide a more appropriate starting point for future scenarios instead of beginning with previous (1991) conditions. KBE cited its compilation of water level data indicating area water levels were, on average, 8 feet lower than the 1991 condition, and that current water levels are generally lower than the model says they will be in 2042, which is the end of the future baseline simulation. BGW said that using a different starting point for the analysis might not make much difference in the results, which examines the differences in two simulations, and that differences in projections and actual water levels can be affected by many factors. BMcD concurred with both points and cited its own water level analysis showing that water levels on the R9 Ranch varied from year to year but were stable over the long term. DWR reviewed the water level data compiled in KBE's Table 1 and found most of the data used is from outside of the principal area of concern.
- 149. Second, to better capture climate variability in light of what it asserts as "climate change and the breakdown in stationarity," KBE suggested that: (1) a longer historical climate record extended to the present should be used to develop future scenarios rather than repeating 1991–2007 three times, (2) additional scenarios should have been developed with other techniques, and (3) BMcD's drought scenario is insufficient to capture long-term climate variability. BGW commented that BMcD's 51-year simulations are longer than the 30-year record that climate scientists regard as normal but suggested an improved drought simulation should be considered as well as

additional model runs to determine if climate trends would affect the results. BMcD stated their view that climate change modeling is speculative and beyond the scope of their evaluation, that adding years to the climate record would not be expected to change the results, and that their evaluation used conservative assumptions, the modeled period being 5% drier than the 30-year norm, making the simulations reasonable and sufficiently conservative for the evaluation of future conditions.

- 150. Third, KBE stated that the Arkansas River should be treated as having no flow for all years and scenarios, not just after year 16 of the simulation. BGW agreed that BMcD's simulation overestimates streamflows for the first 16 years, but notes that had BMcD used historical flow records, the simulation would result in more evapotranspiration capture and additional depletion to the local aquifer near the stream on the order of a couple of feet or less. BMcD stated that this would have limited effect on water levels on the R9 Ranch and was not likely to change results significantly when comparing two model runs based on the same assumptions.
- 151. Fourth, KBE criticized the Cities' modeling assumption that recharge to the aquifer from precipitation is the same for the municipal pumping scenarios as the irrigation scenarios. KBE asserts that recharge under the municipal pumping scenarios "could be as much as 3,000 acre-feet/year less than under irrigation conditions" because "more of the precipitation will be consumed by the non-irrigated vegetation growing on the formerly irrigated fields." BGW supports considering "post-transfer consumption of precipitation at the R9 Ranch" as a potential new stress on the hydrologic system but stated "if the post-transfer consumption of precipitation is compared to unmanaged vegetation that existed prior to irrigation, then the change in the hydrologic balance with the transfer may be less." BMcD stated that "KBE did not provide sufficient documentation of the methodology used in their calculations to provide significant evidence supporting their conclusions" and noted that the long-term model runs were based on repeats of 1991–2007 hydrology with precipitation averaging approximately five percent less than normal.
- 152. Fifth, KBE states return flow calculations of the modeling should be validated for the specific conditions on the R9 Ranch and updated to current conditions, citing its consumptive use analysis for the R9 Ranch finding crop evapotranspiration to be 72% of optimal for the R9 Ranch, which compares favorably, but is lower than the model-wide adjustment of 80% assumed by BGW in the GMD5 Model. BGW suggested BMcD can resolve the question with model simulations that investigate the sensitivity of their results to variations in return flow. BMcD stated it is unlikely that an eight percent difference in return flows will significantly influence water levels on the R9 Ranch, that the GMD5 Model is the accepted best tool available for managing and evaluating the aquifer, and that its use is a reasonable approach. Figures 3–6 of the

DWR Staff Review evidence that the GMD5 Model is performing well at matching water level trends on the R9 Ranch.

- 153. The remainder of KBE's August 21, 2018 letter is dedicated to a series of "results and reporting" concerns, again with BGW responding via its in-line comments of August 27, 2018, and BMcD providing its responses on September 13, 2018. Most significant are the following:
 - a. KBE says BMcD should compile model outputs showing water level changes on the R9 Ranch over the entire simulation period rather than just showing the differences between the irrigation and municipal use model runs at the ends of those simulations. BGW cited one example of such it provided in its PowerPoint for GMD5 for a point near the southern boundary of the R9 Ranch (in an area of highest declines) with declines of 15–20 feet over the 51-year simulation. BMcD reported that simulated long-term declines over the R9 Ranch average approximately 4 feet and provided long-term hydrographs at three monitoring locations on the R9 Ranch showing these declines. Results of DWR's review summarized above in Subsection IV.A.c.i. show projected 51-year water level declines averaging 5.2 feet for the R9 Ranch overall and ranging from 1.6 to 11.6 feet for specific portions of the R9 Ranch analyzed.
 - b. Similarly, KBE opined that BMcD should provide a discussion on the cumulative decrease in storage under the future simulations. BMcD points to its table summarizing the water budget for the various model runs to provide estimates of change in storage.
 - c. KBE asserts that in BMcD's model simulation of municipal use, the 2% drought condition simulation should also be applied to the 4,800 acre-foot per year maximum average municipal pumping scenario. BMcD responded that such a scenario is unreasonable because it does not simulate what the Cities actually would do in a drought situation. The 4,800 acre-foot per year maximum average allows for greater pumping in drought years as long as the running 10-year total does not exceed 48,000 acre-feet.
 - d. KBE's final comments address the interpretation of BMcD's model report Figure 4 showing changes in water levels in comparison to pumping rates 1991–2007. KBE asserts that if the figure was expanded to show water level changes over the future simulation period it would be "incorrect to conclude 4,800 acre-feet of municipal pumping per year is sustainable". BGW noted that "determining what is sustainable relates to the hydrologic effects from that pumping that are deemed acceptable by area water users and administrators". BMcD responded that the issues of representing water level changes has been discussed earlier in KBE's comments.

- 154. While KBE, and to a lesser extend BGW, provided specific questions and concerns with BMcD's modeling approach, assumptions, and reporting discussed above, KBE noted qualified confidence in the GMD5 Model as an appropriate tool to evaluate regional water-management actions. BGW constructed the GMD5 Model and DWR provided peer review to BGW during the model's development.
- 155. Neither KBE nor BGW produced alternate model runs to substantiate their claims that the alternate methods they proposed would result in a significantly different value for the long-term yield of the R9 Ranch or that the impacts of the Project on the R9 Ranch or in the vicinity would be substantially different.
- 156. While the data set is limited, DWR found good correlation between observed and modeled water levels in the immediate vicinity, especially in groundwater level trends.
- 157. KBE asserts that the post-transfer condition would see less recharge from precipitation because of increased water usage by vegetation on the R9 Ranch. The Chief Engineer finds, however, that the analysis presented is insufficient to reasonably conclude the magnitude of potential reductions to recharge, the effect on the long-term yield, or to demonstrate that such reduced recharge would significantly affect pumping outside the R9 Ranch.
- 158. After careful review of the modeling work, the public concerns expressed, and the responses by the Cities, the Chief Engineer finds that the GMD5 Model is the best tool available to evaluate the Change Applications and the likely effect that approving them would have on the area's water resources, and that the revised modeling work done by the Cities is sufficient to determine the long-term yield of the R9 Ranch that serves as a basis for the TYRA Limitation that the Chief Engineer imposes herein.

d. Conclusions on the TYRA Limitation

159. As stated above, because of the unique nature of the Change Approvals, the Chief Engineer required the Cities to use the GMD5 Model to determine the long-term yield of the R9 Ranch (defined as the quantity of water that can be taken from the aquifer underlying the R9 Ranch over the long-term without unreasonably affecting the area), with the intent of constraining the Cities' long-term use to this amount. BMcD performed the modeling analysis on behalf of the Cities and found the long-term yield to average 4,800 acre-feet per year. This Master Order implements the long-term yield as the TYRA Limitation of 48,000 acre-feet to allow the Cities to respond to varying annual demands. The Cities are authorized to pump up to their total authorized quantity —6,756.8 acre-feet—in any given year but are limited to 48,000 acre-feet in any ten-year period.

- 160. As noted above, GMD5 recommended setting the TYRA Limitation to 40,000 acre-feet per 10 years based on historic average use. Water PACK and others have recommended tying the TYRA Limitation to a similar value based on KBE's consumptive use analysis or to the amount of water that can be taken from the R9 Ranch on a sustainable basis, defined by Water PACK as "the maximum amount of water that...does not contribute to present and future lowering of the water table in and around the R9 Ranch."
- 161. DWR, however, routinely approves changes to water rights in the Ogallala Aquifer and elsewhere that are not "sustainable" by Water PACK's above definition. Per the Kansas Water Appropriation Act, water right owners have the right to change their water rights if the change is reasonable, does not impair, and relates to the same local source of supply. *See* K.S.A. 82a-708b(a). The Chief Engineer finds, therefore, that the Cities' Change Applications, like any other change application, cannot be constrained under state law to recent historic use or the sustainable yield, either as defined by Water PACK or DWR regulations.
- 162. While the Cities' modeling of their proposed operations shows that area water levels will continue to decline at varying but reasonable rates as noted above, like their neighbors who are also depleting the local aquifer, the Cities are entitled to make reasonable beneficial use of their R9 Water Rights.
- 163. While there is a general concern about the rates of decline in the region, the Chief Engineer's decision must be based on the specific case of the R9 Ranch and its immediate vicinity. The Chief Engineer finds that the modeling supports the Cities' determination of long-term yield of 48,000 acre-feet per every 10 years because the model reasonably represents the groundwater system of the R9 Ranch and immediate vicinity with its distribution and spacing of the wells for the R9 Water Rights and for other nearby water rights, the expected recharge, the northeasterly gradient of the groundwater table, the capture of flows from the southwest, and the lack of water rights to the northeast, all of which demonstrate that use on the R9 Ranch at this level will have limited negative effects on the nearest neighboring wells. Further, the Chief Engineer finds that the Cities' modeling of their operations constrained by such long-term yield sufficiently demonstrates that the Cities' proposed operations will not increase the rate of water level decline from the status quo and therefore will not unreasonably interfere with neighboring water rights.
- 164. Accordingly, the Chief Engineer finds that the TYRA Limitation, i.e., 48,000 acre-feet of water during any, each, and every ten consecutive calendar years, is a reasonable Limitation to impose on the long-term yield from all of the R9 Water Rights combined. An annual quantity of water from the combined R9 Water Rights of 6,756.8 acre-feet per calendar year, limited to 48,000 acre-feet of water during any, each, and

every ten consecutive calendar years, is the demonstrated quantity that may be reasonably diverted over the long-term from the R9 Water Rights. If this quantity is applied on a rolling-aggregate basis, then based on the model results, the overall mass-balance of water extracted versus water entering the area demonstrates that the effects on the area of pumping from the R9 Water Rights will not be unreasonable. Accordingly, the TYRA Limitation should be imposed on the combined R9 Water Rights.

- 165. The TYRA Limitation should be imposed for the exclusive benefit of the public as a whole and not for the benefit of any other water right, person, or entity. The TYRA Limitation is not intended to benefit any other water right, person, or entity and does not confer any benefits or create any rights in any third party.
- 166. The TYRA Limitation should not impose a Limitation on, and thus should not restrict, the quantity of water that may be diverted by the Cities from additional sources outside the current boundaries of the R9 Ranch, which sources might be developed in the future via acquisition and conversion of other water rights, applications for new water appropriation rights, or some form of augmentation.
- 167. The imposition of the TYRA Limitation is based, in primary part, on the Chief Engineer's review and consideration of the results of groundwater modeling discussed above in Subsection IV.A.b. Such modeling represents the best science currently available, at a reasonable cost, to estimate the long-term water supply of the R9 Ranch and surrounding area. Based on DWR's participation in GMD5's robust model-development process, including review by DWR's groundwater modeling expert, Steve Larson of S.S. Papadopulos and Associates, the Chief Engineer believes it is reasonable to rely on such modeling results to determine and impose the TYRA Limitation.
- 168. Additional, although secondary, bases for the TYRA Limitation are (1) the fact that the Arkansas-Pickerel Subbasin of the Upper Arkansas River Basin is closed to new appropriations, and (2) the underlying concerns and the restrictions of the Arkansas River IGUCA Order issued by the Chief Engineer on September 29, 1986, as amended on March 6, 1987, and again on October 14, 2013. Accordingly, the previous, draft proposed Master Order provided that if either of these additional bases were to be materially changed, then the TYRA Limitation would be automatically removed. GMD5, however, objected to any provisions that would automatically cause the TYRA Limitation to lapse, without any input from GMD5. The Chief Engineer finds GMD5's concern valid. Given the prominence of the TYRA Limitation within this Master Order, the unlikelihood that either of such additional bases will be materially changed in the future (and even if they were, the likelihood that the resulting impact on the long-term water supply of the R9 Ranch would be small), the Chief Engineer has declined to

include in this Master Order any provision that would automatically cause the TYRA Limitation to be removed.

- 169. The Chief Engineer finds that additional data collection, further refinement and/or calibration of the existing GMD5 Model discussed above in Subsection IV.A.b. (including upgrades to such model), or the creation of an entirely new model, could result in changes to the conclusions that form the primary basis for the TYRA Limitation, in which case it may be appropriate to increase the TYRA Limitation. For example, the long-term yield determined herein assumes an upstream flow contribution in the Arkansas River of zero after year 16 in the 51-year model. Additional data collection could demonstrate that this condition has changed and show that consistent flow upstream of the R9 Ranch is occurring and is likely to continue, such that the long-term yield has increased. Accordingly, this Master Order sets out below in Subsection XIII.A. the circumstances under which the TYRA Limitation may be increased.
- Applications should allow for a future change to the TYRA Limitation, either greater or lesser than the amount initially imposed, and that a public hearing on such should be required before any change is made. Although the Chief Engineer agrees that a public hearing should be required before any such increase (see Subsection XIII.A. below), the Chief Engineer does not agree that the TYRA Limitation should be subject to decrease, even if future conditions result in changes to the modeling that formed the primary basis for the TYRA Limitation. Like any other applicant for changes to water rights, the Cities are entitled to a firm determination now, based on the best science currently available, of the most limiting way in which the imposed Limitations will affect their R9 Water Rights. This is necessary to allow for reasonable planning, and it is even more appropriate given the significant investment that the Cities intend regarding the Project.

B. Reasonable-Need Limitations

- 171. The Project will provide a long-term supply of water to the Cities and to other communities in the region; the Project is expected to have a design life of at least 50 years and to be productive even longer.
- 172. The Kansas Water Appropriation Act limits appropriation rights to the reasonable needs of appropriators. K.S.A. 82a-707(e). An applicable DWR regulation requires that the approval for a change in the use made of water shall be subject to a Limitation to that quantity that is reasonable for the proposed new use. *See* K.A.R. 5-5-9(a)(6) (1994 version).
- 173. Accordingly, in making the contingent approvals provided herein, the Chief Engineer must impose a Reasonable-Need Limitation on each City's use of water

from all municipal water rights for which the City is the place of use, to an amount that represents the total reasonable municipal needs of that City. This means that a City's municipal use of water from the total authorized quantity for the R9 Water Rights as determined and found above by the Chief Engineer in Section III., when such use is combined with that City's use of water from all other municipal water rights for which the City is the place of use, must be an amount that is reasonable for municipal use by that City.

- 174. DWR's traditional method of determining the reasonable needs of municipal users, based on a 20 to 40 year timeframe, is appropriate for most growing municipal users, principally because most users are close to sufficient alternative sources to address their short-, medium-, and long-term needs.
- 175. Unlike most other Kansas cities, the Cities must look far afield to find reliable water sources.
- 176. The Cities state that they have considered numerous alternative sources, including Wilson Reservoir and the Smoky Hill River in eastern Russell County. The Cities assert that extensive hydrology and engineering studies have shown that these alternatives are unworkable or too expensive.
- 177. The Cities further assert that financing for the Project is likely to require amortization over the entire design life of the infrastructure, and that as a practical matter, the Cities cannot afford to build a pipeline from Edwards County if they must seek change-application approval, in stages, for increasing quantities of water for municipal use only as those quantities prove to be needed by the Cities. The Cities further assert that they cannot risk the multiple transfer proceedings that would be required for such incremental change-application approvals. The Cities believe that it is unlikely that they can obtain long-term financing for the Project if the full sustainable reasonable quantity of water for municipal use that is available from the R9 Ranch is not approved with an objective method for reasonable increases as municipal water needs increase.
- 178. Based on the above assertions and concerns of the Cities, which the Chief Engineer finds are reasonable, and having determined that no waivers of applicable regulations are required, the Chief Engineer finds that DWR's traditional method to determine the "reasonable needs" of municipal users is not appropriate in this case. Thus a longer planning horizon is a practical necessity in this case and is consistent with the overall purposes of Kansas water law and its underlying policies, as long as the longer planning horizon does not permit the Cities to use water in excess of their reasonable municipal needs. *See* K.A.R. 5-5-9(a)(6) (1994 version).

- 179. For these reasons and others, the Cities have requested contingent approval of the Change Applications, with objective standards to establish the reasonable quantities for municipal use for each of the Cities into the future, based on actual and projected population changes, the reasonable needs of additional users, and other measurable indices that allow approved quantities to increase as needs and demand change.
- 180. More specifically, for purposes of determining the reasonable quantities for municipal use for each of the Cities into the future, the Cities have requested the use of the method outlined below in Subsection XIII.B.b. (titled *Method to Establish Reasonable-Need Limitations*) of this Master Order.
- 181. Because of the Chief Engineer's findings in this Subsection IV.B. and because the Cities have purchased the R9 Water Rights (which are certified water appropriation rights) and seek to change them from irrigation to municipal use, the Chief Engineer finds that the Cities' proposed method to determine the Reasonable-Need Limitations is acceptable for use in this particular situation and should be approved.
- 182. The Chief Engineer finds that, based on the method outlined below in Subsection XIII.B.b., Hays' initial Reasonable-Need Limitation should be 5,670.23 acrefeet of water per calendar year, for all of the R9 Water Rights combined with all other municipal water rights for which Hays is the place of use. The calculation for such initial estimate is shown in **Appendix D**.
- 183. Similarly, the Chief Engineer finds that, based on the method outlined below in Subsection XIII.B.b., Russell's initial Reasonable-Need Limitation should be 1,841.3 acre-feet of water per calendar year, for all of the R9 Water Rights combined with all other municipal water rights for which Russell is the place of use. The calculation for such initial estimate is shown in **Appendix E**.

V. Treatment Losses

- 184. The Cities have not determined whether treatment, if any, of the water from the R9 Ranch should take place before or after delivery of water to any users.
- 185. Current treatment technologies consume a portion of the raw water and generate non-potable wastewater but new treatment technologies are likely to develop over the life of the Project.
- 186. The reasonable quantity of water that may be diverted from the R9 Ranch for municipal use should include a reasonable quantity of water for Treatment Losses.

187. All water from the R9 Water Rights should be metered at the wellhead, as it leaves the pump station, and as it is delivered to any user. In addition, all Treatment Losses should be accurately quantified and reported as required by K.S.A. 82a-732.

VI. Change in Places of Use

- 188. The authorized places of use for the R9 Water Rights, as contingently changed by this Master Order from irrigation to municipal use, should be such places that are described in **Appendix F**.
- 189. The Chief Engineer finds that this contingent change in places of use is reasonable, will not impair existing rights, and relates to the same local source of supply as that to which the R9 Water Rights relate. *See* K.S.A. 82a-708b(a).

VII. Rates of Diversion

A. Rates of Diversion for Consolidated Municipal Wells

- 190. Each of the R9 Water Rights was perfected and certified by individual wells, as reflected in the relevant certificates of appropriation.
- 191. The Change Applications propose to consolidate quantities from multiple R9 Water Rights and multiple wells into 14 proposed consolidated municipal wells (consolidated municipal wells A through N) as reflected in Table 1 attached as **Appendix B** and as shown on **Exhibit 33**, because it is more effective and efficient to divert the consolidated quantities from fewer wells.
- 192. Because of the contingent nature of the Change Approvals, the actual design of the proposed municipal wells has not yet been undertaken by the Cities.
- 193. The Change Applications propose that the rates of diversion for each of the new consolidated municipal wells be the greatest rate of the following:
 - a. the rate required to divert the full annual quantity allowed for each new well during a 180-day period of continuous operation;
 - b. the highest perfected rate of the irrigation wells being combined into a new municipal well;
 - c. the estimated rate that the water resources on the R9 Ranch are likely to be capable of producing based on existing saturated thickness and transmissivity data and before any additional hydrologic testing; and
 - d. a minimum rate of 700 gpm.
- 194. Such requested rates of diversion for each of the new consolidated municipal wells, as determined above, are summarized in Table 2 attached as **Appendix G**.

- 195. The Chief Engineer finds that the quantities from multiple R9 Water Rights and multiple wells, which quantities are available after conversion from irrigation to municipal use, should be contingently consolidated into 14 consolidated municipal wells (consolidated municipal wells A through N) as reflected in Table 1 attached as **Appendix B** and also in Table 3 attached as **Appendix H**, and as shown on **Exhibit 33**.
- 196. The Chief Engineer finds that the contingently consolidated rate for each of the 14 consolidated municipal wells (consolidated municipal wells A through N) is reasonable and should be the consolidated rates as reflected in Table 2 and Table 3.

B. Reductions of Rates of Diversion for R9 Water Rights

- 197. The Change Applications propose that each of the individual irrigation wells authorized by the R9 Water Rights be assigned to the new consolidated municipal well or wells, as set forth in Table 1 attached as **Appendix B**.
- 198. To result in a rate of diversion that is reasonable when each of the irrigation wells is assigned to one or more of the aforementioned consolidated wells, the individual rates of diversion for each of the R9 Water Rights either should be retained as the authorized rate of diversion set forth in the certificate of appropriation for such water right, or should be reduced to the rate or rates of diversion for the consolidated municipal well or wells as set out above in Table 2, whichever is less. The outcome of this comparison is shown in Table 3 attached as **Appendix H**.
- 199. Accordingly, the Chief Engineer finds that the individual rates of diversion for each of the R9 Water Rights either should be retained as the authorized rate of diversion set forth in the certificate of appropriation for such water right, or should be reduced to the rate or rates of diversion for the consolidated municipal well or wells as set out above in Table 2, whichever is less. The Chief Engineer finds that the outcome of this comparison is shown in Table 3, Column E, "Rate by Well and by Right (GPM)."

C. Limitations on Rates of Diversion for R9 Water Rights When Sharing a Common Consolidated Municipal Well

200. To result in a combined rate of diversion that is reasonable for each consolidated municipal well, the Chief Engineer finds that, when multiple R9 Water Rights are authorized herein to divert water from a common consolidated municipal well, Limitations should be imposed such that the rate of diversion under the junior priority R9 Water Right(s) is limited to the rate of diversion for the consolidated municipal well as listed in Table 2, when combined with senior priority R9 Water Right(s); provided, however, and subject to priority of right during any water right

administration, each R9 Water Right that is combined into a common point of diversion will be deemed to operate simultaneously at up to the rates set out in Table 2.

- 201. The Limitations that the Chief Engineer finds should be imposed as stated above are shown in Table 3, Column G, "Rate Limitation by Well and by Right (GPM)," attached as **Appendix H**.
- 202. The Cities are concerned that for one or more of the consolidated wells, they might not be able to find a suitable location for a single well within the area designated on the maps attached to the Change Applications. In addition, the Cities are concerned that more than one well may be needed or desired in the future, for example, when an original municipal well is replaced or to supplement a municipal well.
- The Chief Engineer finds that the Cities' aforementioned concerns are 203. reasonable. Accordingly, to (a) allow the Cities to file future applications requesting a change in the point of diversion for one or more of the 14 consolidated municipal wells A–N; (b) allow the Cities to divert each of the annual quantities of water set out in Table 2 from more than one consolidated municipal well; and (c) otherwise provide the Cities with operational flexibility to operate the consolidated wells singly or in combination; the Chief Engineer finds that a future approval of an application to change the point of diversion of an R9 Water Right should either remove or modify, as needed, the reasonable rate Limitation discussed above and as shown in Table 3, Column G, "Rate Limitation by Well and by Right (GPM)," depending on the new reasonable rate for the new consolidated municipal well(s). Provided, however, that an R9 Water Right's rate of diversion that has been reduced as shown in Table 3, Column E, "Rate by Well and by Right (GPM)," should not be restored to the rate of diversion as set forth in the certificate of appropriation for such R9 Water Right (i.e., Table 3, Column B, "Authorized (Certified) Rate per Irrigation Well (GPM)").

VIII. Change in Points of Diversion

A. Municipal Wells

- 204. The Cities have selected 14 preliminary well sites designated as municipal wells A–N. *See* Table 2 attached as **Appendix G**. Specific well locations are more particularly described in the Change Applications and the Change Approvals. All of the previously approved irrigation wells are consolidated into one or more of the new municipal wells as shown on the map attached as **Exhibit 33** and in Table 1 attached as **Appendix B**.
- 205. The Cities have reviewed the existing data to formulate a plan for the diversion and transportation of water from the R9 Ranch to the Cities. Because the transfer proceedings have not yet been completed and because of the advisability of

conducting hydrologic testing as part of the design process, the Cities have not selected precise well locations at this time.

- 206. The well-design process may reveal that optimum well locations are more than 300 feet from the preliminary well locations set out in the Change Approvals. For these and other reasons, the Cities have requested approval to place wells within 1,000 feet of the preliminary well locations.
- 207. The Chief Engineer finds that the Cities' request is reasonable as long as the following applicable well-location requirements and restrictions are met:
 - a. None of the municipal wells may be moved more than 2,640 feet from the points of diversion authorized in the certificates of appropriation or approved changes, if any, that predate this Master Order. *See* K.A.R. 5-25-2a(a).
 - b. All of the municipal wells must be completed in the same local source of supply in which the currently authorized wells were authorized to be completed. *See* K.S.A. 82a-708b(a)(3).
 - c. All municipal wells must be more than 1,320 feet from wells that carry an earlier priority except those wells owned by the Cities. *See* K.A.R. 5-25-2(a).
 - d. All municipal wells must be more than 660 feet from all existing domestic wells, except those domestic wells owned by the Cities. *Id.*
 - e. There are ten existing irrigation wells on the west side of the R9 Ranch that are completed in the Arkansas River alluvium based on the "Alluvial Aquifer" geographic information system layer from the Kansas Data Access & Support Center. Each of the proposed municipal wells is either (a) farther from the center line of the Arkansas River than each of the ten currently authorized irrigation wells completed in the River alluvium that are being consolidated with a proposed municipal well or (b) is less than 10% closer to the center line of the Arkansas River than each of the ten currently authorized irrigation wells completed in the River alluvium that are being consolidated with a proposed municipal well. *See* K.A.R. 5-5-13. Any future changes to a point of diversion of an R9 Water Right must comply with K.A.R. 5-5-13.

B. Proximity to Existing Irrigation Wells Outside the R9 Ranch

208. The Cities have proposed prohibiting the location of any new municipal well within one-half mile of any existing irrigation well outside of the boundaries of the R9 Ranch. The excluded areas are shown in gray on **Exhibit 33**. Specifically, no new or replacement municipal well may be located within 2,640 feet of the authorized location,

as of the date the Change Applications were filed, of any well authorized by DWR File Nos. ED30; 19,522; 24,992; 29,123; 32,661; or 33,028.

C. Summary of Findings Regarding Points of Diversion

- 209. The Change Applications comply with K.A.R. 5-5-13.
- 210. The Change Applications take into account the considerations and findings described in Subsections VIII.A. and B. above, and include maps showing:
 - a. the authorized irrigation well locations;
 - b. a one-half mile radius buffer around each of the authorized irrigation well locations;
 - c. the preliminary municipal well locations;
 - d. a 1,000-foot buffer around the preliminary municipal well locations; and
 - e. the proposed areal restrictions around the preliminary municipal well locations where such wells are authorized to be drilled without filing an application to change the point of diversion (which areal restrictions are shown separately in purple and in cross-hatching on the maps attached to the Change Applications).
- 211. The Chief Engineer finds that the preliminary municipal well locations set out in the Change Applications, including the areal restrictions around the preliminary municipal well locations as shown on the maps attached to the Change Applications, meet the foregoing considerations and findings, are reasonable, and should be contingently approved as provided herein.
- 212. The Chief Engineer finds that the requested changes in points of diversion are reasonable, will not impair existing rights, and relate to the same local source of supply as that to which the R9 Water Rights relate. *See* K.S.A. 82a-708b(a).

IX. Local Source of Supply

- 213. The Chief Engineer finds that the local sources of supply for each of the points of diversion listed in the R9 Water Rights' certificates of appropriation or approved changes, if any, that predate this Master Order, should be and are retained.
- 214. The Chief Engineer finds that regarding future applications that seek to increase the number of points of diversion for municipal use for one or more of the R9 Water Rights, any of such new points of diversion will relate to the same local source of supply as required by K.S.A. 82a-708b as long as they are within the local source of

supply for the points of diversion in the appropriate certificate of appropriation for such R9 Water Right.

- 215. The Chief Engineer finds that a new or replacement municipal well approved pursuant to a future application that seeks to increase the number of points of diversion for municipal use for one or more of the R9 Water Rights will not result in an "additional well" under K.A.R. 5-5-16; provided that the number of wells does not exceed the total number of wells in the relevant certificate of appropriation for such R9 Water Right, and that the proposed well or wells relate to the same local source of supply as to which the original R9 Water Right relates. *See* **Appendix H**: Table 3, columns H and I, for potential future changes allowed.
- 216. The aforementioned findings are intended to and will allow the Cities to file applications that, if otherwise approvable, will change a point of diversion to allow any of the 14 consolidated municipal wells to be divided into more than one point of diversion.

X. Monitoring and Reporting Requirements

- 217. For the future assessment and administration of the R9 Water Rights and to ensure compliance with this Master Order, the Chief Engineer finds that it is necessary to require additional annual water monitoring and reporting by the Cities regarding the R9 Water Rights, beyond what is normally required for annual water use reports under K.S.A. 82a-732.
- 218. Furthermore, the Chief Engineer finds that GMD5's expressed concern for the Cities' monitoring and reporting of water quality, in addition to water quantity, is a valid concern. In response to this concern, the Cities voluntarily amended their monitoring plan for the R9 Ranch to include an appropriate water-quality monitoring component. *See* the Water Level & Water Quality Monitoring Plan for the R9 Ranch, February 2019, attached as **Exhibit 34**. The Chief Engineer finds that such amended plan adequately addresses water quality monitoring concerns.
- 219. Accordingly, the Chief Engineer finds that the Cities should comply with the monitoring and reporting requirements ordered below in Section XX.

ORDER

220. The DEFINITIONS, the GENERAL APPLICABLE LAW, and the MIXED FINDINGS OF FACT AND CONCLUSIONS OF LAW are incorporated in this ORDER section by reference.

221. After careful review of the Change Applications filed by the Cities in anticipation of a water transfer, careful consideration of the comments received from GMD5 and the public as discussed above in Subsection I.C., and pursuant to K.S.A. 82a-708b, K.A.R. 5-5-9 (1994 version), K.A.R. 5-50-2(x), and K.A.R. 5-50-7, the Chief Engineer orders that the Change Applications are hereby contingently approved, as set forth in the various Change Approvals attached as **Exhibits 1–32**, for the reasons and on the terms and conditions set out therein and in this Master Order.

XI. Beneficial Use

- 222. The requested change of the R9 Water Rights from irrigation to municipal use is reasonable and the change is contingently approved as provided herein.
- 223. All water from the Project purchased by industrial users and diverted through the common distribution system will be deemed municipal use.

XII. Quantities for Municipal Use (consumptive use determination)

224. The Chief Engineer approves the Change Applications and thus approves a total of 6,756.8 acre-feet of water for municipal use per calendar year for the combined R9 Water Rights, in the individual yearly quantities set out in Table 1 attached as **Appendix B** and in the various Change Approvals attached as **Exhibits 1–32** and incorporated herein. As provided below and in the various Change Approvals, these authorized quantities are subject to the TYRA Limitation and the Reasonable-Need Limitations.

XIII. Limitations on Quantities for Municipal Use

A. TYRA Limitation

- 225. The authorized quantities of water for municipal use approved in Section XII. above are subject to the TYRA Limitation on the combined R9 Water Rights based on the factors considered in Subsection IV.A. above, including the model results that estimated the long-term yield from the R9 Water Rights.
- 226. Accordingly, the total quantity of water that may be diverted for municipal use from the combined R9 Water Rights may not exceed the TYRA Limitation of 48,000 acre-feet of water during any, each, and every ten consecutive calendar years.
- 227. The TYRA Limitation is imposed for the exclusive benefit of the public as a whole and not for the benefit of any other water right, person, or entity. Because the TYRA Limitation is not for the benefit of any other water right, person, or entity, it does not confer any benefits or create any rights in any third party.

- 228. The TYRA Limitation does not amount to a Limitation on the quantity of water that may be diverted for municipal use from additional sources that might be developed in the future via acquisition and conversion of other water rights, applications for new water appropriation rights, or some form of augmentation from sources outside the current boundaries of the R9 Ranch.
- 229. Pursuant to a City's request, the Chief Engineer may increase the quantity of water that can be diverted under the TYRA Limitation if such a request is in writing, with notice to both DWR and GMD5, and the City demonstrates to the Chief Engineer's reasonable satisfaction that the request (1) is based on a new estimate from a groundwater model, which estimate and model are supported by data and/or methods demonstrated to be comparable or superior to the methods used for the estimate in the model approved by the Chief Engineer in this Master Order; and (2) provides a new estimate of the yield that is larger than estimated in the model approved by the Chief Engineer in this Master Order.
- 230. Prior to deciding whether to approve any such requested increase of the TYRA Limitation, the Chief Engineer shall hold a public hearing or hearings on the specific question of whether the City has demonstrated the above requirements to the Chief Engineer's reasonable satisfaction.

B. Reasonable-Need Limitations

a. Imposition of Reasonable-Need Limitations

- 231. Pursuant to the method provided below in Subsection XIII.B.b., the Reasonable-Need Limitation initially imposed on Hays is as follows: the maximum reasonable annual quantity of water for municipal use by Hays, for all of the R9 Water Rights when combined with all other municipal water rights for which Hays or its immediate vicinity, as well as related areas in the Northeast Quarter (NE/4) of Section 19 and the Northwest Quarter (NW/4) of Section 36, in Township 13 South, Range 18 West, Ellis County, Kansas, is the place of use, is 5,670.23 acre-feet of water.
- 232. Pursuant to the method provided below in Subsection XIII.B.b., the Reasonable-Need Limitation initially imposed on Russell is as follows: the maximum reasonable annual quantity of water for municipal use by Russell, for all of the R9 Water Rights when combined with all other municipal water rights for which Russell or its immediate vicinity is the place of use, is 1,841.3 acre-feet of water.
- 233. The particular calculations for the aforementioned initial Reasonable-Need Limitations are shown on **Appendices D** and **E**, respectively. Per the calculation method set forth below, only municipalities with populations that exceed 500 people in the appropriate Region were considered and are depicted in such appendices.

- 234. Upon a City's providing the Chief Engineer with written notice along with the appropriate supporting documentation referenced below in Subsection XIII.B.b., the Reasonable-Need Limitation for that City will increase any time the method set out below in Subsection XIII.B.b. results in a greater quantity for such City.
- 235. The quantities allocated to the Cities by the Reasonable-Need Limitations can be increased but not decreased.
- 236. Each City is responsible for compliance with its own applicable Reasonable-Need Limitation.

b. Method to Establish Reasonable-Need Limitations

- 237. The Reasonable-Need Limitation for each City will be based on an assumed growth rate of 2% per year for ten years. This ten-year period begins on January 1 following the submission of the appropriate supporting documentation to the Chief Engineer.
- 238. The Reasonable-Need Limitation for each City will be determined as follows:
 - a. The product of:
 - i. the 5-year average daily per capita municipal use by municipalities with populations that exceed 500 people in the appropriate Region (Region Five for Hays and Region Six for Russell) using the most recently published USGS data (or if such data is no longer published by USGS, its substantially equivalent data from DWR) available when the Cities submit the appropriate supporting documentation to the Chief Engineer;
 - ii. 365.25 days;
 - iii. $(1 + 0.02)^{10}$; and
 - iv. the actual or estimated U.S. Census population for the City, as determined by the U.S. Census Bureau.
 - b. Plus each of the following, to the extent not otherwise included in the 5-year average daily per capita municipal use referred to above in subparagraph a.i., and as supported with appropriate documentation to the Chief Engineer's reasonable satisfaction:
 - i. water sold by the City to industrial, stock, and bulk customers;
 - ii. water sold by the City to other public water suppliers;

- iii. other metered water;
- iv. other unmetered water; and
- v. Treatment Losses.

XIV. Summary of Quantities for Municipal Use, and Limitations Thereon

- 239. Given the approvals made and the Limitations imposed in this Master Order, the total quantity of water that may be diverted during any one calendar year from all of the R9 Water Rights combined shall be, effectively, the lowest of:
 - a. 6,756.8 acre-feet of water to be diverted for municipal use;
 - b. the amount for that year that complies with the TYRA Limitation; and
 - c. the combined Reasonable-Need Limitations as determined above in Subsection XIII.B.

XV. Treatment Losses

- 240. The reasonable quantity of water that may be diverted from the R9 Ranch for municipal use must include a reasonable quantity of water for Treatment Losses, if any.
- 241. All water from the R9 Water Rights must be metered at the wellhead, as it leaves the pump station, and as it is delivered to any user. In addition, all Treatment Losses, if any, must be accurately quantified and reported as required by K.S.A. 82a-732.

XVI. Places of Use

242. The authorized places of use for the R9 Water Rights, as contingently changed by this Master Order from irrigation to municipal use, are such places that are described in **Appendix F**.

XVII. Rates of Diversion

- 243. For the reasons discussed above in Sections VII. and VIII., the quantities from multiple R9 Water Rights and multiple wells, which quantities are available after conversion from irrigation to municipal use, are consolidated into 14 consolidated municipal wells (consolidated municipal wells A through N) with approved consolidated rates as set out in Table 3 attached as **Appendix H**.
- 244. Limitations are imposed on the rates of diversion for some of the R9 Water Rights such that when wells from multiple R9 Water Rights are consolidated, the rate of

diversion under the junior priority R9 Water Right(s) is limited when combined with a senior priority R9 Water Right(s), as shown in Table 3, Column G, "Rate Limitation by Well and by Right (GPM)," and as provided in each individual Change Approval; provided, however, and subject to priority of right during any water right administration, each R9 Water Right that is combined into a common point of diversion will be deemed to operate simultaneously at up to the rates set out in Table 2.

245. A future approval of an application to change the point of diversion of an R9 Water Right either will remove or modify, as needed, the reasonable rate Limitation discussed above and shown in Table 3, Column G, "Rate Limitation by Well and by Right (GPM)," and as provided in the particular individual Change Approval, depending on the new reasonable rate for the new consolidated municipal well(s). Provided, however, that an R9 Water Right's rate of diversion that has been reduced as shown in Table 3, Column E, "Rate by Well and by Right (GPM)," should not be restored to the rate of diversion as set forth in the certificate of appropriation for such R9 Water Right (i.e., Table 3, Column B, "Authorized (Certified) Rate per Irrigation Well").

XVIII. Points of Diversion

- 246. As more fully discussed above in Sections VII. and VIII., the 14 preliminary municipal well locations shown in **Exhibit 33**, in Table 1 attached as **Appendix B**, and in the Change Applications, including the areal restrictions (shown in purple and in cross-hatching) around the preliminary municipal well locations as shown on the maps attached to the Change Applications, are reasonable and are approved. The proposed municipal wells A–N are authorized to be drilled within those areas without filing an application to change the point of diversion.
 - 247. The approved well locations comply with the following requirements:
 - a. None of the municipal wells may be moved more than 2,640 feet from the currently authorized points of diversion. *See* K.A.R. 5-25-2a(a).
 - b. All of the municipal wells must be completed in the same local source of supply in which the currently authorized wells were authorized to be completed, as provided below in Section XVII. *See* K.S.A. 82a-708b(a)(3).
 - c. All municipal wells must be more than 1,320 feet from wells that carry an earlier priority except those wells owned by the Cities. *See* K.A.R. 5-25-2(a).
 - d. All municipal wells must be more than 660 feet from all existing domestic wells, except those domestic wells owned by the Cities. *Id.*

e. There are ten existing irrigation wells on the west side of the R9 Ranch that are completed in the Arkansas River alluvium based on the "Alluvial Aquifer" geographic information system layer from the Kansas Data Access & Support Center. Each of the proposed municipal wells is either (a) farther from the center line of the Arkansas River than each of the ten currently authorized irrigation wells completed in the River alluvium that are being consolidated with a proposed municipal well or (b) is less than 10% closer to the center line of the Arkansas River than each of the ten currently authorized irrigation wells completed in the River alluvium that are being consolidated with a proposed municipal well. *See* K.A.R. 5-5-13. Any future changes to a point of diversion of an R9 Water Right must comply with K.A.R. 5-5-13.

XIX.Local Source of Supply

- 248. The local sources of supply for each of the points of diversion listed in the R9 Water Rights' certificates of appropriation or approved changes, if any, that predate this Master Order, are retained so that any point of diversion approved in the future (pursuant to future applications that seek replacement wells, to increase the number of points of diversion for municipal use for one or more of the R9 Water Rights, or both) will be deemed to relate to the same local source of supply, as required by K.S.A. 82a-708b, provided that any such future approved point of diversion is within the same local source of supply as the point(s) of diversion in the appropriate R9 Water Right's certificate of appropriation or approved changes, if any, that predate this Master Order.
- 249. Any new or replacement municipal well approved pursuant to a future application that seeks to increase the number of points of diversion for municipal use for one or more of the R9 Water Rights will not constitute an "additional well" under K.A.R. 5-5-16; provided that the number of wells does not exceed the total number of wells in the relevant certificate of appropriation for such R9 Water Right.

XX. Monitoring and Reporting Requirements

- 250. In addition to providing normal annual water use reports under K.S.A. 82a-732 for each R9 Water right, the Cities also shall submit, no later than March 1 following the end of each calendar year after this Master Order becomes effective as provided in Section XXI below:
 - a. an annual municipal water use report dedicated solely to water use from the R9 Ranch, on the form attached hereto as **Appendix I**, which form DWR may amend from time to time; and
 - b. an annual progress report regarding the R9 Water Rights that:

- i. provides the annual and total diversion amounts for each authorized R9 Water Right point of diversion for the previous 10 years; provides the total diversion amount from all R9 Water Rights for the previous 10 years; and otherwise demonstrates compliance with the TYRA Limitation; and
- ii. demonstrates compliance with the Water Level & Water Quality Monitoring Plan for the R9 Ranch, February 2019, attached as **Exhibit 34**, which plan may not be amended without prior written approval of the Chief Engineer.
- 251. Furthermore, each City shall submit, no later than March 1 following the end of each calendar year, unless extended in writing by the Chief Engineer, a report that demonstrates that City's own compliance with that City's Reasonable-Need Limitation.
- 252. Each City shall provide such other documentation that the Chief Engineer, with sufficient advance notice, may reasonably request of that City so that the Chief Engineer may determine that City's compliance with the conditions herein.

XXI. Effective Date and Expiration Date

- 253. The Cities filed the Change Applications in anticipation of a water transfer pursuant to K.S.A. 82a-1501, *et seq.*, and K.A.R. 5-50-1, *et seq.* Pursuant to K.A.R. 5-50-2(x) and K.A.R. 5-50-7, the terms and conditions of this Master Order (including its incorporated Change Approvals) remain contingent and conditioned upon, and will not become effective unless and until, such time as when both of the following may have occurred:
 - a. the transfer panel issues a Transfer Order approving a transfer of water pursuant to the Kansas Water Transfer Act, K.S.A. 82a-1501, *et seq.*, and the Transfer Order becomes a final, non-appealable order under the KAPA and the KJRA; and
 - b. DWR receives written notice from Hays that Hays has entered into a written construction contract to drill one or more of the 14 proposed municipal wells (excluding test drilling) for the Project, which notice, along with a copy of the contract, Hays must provide to DWR within thirty (30) business days after the contract is fully executed.

50

254. If by December 31, 2029, or any authorized extension thereof granted by the Chief Engineer in writing and for good cause shown, either of the following has occurred, then as of the date of such occurrence, this Master Order (including its incorporated Change Approvals) shall expire and be null and void and of no further

force or effect and the R9 Water Rights shall retain the characteristics set out in their respective certificates of appropriation and approved changes, if any, that predate the issuance of this Master Order:

- a. this Master Order has not become effective under the preceding paragraph; or
- b. the Cities have abandoned the Project by providing the Chief Engineer with a duly authorized Resolution by the Hays City Commission and a duly authorized Resolution by the Russell City Council.

XXII. Petition for Administrative Review

- 255. Any person who is aggrieved by this Master Order may file a petition for administrative review by the Secretary pursuant to K.S.A. 82a-708b, K.S.A. 2016 Supp. 82a-1901, and K.S.A. 77-527. K.S.A. 2016 Supp. 82a-1901 applies because the proceeding regarding this matter began before the 2017 amendments became effective.
- 256. A petition for administrative review by the Secretary must include a statement of its basis as provided in K.S.A. 77-527(c).
- 257. This Master Order and its incorporated Change Approvals will become final orders, without further notice, unless a petition for administrative review by the Secretary pursuant to K.S.A. 82a-708b, K.S.A. 2016 Supp. 82a-1901, and K.S.A. 77-527 is filed within 15 days after the date of service shown on the Certificate of Service.
- 258. Any request for administrative review by the Secretary must be in writing and submitted to the attention of:

Chief Legal Counsel, Kansas Department of Agriculture, 1320 Research Park Drive, Manhattan, Kansas 66502, Fax: (785) 564-6777,

with copies to those shown in the Certificate of Service.

Dated at Manhattan, Kansas, on this 27 day of 7 1000 2019.
Dated at Manhattan, Kansas, on this 27 day of 1000 2019.
DAVID W. BARFIELD. On W. Barfield, P.E. Chief Engineer Division of Water Resources
Schief Engineer
Chief Engineer Chief Engineer Chief Engineer Kansas Department of Agriculture
CPARIMENT OF WARRING Kansas Department of Agriculture
Kansas Department of Agriculture
The state of the s
ACKNOWLEDGMENT
State of Kansas)
) SS
County of Shawnee)

The foregoing MASTER ORDER CONTINGENTLY APPROVING CHANGE APPLICATIONS REGARDING R9 WATER RIGHTS was acknowledged before me on this <u>27</u> day of <u>March</u>, 2019, by David W. Barfield, P.E., Chief Engineer, Division of Water Resources, Kansas Department of Agriculture.

KAREN HUNTER
My Appointment Expires
October 24, 2022

Votary Public

CERTIFICATE OF SERVICE

On this 28 day of ______, 2019, I hereby certify that this MASTER ORDER CONTINGENTLY APPROVING CHANGE APPLICATIONS REGARDING R9 WATER RIGHTS was mailed postage prepaid, first class, U.S. mail to the following:

Toby Dougherty, City Manager

CITY OF HAYS

City Hall, 16th & Main

P.O. Box 490

Hays, KS 67601

David M. Traster

FOULSTON SIEFKIN LLP

1551 N. Waterfront Parkway, Suite 100

Wichita, Kansas 67206-4466

John T. Bird

Todd Powell

GLASSMAN BIRD AND POWELL, LLP

Attn: Attorneys for the City of Hays, Kansas

200 West Thirteenth Street

Hays, KS 67601-0727

Jon Quinday, City Manager

CITY OF RUSSELL

133 W. 8th Street

P.O. Box 112

Russell, KS 67665

Daniel J. Buller

FOULSTON SIEFKIN LLP

9225 Indian Creek Parkway, Suite 600

Overland Park, Kansas 66210

Kenneth L. Cole

WOELK & COLE

4 S. Kansas St.

P.O. Box 431

Russell, KS 67665-0431

Stafford Field Office

Stockton Field Office

Big Bend Groundwater Management District No. 5

Y gra

Appendix A: Legal Description of the R9 Ranch

(Note that the R9 Ranch is visually depicted on the map attached to the Master Order as **Exhibit 33**.)

PARCEL #1

Lots 5, 6 and 7, in Section 36, Township 25 South, Range 20 West of the Sixth Principal Meridian, Edwards County, Kansas, and lying east of the Arkansas River.

PARCEL #2

All of Section 15, Township 26 South, Range 20 West of the Sixth Principal Meridian, Edwards County, Kansas.

PARCEL #3

The Northwest Quarter of Section 14, Township 26 South, Range 20 West of the Sixth Principal Meridian, Edwards County, Kansas.

PARCEL #4

All of Section 11, Township 26 South, Range 20 West of the sixth Principal Meridian, Edwards County, Kansas.

PARCEL #5

Lots 4, 5, 6, and 7 and the Southeast Quarter of the Southwest Quarter and the Southeast Quarter of Section 10, Township 26 South, Range 20 West of the Sixth Principal Meridian, Edwards County, Kansas.

PARCEL #6

Lots 7, 8, 9, and 10 and the East Half of the Southeast Quarter, and the Southwest Quarter of the Southeast Quarter of Section 2, EXCEPT 20 ACRES, more or less, in Section 2 described as follows:

Commencing at the Southeast corner of Section 2, Township 26 South, Range 20 West of the Sixth Principal Meridian, Edwards County, Kansas; thence North 1,914.77 feet; thence West at right angles 2,539.63 feet; thence Northwesterly on an angle of 59 degrees 48'45" a distance of 63.6 feet for a place of beginning; thence in a Northeasterly direction at an angle of 65 degrees a distance of 2,314.63 feet; thence Westerly to the bank of the Arkansas River; thence Southwesterly along the bank of the Arkansas River to the place of beginning.

PARCEL #7

All of Section 1, Township 26 South, Range 20 West of the Sixth Principal Meridian, Edwards County, Kansas.

PARCEL #8

All of Section 32, Township 25 South, Range 19 West of the Sixth Principal Meridian, Edwards County, Kansas.

PARCEL #9

All of Section 31, Township 25 South, Range 19 West of the Sixth Principal Meridian, Edwards County, Kansas; except a 40-acre tract described as: Southwest Quarter of the Southeast Quarter (SW/4 SE/4) of Section 31, Township 25 South, Range 19 West.

PARCEL #10

That part of the West Half of Section 30, Township 25 South, Range 19 West of the Sixth Principal Meridian, Edwards County, Kansas, lying East of the Arkansas River.

PARCEL #11

All of Section 29, Township 25 South, Range 19 West of the Sixth Principal Meridian, Edwards County, Kansas.

PARCEL #12

All of Section 5, Township 26 South, Range 19 West of the Sixth Principal Meridian, Edwards County, Kansas.

PARCEL #13

Lots 1 and 2 and the South half of the North Half and the Southwest Quarter of Section 4, Township 26 South, Range 19 West of the Sixth Principal Meridian, Edwards County, Kansas.

PARCEL #14

The Southwest Quarter and the Southwest Quarter of the Southeast Quarter or Section 33, Township 25 South, Range 19 West of the Sixth Principal Meridian, Edwards County, Kansas.

Appendix B: Table 1

	Table 1 (comprising several pages)									
		(co	omprising sever	al pages)	T					
					Acre Feet					
					Converted					
					from					
					Irrigation to	Acre Feet				
					Municipal	Converted				
					Use by	from	New			
					Water Right	Irrigation	Well			
					(authorized	to	Location			
			Section,		quantity	Municipal	(see			
DWR File	Circle		Township &		after	Use By	Exhibit			
No.	No.	Well Location	Range	Crop	change)	Well	33)			
21,729-D1		NC NW/4	Sec.29-T25S-			86.0	Α			
21,729-D1	o	8 NE/4 SW/4 NW/4	R19W	Alfalfa		86.0	A			
	0		Sec.29-T25S-	Allalla		102.0	Α			
		NE/4 500/4 NVV/4	R19W			102.0	A			
	9	NC NE/4	Sec.29-T25S-	Alfalfa		188.0	Α			
	9	INC INE/4	R19W	Allalla		100.0	Λ			
21,729-D1					376.0					
Totals					370.0					
21,729-D2		NC SW/4	Sec.29-T25S-			74.0	Α			
21,727-02	7	110 311/4	R19W	Alfalfa		74.0	71			
	,	NE/4 SW/4 SW/4	Sec.29-T25S-	7 Mana		114.0	Α			
		110/45/1/45/1/4	R19W			114.0	11			
	10	NC SE/4	Sec.29-T25S-	Alfalfa		188.0	Α			
	10	INC OLIT	R19W	1 mana		100.0	7.1			
21,729-D2					376.0					
Totals					3, 0.0					
21,730	1	NW/4 NE/4 SW/4	Sec.30-T25S- R19W	Alfalfa	176.0	176.0	G			

			Table 1				
		(co	omprising sever	al pages)	T		
			Section,		Acre Feet Converted from Irrigation to Municipal Use by Water Right (authorized quantity	Acre Feet Converted from Irrigation to Municipal	New Well Location (see
DWR File	Circle	T47 11 T	Township &		after	Use By	Exhibit
No. 21,731	No.	Well Location SW/4 SE/4 SW/4	Range Sec.30-T25S- R19W	Crop Alfalfa	change)	Well 80.0	33)
	2	NW/4 NE/4 NW/4	Sec.31-T25S- R19W	Allalla		192.0	G
	3	3 NW/4 NE/4 SW/4 R1	Sec.31-T25S- R19W	Alfalfa		177.0	Н
		NC W side NE/4 SW/4	Sec.31-T25S- R19W	Allalla		126.0	11
	4	SW/4 NW/4 SW/4	Sec.32-T25S- R19W	Alfalfa		87.0	Н
	4	SE/4 NE/4 SE/4	Sec.31-T25S- R19W	Allalla		56.0	1,1
	5	NC NE/4	Sec.31-T25S- R19W	Alfalfa		162.0	Н
21,731 Totals					800.0		
21,732-D1	6	NC NW/4	Sec.32-T25S- R19W	Alfalfa		188.0	В
	11	NC NE/4	Sec.32-T25S- R19W	Alfalfa		165.0	В
21,732-D1 Totals					353.0		
21,732-D2	12	NC S/2	Sec.32-T25S- R19W	Alfalfa	240.0	240.0	В
21,733	13	SW/4 NW/4 SW/4	Sec.33-T25S- R19W	Alfalfa	189.0	189.0	С

			Table 1				
		(cc	omprising sever	al pages)			
DWR File No.	Circle No.	Well Location	Section, Township & Range	Crop	Acre Feet Converted from Irrigation to Municipal Use by Water Right (authorized quantity after change)	Acre Feet Converted from Irrigation to Municipal Use By Well	New Well Location (see Exhibit 33)
21,734	14	Lot 3	Sec.5-T26S- R19W	Alfalfa	2232.80)	290.9	D
	15	NW/4 NE/4 SW/4	Sec.5-T26S- R19W	Corn		170.2	D
	16	NE/4 SW/4 SE/4	Sec.5-T26S- R19W	Corn		121.0	Е
	17	Lot 2	Sec.5-T26S- R19W	Corn		130.2	D
	18	Lot 1	Sec.5-T26S- R19W	Alfalfa		176.8	С
21,734 Totals					889.1		
21,841	8A	NC Lots 1 & 2	Sec.4-T26S- R19W	Alfalfa	195.0	195.0	F
21,842	11A	NC SW/4	Sec.4-T26S- R19W	Alfalfa	195.0	195.0	E
22,325	19	Lot 1	Sec.1-T26S- R20W Sec.1-T26S- R20W	Alfalfa	186.0	186.0	I
22,326	20	Lot 3 (Well A)	Sec.1-T26S- R20W	Corn	188	188	I
		Lot 3 (Well B)	Sec.1-T26S- R20W				
22,327	21	NC NE/4	Sec.1-T26S- R20W	Corn	145.8	145.8	I
		Lot 2	Sec.1-T26S- R20W				
22,329	24	NC SW/4	Sec.1-T26S- R20W	Corn	75.0	75.0	J
22,330	25	NC SE/4	Sec.1-T26S- R20W	Corn	75.0	75.0	J

	Table 1									
		(co	omprising sever	al pages)						
DWR File No.	Circle No.	Well Location	Section, Township & Range	Crop	Acre Feet Converted from Irrigation to Municipal Use by Water Right (authorized quantity after change)	Acre Feet Converted from Irrigation to Municipal Use By Well	New Well Location (see Exhibit 33)			
1101	1101		Sec.1-T26S-	СТОР	(critical ()	77022	- 55)			
22,331	22	NC SW/4 NW/4 Lot 9	R20W Sec.2-T26S- R20W	Alfalfa	180.0	180.0	J			
22,332	23	NC SE/4	Sec.2-T26S- R20W Sec.2-T26S-	Corn	135.0	135.0	J			
		NC E/2 SE/4	R20W							
22,333	39	SE/4 SE/4 SW/4	Sec.2-T26S- R20W	Alfalfa	50.0	50.0	K			
22,334	27	NC NE/4 NC N/2 NE/4	Sec.11-T26S- R20W Sec.11-T26S- R20W	Corn	136.1	136.1	K			
22,335	26	NC NW/4	Sec. 11-T26S- R20W Sec. 11-T26S-	Corn	142.6	142.6	K			
		NC E/2 NW/4	R19W							
22,338	28	Lot 7	Sec.10-T26S- R20W	Corn	116.6	116.6	L			
22,000	20	Lot 7	Sec.10-T26S- R20W	Com	110.0	110.0	L			
22,339	29	Lot 5	Sec.10-T26S- R20W	Corn	118.8	118.8	L			
22,340	31	NW/4 SE/4 SE/4	Sec.10-T26S- R20W	Corn	116.6	116.6	М			
22,341	30	NW/4 NE/4 NW/4	Sec. 15-T26S- R20W	Alfalfa	188.0	188.0	М			
22,342	36	NW/4 SW/4 NW/4	Sec. 14-T26S- R20W	Corn	75.0	75.0	М			
22,343	35	NE/4 SW/4 NE/4	Sec. 15-T26S- R20W	Corn	122.0	122.0	N			

	Table 1 (comprising several pages)									
		(co	omprising sever	al pages)						
					Acre Feet					
					Converted					
					from					
					Irrigation to	Acre Feet				
					Municipal	Converted from	New			
					Use by Water Right	Irrigation	Well			
					(authorized	to	Location			
			Section,		quantity	Municipal	(see			
DWR File	Circle		Township &		after	Use By	Exhibit			
No.	No.	Well Location	Range	Crop	change)	Well	33)			
140.	110.	Well Location	Sec. 15-T26S-	Сгор	charige)	VVCII	55)			
22,345	38	NC SE/4	R20W	Alfalfa	159.0	159.0	N			
22,346	37	SW/4 NE/4 SW/4	Sec. 15-T26S-	Corn	140.4	140.4	N			
22,340	- 37	300/410E/4300/4	R20W	Com	140.4	140.4	11			
27,760	32	NC SW/4	Sec. 11-T26S-	Corn		142.5	L			
			R20W Sec. 11-T26S-							
		NC SE/4	R20W				7.6			
	33	NIE /4 CIAI/4 CE /4	Sec. 11-T26S-	Corn	Corn	Corn		142.6	K	
		NE/4 SW/4 SE/4	R20W							
27,760					285.1					
Totals					20011					
29,816	9A	NC N/2 S/2 NE/4	Sec. 4-T26S- R19W	Alfalfa		90.0	F			
	10A	NC S/2 NW/4	Sec. 4-T26S- R19W	Alfalfa		98.0	E			
29,816					188.0					
Totals					100.0					
30,083	36	NC E/2 W/2 NW/4	Sec. 14-T26S- R20W	Corn	69.7	69.7	M			
30,084	24 & 25	NC S/2	Sec.1-T26S- R20W		75.0	75.0	J			
DWR File No. Total					6,756.8					

Appendix C: K.A.R. 5-5-9 (1994 version)

K.A.R. 5-5-9. Criteria for the approval of an application for a change in the use made of water from irrigation to any other type of beneficial use of water.

- (a) The approval of a change in the use made of water from irrigation to any other type of beneficial use shall not be approved if it will cause the net consumptive use from the local source of water supply to be greater than the net consumptive use from the same local source of water supply by the original irrigation use based on the following criteria:
- (1) The maximum annual quantity of water to be allowed by the change approval shall be the net irrigation requirement (NIR) for the 50% chance rainfall for the county of origin, as set forth in K.A.R. 5-5-12, multiplied by the maximum acreage legally irrigated under the authority of the water right in any one calendar year during the perfection period. For vested rights, the acreage used shall be the maximum acreage irrigated prior to June 28, 1945; or
- (2) if the applicant establishes to the satisfaction of the chief engineer the need for more flexibility in the authorized annual quantity, the application may be approved subject to the following limits.
- (A) The maximum annual quantity of water to be allowed by the change approval shall be the NIR for the 80% chance rainfall for the county of origin, as set forth in K.A.R. 5-5-12, multiplied by the maximum acreage legally irrigated in any one calendar year during the perfection period. For vested rights the acreage used shall be the maximum acreage irrigated prior to June 28, 1945.
- (B) The new type of beneficial use shall be further limited by a five year fixed allocation of water in which the NIR for a 50% chance rainfall for the county of origin, as set forth in K.A.R. 5-5-12, is multiplied by five times the maximum acreage lawfully irrigated in any one calendar year during the perfection period. For vested rights, the acreage used shall be the maximum acreage irrigated prior to June 28, 1945.
- (C) An application for a term permit which will circumvent the five year allocation of water limit shall not be approved by the chief engineer.
- (3) In determining whether the net consumptive use of water will be increased by the proposed change in the use made of water, the applicant shall be given credit by the chief engineer for any return flows from the proposed type of beneficial use which will return to the same local source of supply as the return flows from the originally authorized type of beneficial use as substantiated by the applicant to the satisfaction of the chief engineer by an engineering report or similar type of hydrologic analysis.

- (4) The authorized quantity to be changed to the new type of beneficial use shall never exceed the maximum annual quantity authorized by the water right.
- (5) If a water right which overlaps the authorized place of use of one or more other water rights, either in whole or in part, is being changed to a different type of beneficial use, the total net consumptive use of all water rights after the change is approved shall not exceed the total net consumptive use of all of the rights before the change is approved.
- (6) The approval for a change in the use made of water shall also be limited by that quantity reasonable for the use proposed by the change in the use made of water.
- (b) Upon request of the applicant, the historic net consumptive use actually made during the perfection period, or prior to June 28, 1945 in the case of vested rights, under the water right proposed to be changed shall be considered by the chief engineer, but the burden shall be on the owner to document that historic net consumptive use with an engineering study, or an equivalent documentation and analysis, and demonstrate to the satisfaction of the chief engineer that the analysis submitted by the applicant is a more accurate estimate of the historic net consumptive use than the net consumptive use calculated using the methodology set forth in paragraph (a)(1).
- (c) If the methods set forth in subsection (a) produce an authorized annual quantity of water which appears to be unrealistic and could result in impairment of other water rights, the chief engineer shall make a site-specific net consumptive use analysis to determine the quantity of water which was actually beneficially consumed under the water right. The quantity approved shall be limited to the quantity determined to be reasonable by the chief engineer's analysis. (Authorized by K.S.A. 82a-706a; implementing K.S.A. 1993 Supp. 82a-708b; effective Nov. 28, 1994.)

Appendix D: Calculation of Hays' Reasonable-Need Limitation

The following calculation illustrates the result of the formula in Master Order Subsection XIII.B.b., "Method to Establish Reasonable-Need Limitations," as applied to Hays.

Region 5 Hays,	2012-2021	2022-2031	2032-2041
Kansas	Reasonable Need	Reasonable Need	Reasonable Need
Hays' 2016 U.S. Census			
Bureau Estimated			
Population (Used for the	21,027		
initial Reasonable-Need			
Limitation calculation only.)			
2% growth multiplier for 4			
years (1.02 ⁴) (Used for the	1.0824322		
initial Reasonable-Need	1.0624322		
Limitation calculation only.)			
2% growth multiplier for 10		1.2189944	1.2189944
years (1.02^10)		1,2109944	1,2109944
Hays' Assumed Population			
(Based on 2% growth over		22,760	27,744
10 years.)			
Hays' Estimated End-of-	22,760	27,744	33,820
Decade Population (Starting	(Based on 2%	(Based on 2%	(Based on 2%
point for the Reasonable-	growth over 4	growth over 10	growth over 10
Need Limitation calculation	years for the initial	years.)	years.)
and the starting point for the	Reasonable-Need		
End-of-Decade population	Limitation		
for the next decade.)	calculation only.)		
Region 5 Average per capita			
water use in gallons, 2011-	149.57	149.57	149.57
2015, for Cities with	149.57	149.57	149.57
populations above 500			
Days per year	365.25	365.25	365.25
Gallons	1,243,417,192.6	1,515,718,619.5	1,847,652,539.5
Gallons per Acre-Foot	325,851.4	325,851.4	325,851.4
Acre-Feet	3,815.9	4,651.6	5,670.2

Water sold by the City to industrial, stock, and bulk customers	Quantities in these of	atogories are only ad-	dad to the extent not	
Water sold by the City to other public water suppliers	Quantities in these categories are only added to the extent no otherwise included in the 5-year average daily per capita municipal use. No additional quantities for Hays are			
Other metered water		included at this time.		
Other unmetered water				
Treatment losses				
Calculated Reasonable Need	3,815.90	4,651.56	5,670.23	

Public Water Supplier	2010 Census	Region	2011 GPCD	2012 GPCD	2013 GPCD	2014 GPCD	2015 GPCD	AVG GPCD
Hays	20510	5	99	102	88	81	88	92
Larned	4054	5	225	218	179	171	167	192
Phillipsburg	2581	5	139	168	141	147	177	154
Ellis	2062	5	101	109	75	72	75	86
Plainville	1903	5	149	139	118	110	126	128
Kinsley	1457	5	126	127	123	125	117	124
La Crosse	1342	5	145	159	138	112	106	132
Stockton	1329	5	115	121	114	120	116	117
Victoria	1214	5	110	113	84	58	55	84
Coldwater	828	5	226	235	255	167	177	212
Greensburg	777	5	309	362	269	233	242	283
Haviland	701	5	174	189	134	136	127	152
Logan	589	5	174	197	144	115	144	155
Protection	514	5	196	192	176	164	187	183

Appendix E: Calculation of Russell's Reasonable-Need Limitation

The following calculation illustrates the result of the formula in Master Order Subsection XIII.B.b., "Method to Establish Reasonable-Need Limitations," as applied to Russell. As of the issuance of this Master Order, however, Russell's existing water rights with sources in the Smoky Hill River Basin are subject to a Limitation such that the total water used cannot exceed 1,841.3 acre-feet per calendar year. Accordingly, the Master Order provides that Russell's Reasonable-Need Limitation is 1,841.3 acre-feet of water per calendar year instead of the lower value shown in the table below and that otherwise would apply.

Region 6, Russell, KS	2012-2021 Reasonable Need	2022-2031 Reasonable Need	2032-2041 Reasonable Need
Russell's 2016 Estimated Population (Used for the initial Reasonable-Need Limitation calculation only.)	4,506		
2% growth multiplier for 4 years (1.02^4) (Used for the initial Reasonable-Need Limitation calculation only.)	1.0824322		
2% growth multiplier for 10 years (1.02^10)		1.2189944	1.2189944
Russell's Assumed Population (Based on 2% growth over 10 years.)		4,877	5,945
Russell's Estimated End-of-Decade Population (Starting point for the Reasonable-Need Limitation calculation and the starting point for the End-of-Decade population for the next decade.)	4,877 (Based on 2% growth over 4 years for the initial Reasonable-Need Limitation calculation only.)	5,945 (Based on 2% growth over 10 years.)	7,247 (Based on 2% growth over 10 years.)
Region 6 Average per capita water use in gallons, 2011-2015, for Cities with populations above 500	137.25	137.25	137.25

Days per year	365.25	365.25	365.25				
Gallons	244,508,776	298,054,834	363,327,179				
Gallons per Acre-Foot	325,851.4 325,851.4 325						
Acre-Feet	750.4	914.7	1,115.0				
Water sold by the City to							
industrial, stock, and bulk	700	700	700				
customers							
Water sold by the City to other public water suppliers	otherwise includ	categories are only add ed in the 5-year averag	e daily per capita				
Other metered water	1	er than water sold to in					
Other unmetered water		d above, no additional o	-				
Treatment losses	are included at this time. 1,450.37						
Calculated Reasonable Need							

	2010		2011	2012	2013	2014	2015	AVG
Public Water Supplier	Census	Region	GPCD	GPCD	GPCD	GPCD	GPCD	GPCD
Hutchinson	42,080	6ML	155	153	137	141	137	145
Great Bend	15,995	6ML	122	131	114	114	105	117
Pratt	6,835	6ML	210	224	186	219	228	213
Russell	4,506	6ML	146	149	101	135	137	134
Beloit	3,835	6ML	126	141	124	120	123	127
Lyons	3,739	6ML	253	231	183	159	165	198
Kingman	3,177	6ML	131	138	108	118	100	119
Ellsworth	3,120	6ML	117	128	107	119	125	119
Hoisington	2,706	6ML	113	103	100	89	86	98
South Hutchinson	2,457	6ML	173	165	142	140	152	154
Sterling	2,328	6ML	107	100	91	90	91	96
Anthony	2,269	6ML	139	143	142	121	111	131
Ellinwood	2,131	6ML	125	135	101	91	100	110
Medicine Lodge	2,009	6ML	180	159	152	135	244	174
Smith Center	1,665	6ML	168	181	156	167	134	161
Harper	1,473	6ML	165	147	140	137	121	142
Osborne	1,431	6ML	144	191	141	119	121	143
Buhler	1,327	6ML	143	157	121	122	121	133
Lincoln Center	1,297	6ML	114	113	96	101	94	104
St. John	1,295	6ML	166	150	132	137	115	140
Haven	1,237	6ML	140	124	95	100	102	112

Nickerson	1,070	6ML	84	85	<i>7</i> 5	71	78	79
Stafford	1,042	6ML	151	155	100	106	107	124
Kiowa	1,026	6ML	157	114	182	162	127	148
Downs	900	6ML	149	181	137	132	131	146
Mankato	869	6ML	184	206	170	183	172	183
Wilson	781	6ML	109	112	94	96	101	102
Pretty Prairie	680	6ML	142	126	92	96	97	111
Claflin	645	6ML	158	168	128	114	136	141
Attica	626	6ML	272	249	199	257	253	246
Little River	557	6ML	149	118	95	105	130	119
Macksville	549	6ML	135	137	119	110	112	123

Appendix F:

Authorized Places of Use for the R9 Water Rights, as Contingently Changed by this Master Order from Irrigation to Municipal Use

- 1. the R9 Ranch as described by this Master Order
- 2. the City of Hays, Kansas, and its immediate vicinity as well as related areas in the Northeast Quarter (NE/4) of Section 19 and the Northwest Quarter (NW/4) of Section 36, Township 13 South, Range 18 West, Ellis County, Kansas
 - 3. the City of Russell, Kansas, and its immediate vicinity

Appendix G: Table 2

Table 2								
Consolidated Municipal Well (see Exhibit 33)	Consolidated Quantity (acre-feet)	Consolidated Rate (gallons per minute)						
A	752.0	945						
В	593.0	885						
С	365.8	1360						
D	591.3	1500						
Е	414.0	1270						
F	285.0	1040						
G	368.0	1040						
Н	608.0	765						
I	519.8	805						
J	540.0	700						
K	471.3	700						
L	377.9	950						
M	449.3	950						
N	421.4	1040						
	6,756.8							

Appendix H: Table 3

Table 3 (comprising several pages)									
Α	В	С	D	E	F	G	Н	I	
FILE NO.	AUTHORIZED (CERTIFIED) RATE PER IRRIGATION WELL (GPM)	MUNICIPAL WELL (TABLE 2)	MUNICIPAL WELL RATE (TABLE 2) (GPM)	RATE BY WELL AND BY RIGHT (GPM)	NET RATE REDUCTION BY RIGHT (GPM)	RATE LIMITATION BY WELL AND BY RIGHT (GPM)	POTENTIAL FUTURE CHANGES BY WELL	POTENTIAL FUTURE CHANGES BY RIGHT	
21,729 D1	615 325 275	A A A	945	945		NONE	UP TO 3 WELLS WITH A TOTAL COMBINED RATE OF 945 GPM	UP TO 3 WELLS WITH A TOTAL COMBINED RATE OF 945 GPM	
TOTAL RATE	1,215			945	-270				
21,729 D2	720 360 635	A A A	945	945		945	UP TO 3 WELLS WITH A TOTAL COMBINED RATE OF 945 GPM	UP TO 3 WELLS WITH A TOTAL COMBINED RATE OF 945 GPM	
TOTAL RATE	LIMIT TO 1,685			945	-740				
21,730	795	G	1,040	795		NONE	1 WELL AT 795 GPM	1 WELL AT 795 GPM	
TOTAL RATE	795			795	0				

Table 3 (comprising several pages)									
A	В	С	D (comp	E	F	G	Н	I	
FILE NO.	AUTHORIZED (CERTIFIED) RATE PER IRRIGATION WELL (GPM)	MUNICIPAL WELL (TABLE 2)	MUNICIPAL WELL RATE (TABLE 2) (GPM)	RATE BY WELL AND BY RIGHT (GPM)	NET RATE REDUCTION BY RIGHT (GPM)	RATE LIMITATION BY WELL AND BY RIGHT (GPM)	POTENTIAL FUTURE CHANGES BY WELL	POTENTIAL FUTURE CHANGES BY RIGHT	
	380	Н							
	245	Н					UP TO 5 WELLS		
	525	Н	<i>7</i> 65	765		NONE	WITH A TOTAL COMBINED RATE OF 765 GPM	UP TO 7 WELLS WITH A TOTAL COMBINED	
	735	Н							
21,731	605	Н							
	625	G					UP TO 2 WELLS WITH A TOTAL	RATE OF 1,805 GPM	
	450	G	1,040	1,040		1,040	COMBINED RATE OF 1,040 GPM		
TOTAL RATE	3,565			1,805	-1,760				
	780	В					UP TO 2 WELLS WITH A TOTAL	UP TO 2 WELLS WITH A TOTAL	
21732 D1	715	В	885	885		NONE	COMBINED RATE OF 885 GPM	COMBINED RATE OF 885 GPM	
TOTAL RATE	1,495			885	-610				
21,732 D2	885	В	885	885		885	1 WELL AT 885 GPM	1 WELL AT 885 GPM	
TOTAL RATE	885			885	0				
21,733	915	С	1,360	915		NONE	1 WELL AT 915 GPM	1 WELL AT 915 GPM	
TOTAL RATE	915			915	0				

Table 3 (comprising several pages)								
A	В	С	D	E	F	G	Н	I
FILE NO.	AUTHORIZED (CERTIFIED) RATE PER IRRIGATION WELL (GPM)	MUNICIPAL WELL (TABLE 2)	MUNICIPAL WELL RATE (TABLE 2) (GPM)	RATE BY WELL AND BY RIGHT (GPM)	NET RATE REDUCTION BY RIGHT (GPM)	RATE LIMITATION BY WELL AND BY RIGHT (GPM)	POTENTIAL FUTURE CHANGES BY WELL	POTENTIAL FUTURE CHANGES BY RIGHT
	1,035	E	1,270	1,035		NONE	1 WELL AT 1,035 GPM	
21,734	1,500 1,050 1,250	D D D	1,500	1,500		NONE	UP TO 3 WELLS WITH A TOTAL COMBINED RATE OF 1,500 GPM	UP TO 5 WELLS WITH A TOTAL COMBINED RATE OF 3,470 GPM
	935	С	1,360	935		1,360	1 WELL AT 935 GPM	
TOTAL RATE	LIMIT TO 4,800			3,470	-1,330			
21,841	890	F	1,040	890		NONE	1 WELL AT 890 GPM	1 WELL AT 890 GPM
TOTAL RATE	890			890	0			
21,842	900	E	1,270	900		1,270	1 WELL AT 900 GPM	1 WELL AT 900 GPM
TOTAL RATE	900			900	0			
22,325	805 530	I	805	805		NONE	UP TO 2 WELLS WITH A TOTAL COMBINED RATE OF 805 GPM	UP TO 2 WELLS WITH A TOTAL COMBINED RATE OF 805 GPM
TOTAL RATE	LIMIT TO 1,000			805	-195			
22,326	690 565	I	805	805		805	UP TO 2 WELLS WITH A TOTAL COMBINED RATE OF 805 GPM	UP TO 2 WELLS WITH A TOTAL COMBINED RATE OF 805 GPM
TOTAL RATE	LIMIT TO 1,000			805	-195			

Table 3 (comprising several pages)								
A B C D E F G H I								
FILE NO.	AUTHORIZED (CERTIFIED) RATE PER IRRIGATION WELL (GPM)	MUNICIPAL WELL (TABLE 2)	MUNICIPAL WELL RATE (TABLE 2) (GPM)	RATE BY WELL AND BY RIGHT (GPM)	NET RATE REDUCTION BY RIGHT (GPM)	RATE LIMITATION BY WELL AND BY RIGHT (GPM)	POTENTIAL FUTURE CHANGES BY WELL	POTENTIAL FUTURE CHANGES BY RIGHT
22,327	475 490	Ī	805	805		805	UP TO 2 WELLS WITH A TOTAL COMBINED RATE OF 805 GPM	UP TO 2 WELLS WITH A TOTAL COMBINED RATE OF 805 GPM
TOTAL RATE	LIMIT TO 950			805	-145			
22,329	570	J	700	570		NONE	1 WELL AT 570 GPM	1 WELL AT 570 GPM
TOTAL RATE	570			570	0			
22,330	620	J	700	620		700	1 WELL AT 620 GPM	1 WELL AT 620 GPM
TOTAL RATE	620			620	0			
22,331	640 645	J	700	700		700	UP TO 2 WELLS WITH AT COMBINED RATE OF 700 GPM	UP TO 2 WELLS WITH AT COMBINED RATE OF 700 GPM
TOTAL RATE	LIMIT TO 1,000			700	-300			
22,332	460 655	J	700	700		700	UP TO 2 WELLS WITH AT COMBINED RATE OF 700 GPM	UP TO 2 WELLS WITH AT COMBINED RATE OF 700 GPM
TOTAL RATE	LIMIT TO 980			700	-280			
22,333	520	K	700	520		NONE	1 WELL AT 520 GPM	1 WELL AT 520 GPM
TOTAL RATE	520			520	0			

Table 3 (comprising several pages)								
A	В	С	D	E	F	G	Н	I
FILE NO.	AUTHORIZED (CERTIFIED) RATE PER IRRIGATION WELL (GPM)	MUNICIPAL WELL (TABLE 2)	MUNICIPAL WELL RATE (TABLE 2) (GPM)	RATE BY WELL AND BY RIGHT (GPM)	NET RATE REDUCTION BY RIGHT (GPM)	RATE LIMITATION BY WELL AND BY RIGHT (GPM)	POTENTIAL FUTURE CHANGES BY WELL	POTENTIAL FUTURE CHANGES BY RIGHT
22,334	639 630	K K	700	700		700	UP TO 2 WELLS WITH A COMBINED RATE OF 700 GPM	UP TO 2 WELLS WITH A COMBINED RATE OF 700 GPM
TOTAL RATE	LIMIT TO 890			700	-190			
22,335	22,335 680 K 555 K		700	700		700	UP TO 2 WELLS WITH A COMBINED RATE OF 700 GPM	UP TO 2 WELLS WITH A COMBINED RATE OF 700 GPM
TOTAL RATE	LIMIT TO 1,000			700	-300			
22,338	950 785	L L	950	950		NONE	UP TO 2 WELLS WITH A COMBINED RATE OF 950 GPM	UP TO 2 WELLS WITH A COMBINED RATE OF 950 GPM
TOTAL RATE	LIMIT TO 950			950	0			
22,339	680	L	950	680		950	1 WELL AT 680 GPM	1 WELL AT 680 GPM
TOTAL RATE	680			680	0			
22,340	950	M	950	950		NONE	1 WELL AT 950 GPM	1 WELL AT 950 GPM
TOTAL RATE	950			950	0			
22,341	920	M	950	920		950	1 WELL AT 920 GPM	1 WELL AT 920 GPM
TOTAL RATE	920			920	0			

Table 3 (comprising several pages)								
A	В	С	D	E	F	G	Н	I
FILE NO.	AUTHORIZED (CERTIFIED) RATE PER IRRIGATION WELL (GPM)	MUNICIPAL WELL (TABLE 2)	MUNICIPAL WELL RATE (TABLE 2) (GPM)	RATE BY WELL AND BY RIGHT (GPM)	NET RATE REDUCTION BY RIGHT (GPM)	RATE LIMITATION BY WELL AND BY RIGHT (GPM)	POTENTIAL FUTURE CHANGES BY WELL	POTENTIAL FUTURE CHANGES BY RIGHT
22,342	630	M	950	630		950	1 WELL AT 630 GPM	1 WELL AT 630 GPM
TOTAL RATE	630			630	0			
22,343	810	N	1,040	810		NONE	1 WELL AT 810 GPM	1 WELL AT 810 GPM
TOTAL RATE	810			810	0			
22,345	820	N	1,040	820		1,040	1 WELL AT 820 GPM	1 WELL AT 820 GPM
TOTAL RATE	820			820	0			
22,346	600	N	1,040	600		1,040	1 WELL AT 600 GPM	1 WELL AT 600 GPM
TOTAL RATE	600			600	0			
	670	K	700	670		700	1 WELL AT 670 GPM	UP TO 2 WELLS WITH A
27,760	800	L	950	800		950	1 WELL AT 800 GPM	COMBINED RATE OF 1,470 GPM
TOTAL RATE	1,470			1,470	0			
	750	F	1,040	750		1,040	1 WELL AT 750 GPM	UP TO 2 WELLS WITH A
29,816	800	E	1,270	800		1,270	1 WELL AT 800 GPM	COMBINED RATE OF 1,550 GPM
TOTAL RATE	1,550			1,550	0			

	Table 3 (comprising several pages)									
Α	В	С	D	E	F	G	Н	I		
FILE NO.	AUTHORIZED (CERTIFIED) RATE PER IRRIGATION WELL (GPM)	MUNICIPAL WELL (TABLE 2)	MUNICIPAL WELL RATE (TABLE 2) (GPM)	RATE BY WELL AND BY RIGHT (GPM)	NET RATE REDUCTION BY RIGHT (GPM)	RATE LIMITATION BY WELL AND BY RIGHT (GPM)	POTENTIAL FUTURE CHANGES BY WELL	POTENTIAL FUTURE CHANGES BY RIGHT		
30,083	1,000	M	950	455		950	1 WELL AT 455 GPM	1 WELL AT 455 GPM		
TOTAL RATE	LIMIT TO 1,085, 455 add to 22,342			-545						
30,084	795	J	700	700		700	1 WELL AT 700 GPM	1 WELL AT 700 GPM		
TOTAL RATE	795			700	-95					

Appendix I - R9 Ranch Water Use Report

MUNICIPAL WATER USE REPORT (PUBLIC WATER SUPPLY)

IMPORTANT: YOU MUST REPORT ANNUAL USAGE OR THE <u>REASON</u> FOR NON-USAGE, IN ORDER TO PROTECT YOUR RIGHT TO USE WATER

This is the annual Water Use Report <u>required</u> to retain all Vested or Appropriation Rights. Please begin by reading the instructions for Part A on the reverse side of this page. Also present are instructions for name and address changes, **which include information needed if you have disposed of your interest in any one or more of the water right file numbers listed below.** If you have any questions on how to complete this form, please contact the Water Use Coordinator at (785) 564-6638. Please make a copy of the entire Water Use Report for your records, and return the original report to:

Water Use Coordinator Kansas Department of Agriculture Division of Water Resources 1320 Research Park Drive Manhattan, Kansas 66502

PART A: POINTS OF DIVERSION

			ĺ	Water Meter Data					v	Vell Dat	ta
Water Rig File Numb		ns ion	Beginning Water Meter Reading	Ending Water Meter Reading	Metered Quantity Of Water	U N - H	Hours	Pump Rate (gpm)	Well Depth	Depth to Water	
Check here if	you are purchasing from or selling wate	er to other pub	olic water suppliers and	d report amounts on P	ART B, Columns 2 and	d 3,	and PART	· E.			
				Date:							
					Email:						
				I submit this repo	ort as the best informing the report is a vi	mati iola	ion availa	ible. I ur ate law.	ndersta	nd tha	.t
YEAR PIN F	PERSON ID	FO	CO GMD		Name (P	rinte	ed or Typ	ed)			
					Name	(Siç	gnature)				
				Owner	Τe	enar	nt		Age	nt	

Appendix I - R9 Ranch Water Use Report

WATER USE REPORT MUNICIPAL USE (PUBLIC WATER SUPPLY)

NOTE: If you hold water rights for uses other than municipal, the appropriate Water Use Report(s) will be mailed under separate cover.

INSTRUCTIONS AND DEFINITIONS FOR PART A:

Water Right File Number: The file number that was originally assigned by the Division of Water Resources to the application for permit to appropriate water for beneficial use or the file number that was originally assigned to the order determining and establishing a vested right to continue the beneficial use of water. The point from which water is obtained, be it a well, dam or intake. If no water was used from one or more points of Point of Diversion: diversion, then the reason for non-usage must be given for each of the points of diversion. If an error exists in a legal description, mark through the incorrect portion and enter the correct description Legal Descriptions: immediately above it. The location of each point of diversion is given by a qualifier followed by the section, township, and range. The qualifier is used to describe the specific location of the point of diversion within the section. For example, "NC S2 NW" reads "near the center of the South Half of the Northwest Quarter." The qualifiers may be the number of feet North and number of feet West of the Southeast corner of the section. In some cases, a portion is included on the next line following the term "aka" (also known as). Water Meter Data: If the meter has malfunctioned during the year, please indicate in this space and provide hours pumped and pump rate. If a WATER METER is installed, report this year's BEGINNING METER READING (this is the same as last year's ending Beginning Meter Reading: meter reading), APPLYING ANY MULTIPLICATION FACTOR SHOWN ON THE FACE OF THE METER. If a WATER METER is installed report this year's ENDING METER READING, APPLYING ANY MULTIPLICATION **Ending Meter Reading:** FACTOR SHOWN ON THE FACE OF THE METER. Metered Quantity: If a WATER METER is installed, subtract this year's beginning meter reading from this year's ending meter reading and report the difference, APPLYING ANY MULTIPLICATION FACTOR SHOWN ON THE FACE OF THE METER. Please have the water meter checked to verify its accuracy, if it has not been checked by a qualified person within the past three years. **Meter Unit:** Indicate the unit of measure recorded by your water meter (enter "A" for acre-feet, "Al" for acre-inches or "G" for gallons). **Hours Pumped:** Enter the number of hours the pump was operated during the calendar year. Est. Pump Rate: Enter the average rate of pumping in gallons per minute. Well Data: Well Depth: enter the depth to bottom of well in feet. Depth to Water: enter the depth to water in feet. Date Measured: enter the date of the last depth to water measurement. **INSTRUCTIONS FOR NAME, ADDRESS CHANGES:** Please check your name and address, which is printed on the reverse side of this page in the lower left corner. If it is incorrect or incomplete, make any necessary changes in the space provided below. If you are no longer the person responsible for completing this report for one or more of the water right file numbers listed on the reverse side of this page, please print or type the information requested below. ____ New Correspondent Address Correction Check one: New Owner Water Right File Number(s): Name of New Owner/Title: Address:

IF YOU HAVE ADDITIONAL INFORMATION REGARDING THIS WATER USE REPORT, PROVIDE BELOW OR ATTACH ANOTHER PAGE.

Telephone: (____)

Date of Change:

Month ____

Year ___

Appendix I - R9 Ranch Water Use Report

MUNICIPAL WATER USE REPORT (PUBLIC WATER SUPPLY)

PART B: MONTHLY WATER USE SUMMARY

NOTE: REPORT WATER PUMPED, PURCHASED, AND SOLD FOR THE MONTH OF ACTUAL USE. REPORT ALL AMOUNTS IN UNITS OF 1000 GALLONS.

- The amount of water diverted, by month, from all points of diversion (wells or intakes). If possible, raw water meters should be read at the same time of the month as customer meters. The total amount in this column should equal the total of the amounts reported in PART A. Column 1:
- Column 2: The amount of water diverted to the City of Hays by month,
- Column 3: The amount of water diverted to the City of Russell by month.
- The amount of water sold, by month, to all industrial, pasture, stockwater, feedlot, and bulk water service connections. For rural water districts, include the amount of water sold to farmsteads using at least 200,000 gallons of water per year. Also include metered power plant usage, even if this water is supplied free. Column 4:
- The amount of water sold, by month, to your residential, commercial and institutional customers (include hospitals, schools and prisons) from the supply line between the ranch and Hays and Russell. Column 5:

- The amount of water used, by month, that is metered at individual service connections and supplied free, such as for public service, treatment processes, and connections receiving free water. Please record metered power plant usage with industrial water use in Column 4. Column 6:
- Column 7: The amount of unaccounted for water, by month. The gallons reported in this column are found by adding the numbers in Columns 1 and 2 and subtracting the numbers in Columns 3, 4, 5, and 6. If you do not sell water to your customers, this column simply represents the total amount of water that you diverted or purchased.

Month	Column 1 Raw Water Diverted Under Your Rights (1000 Gallons)	Column 2 Water Diverted to Hays (1000 Gallons)	Column 3 Water Diverted to Russell (1000 Gallons)	Column 4 Water Sold to Your Industrial, Stock, and Bulk Customers (1000 Gallons)	Column 5 Water Sold to Your Residential and Commercial Customers (1000 Gallons)	Column 6 Metered Water Provided Free (1000 Gallons)	Column 7 Unaccounted For Water (See Above Explanation) (1000 Gallons)
Jan.							
Feb.							
Mar.							
Apr.							
May							
June							
July							
Aug.							
Sept.							
Oct.							
Nov.							
Dec.							
Total							

PART C: POPULATION, SERVICE CONNECTIONS, AND WATER RATES

1.	Population served:		Estimate the number of persons served directly by your distribution system (Columns 5, 6, and 7).					
2.	Number of ACTIVE wa	ater service connections as of Dece	ember 31:					
	a	_ Residential	c	_ Industrial	e	Other (specify)		
	b	_ Commercial/Institutional	d	_ Pasture/Stockwater/Feedlot	f	_ Total ACTIVE Service Connection		
3	If you are a city, how m	nany of the active residential water	service connections sho	own in 2a are located outside of v	our city limits			

Appendix I - R9 Ranch Water Use Report MUNICIPAL WATER USE REPORT (PUBLIC WATER SUPPLY)

PART D: WASTEWATER DISCHARGE

Check one:				
☐ No wastewater treatment	☐ Pond or lagoon	☐ Wastewater treatment facility	☐ Other facility treats wastewater	
f lagoon or treatment facility discharges to	a stream, complete the follow	ving:		
Amount of Discharge, in 1,000 gallons:				
Does the above amount include rainwater:	☐ Yes ☐ No			
Name of stream receiving discharge:				
PART E: WATER SOLD TO OR PURCH	ASED FROM OTHER ENTITI	ES (Report all amounts in units of 1000	gallons)	
	s. Copy this form as needed	to completely report sold and purchased v	ased from the Kansas Water Office should als water. The total amount of water purchased e	
Name:		Name:		
County:		County:	_	
	Sold To P	urchased From	Sold To	Purchased From
Jan.		Jan.		
Feb.		Feb.		
Mar.		 Mar.		
Apr.		Apr.		
May		 May		
June		June		
July		 July		
Aug.		 Aug.		
Sept.		Sept.		
Oct.		Oct.		
Nov.		Nov.		
Dec.				
Total				
				
Name:		Name:		
County:		County:		
	Sold ToP	urchased From	Sold To	Purchased From
Jan.		Jan.		
Feb.		Feb.		
Mar.		Mar.		
Apr.		Apr.		
May		May		
June		June		
July		July		
Aug.		Aug.		
Sept.		Sept.		
Oct.		Oct.		
Nov.		Nov.		
Dec.		Dec.		
Total		Total		

KANSAS DEPARTMENT OF AGRICULTURE Mike Beam, Acting Secretary of Agriculture

DIVISION OF WATER RESOURCES David W. Barfield, Chief Engineer

APPROVAL OF APPLICATION TO CHANGE THE PLACE OF USE, THE POINT OF DIVERSION AND THE USE MADE OF THE WATER UNDER AN EXISTING WATER RIGHT

WATER RIGHT FILE NO. 21,729-D1

The Chief Engineer, Division of Water Resources, Kansas Department of Agriculture, after due consideration of the written Application for Approval to Change the Place of Use, the Point of Diversion or the Use Made of the Water Under an Existing Water Right, submitted by Toby Dougherty, City Manager, on behalf of the City of Hays, 1507 Main Street, Hays, Kansas 67601, and by Jon Quinday, City Manager, on behalf of the City of Russell, 133 W. 8th Street, Russell, Kansas 67665, and received in this office on June 26, 2015, as amended (the "Change Application"), for approval of changes in the location of the place of use, the point of diversion, and the use made of water under the Certificate of Appropriation issued on June 5, 1987 (the "Certificate"), pursuant to the application for permit to appropriate water for beneficial use regarding the above-mentioned Water Right, File No. 21,729-D1 (the "Water Right"), as modified and amended by the Order of the Chief Engineer dated January 17, 2018, dividing Water Right, File No. 21,729, into File Nos. 21,729-D1 and 21,729-D2 (the "Division Order"), finds that the changes requested in the Change Application are reasonable and will not impair existing rights, that such changes relate to the same local source of supply, and that the Change Application should be and is hereby approved pursuant to K.S.A. 82a-708b and as provided herein.

This approval order (the "Change Approval") is attached as an exhibit to, is incorporated in, and is subject to the terms of that certain Master Order Contingently Approving Change Applications Regarding R9 Water Rights (the "Master Order"), issued by the Chief Engineer concurrently with this Change Approval. The effective date of the changes approved herein for the Water Right shall be as provided in the Master Order. Upon effectiveness as provided in the Master Order:

1. The authorized use made of water for the Water Right shall be:

Municipal Use,

and the authorized locations of the places of use shall be those that are specifically described in **Appendix F** to the Master Order,

and the location of the point of diversion for the Water Right shall be authorized from one (1) well located as follows:

one (1) well (Well A) located in the Northeast Quarter of the Northeast Quarter of the Southwest Quarter (NE¼NE¼SW¼) of Section 29, more particularly described as being near a point 2,259 feet North and 2,705 feet West of the Southeast corner of said section, Township 25 South, Range 19 West, Edwards County, Kansas, in a quantity not to exceed 122.520 million gallons (376 acre-feet) of groundwater per calendar year at a diversion rate not in excess of 945 gallons per minute (2.11 c.f.s.),

File No. 21,729-D1 Page No. 2

to be completed within the mapped boundaries as shown on the maps marked Exhibits T and U accompanying the Change Application, and pursuant to the Master Order.

- 2. Due to the aforementioned changes, the Water Right shall be reduced to a total authorized rate of diversion not to exceed 945 gallons per minute (2.11 c.f.s.).
- 3. The following additional conditions of this Change Approval also shall apply to this Water Right:
 - a. Installation of the works for diversion of water shall be completed on or before December 31, 2029, or within any authorized extension of time granted by the Chief Engineer for good cause shown. The Water Right owner shall notify the Chief Engineer when construction of the diversion works has been completed.
 - b. All wells with a diversion rate of 100 gallons per minute or more drilled under the authority of this Change Approval shall have a tube or other device installed in a manner acceptable to, and in accordance with, specifications adopted by the Chief Engineer. This tube or device shall be suitable for making water level measurements and shall be maintained in a condition satisfactory to the Chief Engineer.
 - c. The Water Right owner shall submit to the Chief Engineer a copy of the well log required by the Kansas Department of Health and Environment under the authority of K.S.A. 82a-1212, currently form WWC-5, within 30 days following the drilling of the well at the location authorized herein.
 - d. All diversion works into which any type of chemical or other foreign substance will be injected into the water pumped from the diversion works shall be equipped with an in-line, automatic, quick-closing check valve capable of preventing pollution of the source of the water supply. The type of valve installed shall meet specifications adopted by the Chief Engineer and shall be maintained in an operating condition satisfactory to the Chief Engineer.
 - e. Prior to the use of water, the Water Right owner shall properly install an acceptable water meter on the diversion works authorized for this Water Right, in strict accordance with K.A.R. 5-1-4 through 5-1-12. The Water Right owner shall notify the Chief Engineer when installation of the water meter has been completed. The Water Right owner shall maintain the water meter in an operating condition satisfactory to the Chief Engineer at all times during diversion of water and shall maintain records from which the total quantity of water diverted may be determined. The Water Right owner shall also annually report to the Chief Engineer the reading of said water meter and the total quantity of water diverted. Such records shall be furnished to the Chief Engineer by March 1 following the end of each calendar year.
- 4. Further, the following Limitations (as that term is defined in the Master Order) shall apply to this Water Right, for which Limitations the Chief Engineer specifically retains jurisdiction and authority to review and modify, as provided in the Master Order:

File No. 21,729-D1 Page No. 3

As provided in the Master Order, the authorized quantity of water for municipal use under this Water Right is subject to a Limitation such that when this Water Right is combined with Water Right, File Nos. 21,729-D2; 21,730; 21,731; 21,732-D1; 21,732-D2; 21,733; 21,734; 21,841; 21,842; 22,325; 22,326; 22,327; 22,329; 22,330; 22,331; 22,332; 22,333; 22,334; 22,335; 22,338; 22,339; 22,339; 22,341; 22,342; 22,343; 22,345; 22,346; 27,760; 29,816; 30,083; and 30,084 the water used shall not exceed a rolling ten-year aggregate Limitation of 15,640.848 million gallons (48,000 acre-feet) during any, each, and every ten (10) consecutive calendar years (the "Ten-Year, Rolling Aggregate Limitation" as defined in the Master Order) at the places of use authorized herein.

As provided in the Master Order, the authorized quantity of water for municipal use under this Water Right is subject to a Limitation such that when this Water Right is combined with Vested Right, File No. RS 008; and Water Right, File Nos. 206; 1,267; 1,861; 17,586; and 17,587 the water used shall not exceed 600.000 million gallons (1,841.3 acre-feet) per calendar year (the "Reasonable-Need Limitation" for the City of Russell, as such term is defined and calculated in the Master Order).

- 5. In all other respects, the Certificate, as modified and amended by the aforementioned orders, including the Master Order, remains as issued.
- 6. This Change Approval is contingent and conditioned upon the terms of the Master Order and will not become effective unless and until such time as the Master Order becomes effective.
- 7. Any person who is aggrieved by this Change Approval may file a petition for administrative review by the Secretary pursuant to K.S.A. 82a-708b, K.S.A. 2016 Supp. 82a-1901, and K.S.A. 77-527. K.S.A. 2016 Supp. 82a-1901 applies because the proceeding regarding this matter began before the 2017 amendments became effective. Any petition for administrative review by the Secretary must include a statement of its basis as provided in K.S.A. 77-527(c). This Change Approval will become a final order, without further notice, unless a petition for administrative review by the Secretary pursuant to K.S.A. 82a-708b, K.S.A. 2016 Supp. 82a-1901, and K.S.A. 77-527 is filed within 15 days after the date of service shown on the Certificate of Service. Any request for administrative review by the Secretary must be in writing and submitted to the attention of:

Chief Legal Counsel, Kansas Department of Agriculture, 1320 Research Park Drive, Manhattan, Kansas 66502, Fax: (785) 564-6777,

with copies to those shown in the Certificate of Service.

Dated at Manhattan, Kansas, this 27th day of March, 2019.

County of Riley

Dated at Manhattan, Kansas, this 27th day of March, 2019.

Dated at Manhattan, Kansas, this 27th day of March, 2019.

Dated at Manhattan, Kansas, this 27th day of March, 2019.

Dated at Manhattan, Kansas, this 27th day of March, 2019.

David W. Barfield, P.E. Chief Engineer

Chief Engineer

Division of Water Resources

State of Kansas

Operation of March, 2019.

The foregoing instrument was acknowledged before me this 27th day of March , 2019, by David W. Barfield, P.E., Chief Engineer, Division of Water Resources, Kansas Department of Agriculture.

KAREN HUNTER
My Appointment Expires
October 24, 2022

Notary Public

CERTIFICATE OF SERVICE

Toby Dougherty, City Manager CITY OF HAYS City Hall, 16th & Main P.O. Box 490 Hays, KS 67601

With photocopies to:

Jon Quinday, City Manager CITY OF RUSSELL 133 W. 8th Street P.O. Box 112 Russell, KS 67665

David M. Traster FOULSTON SIEFKIN LLP 1551 N. Waterfront Parkway, Suite 100 Wichita, Kansas 67206-4466

Daniel J. Buller FOULSTON SIEFKIN LLP 9225 Indian Creek Parkway, Suite 600 Overland Park, Kansas 66210

John T. Bird Todd Powell GLASSMAN BIRD AND POWELL, LLP Attention: Attorneys for the City of Hays, Kansas 200 West Thirteenth Street Hays, KS 67601-0727

Kenneth L. Cole WOELK & COLE 4 S. Kansas St. P.O. Box 431 Russell, KS 67665-0431

Stafford Field Office Stockton Field Office Big Bend Groundwater Management District No. 5

> Jaren Gudr KDA Staff

KANSAS DEPARTMENT OF AGRICULTURE

Mike Beam, Acting Secretary of Agriculture

DIVISION OF WATER RESOURCESDavid W. Barfield, Chief Engineer

APPROVAL OF APPLICATION TO CHANGE THE PLACE OF USE, THE POINT OF DIVERSION AND THE USE MADE OF THE WATER UNDER AN EXISTING WATER RIGHT

WATER RIGHT FILE NO. 21,729-D2

The Chief Engineer, Division of Water Resources, Kansas Department of Agriculture, after due consideration of the written Application for Approval to Change the Place of Use, the Point of Diversion or the Use Made of the Water Under an Existing Water Right, submitted by Toby Dougherty, City Manager, on behalf of the City of Hays, 1507 Main Street, Hays, Kansas 67601, and by Jon Quinday, City Manager, on behalf of the City of Russell, 133 W. 8th Street, Russell, Kansas 67665, and received in this office on April 27, 2018, (the "Change Application"), for approval of changes in the location of the place of use, the point of diversion, and the use made of water under the Certificate of Appropriation issued on June 5, 1987 (the "Certificate"), pursuant to the application for permit to appropriate water for beneficial use regarding the above-mentioned Water Right, File No. 21,729-D2 (the "Water Right"), as modified and amended by the Order of the Chief Engineer dated January 17, 2018, dividing Water Right, File No. 21,729, into File Nos. 21,729-D1 and 21,729-D2 (the "Division Order"), finds that the changes requested in the Change Application are reasonable and will not impair existing rights, that such changes relate to the same local source of supply, and that the Change Application should be and is hereby approved pursuant to K.S.A. 82a-708b and as provided herein.

This approval order (the "Change Approval") is attached as an exhibit to, is incorporated in, and is subject to the terms of that certain Master Order Contingently Approving Change Applications Regarding R9 Water Rights (the "Master Order"), issued by the Chief Engineer concurrently with this Change Approval. The effective date of the changes approved herein for the Water Right shall be as provided in the Master Order. Upon effectiveness as provided in the Master Order:

1. The authorized use made of water for the Water Right shall be:

Municipal Use,

and the authorized locations of the places of use shall be those that are specifically described in **Appendix F** to the Master Order,

and the location of the point of diversion for the Water Right shall be authorized from one (1) well located as follows:

one (1) well (Well A) located in the Northeast Quarter of the Northeast Quarter of the Southwest Quarter (NE¼NE¼SW¼) of Section 29, more particularly described as being near a point 2,259 feet North and 2,705 feet West of the Southeast corner of said section, Township 25 South, Range 19 West, Edwards County, Kansas, in a quantity not to exceed 122.520 million gallons (376 acre-feet) of groundwater per calendar year at a diversion rate not in excess of 945 gallons per minute (2.11 c.f.s.),

File No. 21,729-D2 Page No. 2

to be completed within the mapped boundaries as shown on the maps marked Exhibits M and N accompanying the Change Application, and pursuant to the Master Order.

- 2. Due to the aforementioned changes, the Water Right shall be reduced to a total authorized rate of diversion not to exceed 945 gallons per minute (2.11 c.f.s.).
- 3. Due to the aforementioned changes, this Change Approval removes the following Limitations (as that term is defined in the Master Order), on the rate of diversion for the Water Right, which Limitations are set forth in the Division Order as follows:

This appropriation right is further limited to a diversion rate which when the well (a.k.a. Well 7A) located near the center of the Southwest Quarter (SW¼) of Section 29, more particularly described as being near a point 1,416 feet North and 4,000 feet West of the Southeast corner of said section, is further limited to that which when combined with the well (a.k.a. Well 7B) located in the Northeast Quarter of the Southwest Quarter of the Southwest Quarter (NE¼SW¼SW¼) of Section 29, more particularly described as being near a point 1,043 feet North and 4,370 feet West of the Southeast corner of said section, both in Township 25 South, Range 19 West, Edwards County, Kansas, will provide a diversion rate not in excess of 700 gallons per minute (1.56 c.f.s.) when the wells operate simultaneously, and

That this appropriation is further limited to a diversion rate which when all wells operate simultaneously will provide a diversion rate not in excess of 1,685 gallons per minute (3.75 c.f.s.) for irrigation use on the property described herein.

- 4. The following additional conditions of this Change Approval also shall apply to this Water Right:
 - a. Installation of the works for diversion of water shall be completed on or before December 31, 2029, or within any authorized extension of time granted by the Chief Engineer for good cause shown. The Water Right owner shall notify the Chief Engineer when construction of the diversion works has been completed.
 - b. All wells with a diversion rate of 100 gallons per minute or more drilled under the authority of this Change Approval shall have a tube or other device installed in a manner acceptable to, and in accordance with, specifications adopted by the Chief Engineer. This tube or device shall be suitable for making water level measurements and shall be maintained in a condition satisfactory to the Chief Engineer.
 - c. The Water Right owner shall submit to the Chief Engineer a copy of the well log required by the Kansas Department of Health and Environment under the authority of K.S.A. 82a-1212, currently form WWC-5, within 30 days following the drilling of the well at the location authorized herein.
 - d. All diversion works into which any type of chemical or other foreign substance will be injected into the water pumped from the diversion works shall be equipped with an in-line, automatic, quick-closing check valve capable of preventing pollution of the source of the water supply. The type of valve installed shall meet specifications adopted by the Chief Engineer and shall be maintained in an operating condition satisfactory to the Chief Engineer.

File No. 21,729-D2 Page No. 3

e. Prior to the use of water, the Water Right owner shall properly install an acceptable water meter on the diversion works authorized for this Water Right, in strict accordance with K.A.R. 5-1-4 through 5-1-12. The Water Right owner shall notify the Chief Engineer when installation of the water meter has been completed. The Water Right owner shall maintain the water meter in an operating condition satisfactory to the Chief Engineer at all times during diversion of water and shall maintain records from which the total quantity of water diverted may be determined. The Water Right owner shall also annually report to the Chief Engineer the reading of said water meter and the total quantity of water diverted. Such records shall be furnished to the Chief Engineer by March 1 following the end of each calendar year.

5. Further, the following Limitations shall apply to this Water Right, for which Limitations the Chief Engineer specifically retains jurisdiction and authority to review and modify, as provided in the Master Order:

, W

As provided in the Master Order, this Water Right is subject to a Limitation such that when this Water Right is combined with Water Right, File No. 21,729-D1, the total rate of diversion shall not exceed 945 gallons per minute (2.11 c.f.s.) for municipal use from the point of diversion authorized herein.

As provided in the Master Order, the authorized quantity of water for municipal use under this Water Right is subject to a Limitation such that when this Water Right is combined with Water Right, File Nos. 21,729-D1; 21,730; 21,731; 21,732-D1; 21,732-D2; 21,733; 21,734; 21,841; 21,842; 22,325; 22,326; 22,327; 22,329; 22,330; 22,331; 22,332; 22,333; 22,334; 22,335; 22,338; 22,339; 22,340; 22,341; 22,342; 22,343; 22,345; 22,346; 27,760; 29,816; 30,083; and 30,084 the water used shall not exceed a rolling ten-year aggregate Limitation of 15,640.848 million gallons (48,000 acre-feet) during any, each, and every ten (10) consecutive calendar years (the "Ten-Year Rolling Aggregate Limitation" as defined in the Master Order) at the places of use authorized herein.

As provided in the Master Order, the authorized quantity of water for municipal use under this Water Right is subject to a Limitation such that when this Water Right is combined with Vested Right, File No. RS 008; and Water Right, File Nos. 206; 1,267; 1,861; 17,586; 17,587; and 21,729-D1 the water used shall not exceed 600.000 million gallons (1,841.3 acre-feet) per calendar year (the "Reasonable-Need Limitation" for the City of Russell, as such term is defined and calculated in the Master Order).

- 6. In all other respects, the Certificate, as modified and amended by the aforementioned orders, including the Master Order, remains as issued.
- 7. This Change Approval is contingent and conditioned upon the terms of the Master Order and will not become effective unless and until such time as the Master Order becomes effective.
- 8. Any person who is aggrieved by this Change Approval may file a petition for administrative review by the Secretary pursuant to K.S.A. 82a-708b, K.S.A. 2016 Supp. 82a-1901, and K.S.A. 77-527. K.S.A. 2016 Supp. 82a-1901 applies because the proceeding regarding this matter began before the 2017 amendments became effective. Any petition for administrative review by the Secretary must include a statement of its basis as provided in K.S.A. 77-527(c). This Change Approval will become a final order, without further notice, unless a petition for administrative review by the Secretary pursuant to K.S.A. 82a-708b, K.S.A. 2016 Supp. 82a-1901, and K.S.A. 77-527 is filed within 15 days after the date of service shown on the Certificate of Service. Any request for administrative review by the Secretary must be in writing and submitted to the attention of:

Chief Legal Counsel, Kansas Department of Agriculture, 1320 Research Park Drive, Manhattan, Kansas 66502, Fax: (785) 564-6777,

with copies to those shown in the Certificate of Service.

Dated at Manhattan, Kansas, this 27th day of March, 2019

David W. Barfield, P.E.
Chief Engineer
Division of Water Resources
Kansas Department of Agriculture

State of Kansas

SS

County of Riley

The foregoing instrument was acknowledged before me this 27th day of March, 2019, by David W. Barfield, P.E., Chief Engineer, Division of Water Resources, Kansas Department of Agriculture.

KAREN HUNTER
My Appointment Expires
PUBLIC
October 24, 2022
Notary Public

CERTIFICATE OF SERVICE

On this & day of \(\omega_{\infty} \omega_{\infty} \), 2019, I hereby certify that the attached original Approval of Application to Change the Place of Use, the Point of Diversion and the Use Made of the Water Under an Existing Water Right, Water Right, File No. 21,729-D2, dated \(\omega_{\infty} \o

Toby Dougherty, City Manager CITY OF HAYS City Hall, 16th & Main P.O. Box 490 Hays, KS 67601

With photocopies to:

Jon Quinday, City Manager CITY OF RUSSELL 133 W. 8th Street P.O. Box 112 Russell, KS 67665

David M. Traster FOULSTON SIEFKIN LLP 1551 N. Waterfront Parkway, Suite 100 Wichita, Kansas 67206-4466

Daniel J. Buller FOULSTON SIEFKIN LLP 9225 Indian Creek Parkway, Suite 600 Overland Park, Kansas 66210

John T. Bird Todd Powell GLASSMAN BIRD AND POWELL, LLP Attention: Attorneys for the City of Hays, Kansas 200 West Thirteenth Street Hays, KS 67601-0727

Kenneth L. Cole WOELK & COLE 4 S. Kansas St. P.O. Box 431 Russell, KS 67665-0431

Stafford Field Office Stockton Field Office Big Bend Groundwater Management District No. 5

KDA Staff

KANSAS DEPARTMENT OF AGRICULTURE Mike Beam, Acting Secretary of Agriculture

DIVISION OF WATER RESOURCESDavid W. Barfield, Chief Engineer

APPROVAL OF APPLICATION TO CHANGE THE PLACE OF USE, THE POINT OF DIVERSION AND THE USE MADE OF THE WATER UNDER AN EXISTING WATER RIGHT

WATER RIGHT FILE NO. 21,730

The Chief Engineer, Division of Water Resources, Kansas Department of Agriculture, after due consideration of the written Application for Approval to Change the Place of Use, the Point of Diversion or the Use Made of the Water Under an Existing Water Right, submitted by Toby Dougherty, City Manager, on behalf of the City of Hays, 1507 Main Street, Hays, Kansas 67601, and by Jon Quinday, City Manager, on behalf of the City of Russell, 133 W. 8th Street, Russell, Kansas 67665, and received in this office on June 26, 2015, as amended (the "Change Application"), for approval of changes in the location of the place of use, the point of diversion, and the use made of water under the Certificate of Appropriation issued on August 31, 1987 (the "Certificate"), pursuant to the application for permit to appropriate water for beneficial use regarding the above-mentioned Water Right, File No. 21,730 (the "Water Right"), finds that the changes requested in the Change Application are reasonable and will not impair existing rights, that such changes relate to the same local source of supply, and that the Change Application should be and is hereby approved pursuant to K.S.A. 82a-708b and as provided herein.

This approval order (the "Change Approval") is attached as an exhibit to, is incorporated in, and is subject to the terms of that certain Master Order Contingently Approving Change Applications Regarding R9 Water Rights (the "Master Order"), issued by the Chief Engineer concurrently with this Change Approval. The effective date of the changes approved herein for the Water Right shall be as provided in the Master Order. Upon effectiveness as provided in the Master Order:

1. The authorized use made of water for the Water Right shall be:

Municipal Use.

and the authorized locations of the places of use shall be those that are specifically described in **Appendix F** to the Master Order,

and the location of the point of diversion for the Water Right shall be authorized from one (1) well located as follows:

one (1) well (Well G) located in the Northwest Quarter of the Northeast Quarter of the Southwest Quarter (NW½NE½SW½) of Section 30, more particularly described as being near a point 2,282 feet North and 3,870 feet West of the Southeast corner of said section, in a quantity not to exceed 57.350 million gallons (176 acre-feet) of groundwater per calendar year at a diversion rate not in excess of 795 gallons per minute (1.77 c.f.s.), Township 25 South, Range 19 West, Edwards County, Kansas,

to be completed within the mapped boundaries as shown on the maps marked Exhibits P, and Q accompanying the Change Application, and pursuant to the Master Order.

File No. 21,730 Page No. 2

2. The following additional conditions of this Change Approval also shall apply to this Water Right:

- a. Installation of the works for diversion of water shall be completed on or before December 31, 2029, or within any authorized extension of time granted by the Chief Engineer for good cause shown. The Water Right owner shall notify the Chief Engineer when construction of the diversion works has been completed.
- b. All wells with a diversion rate of 100 gallons per minute or more drilled under the authority of this Change Approval shall have a tube or other device installed in a manner acceptable to, and in accordance with, specifications adopted by the Chief Engineer. This tube or device shall be suitable for making water level measurements and shall be maintained in a condition satisfactory to the Chief Engineer.
- c. The Water Right owner shall submit to the Chief Engineer a copy of the well log required by the Kansas Department of Health and Environment under the authority of K.S.A. 82a-1212, currently form WWC-5, within 30 days following the drilling of the well at the location authorized herein.
- d. All diversion works into which any type of chemical or other foreign substance will be injected into the water pumped from the diversion works shall be equipped with an in-line, automatic, quick-closing check valve capable of preventing pollution of the source of the water supply. The type of valve installed shall meet specifications adopted by the Chief Engineer and shall be maintained in an operating condition satisfactory to the Chief Engineer.
- e. Prior to the use of water, the Water Right owner shall properly install an acceptable water meter on the diversion works authorized for this Water Right, in strict accordance with K.A.R. 5-1-4 through 5-1-12. The Water Right owner shall notify the Chief Engineer when installation of the water meter has been completed. The Water Right owner shall maintain the water meter in an operating condition satisfactory to the Chief Engineer at all times during diversion of water and shall maintain records from which the total quantity of water diverted may be determined. The Water Right owner shall also annually report to the Chief Engineer the reading of said water meter and the total quantity of water diverted. Such records shall be furnished to the Chief Engineer by March 1 following the end of each calendar year.
- 3. Further, the following Limitations (as that term is defined in the Master Order) shall apply to this Water Right, for which Limitations the Chief Engineer specifically retains jurisdiction and authority to review and modify, as provided in the Master Order:

As provided in the Master Order, the authorized quantity of water for municipal use under this Water Right is subject to a Limitation such that when this Water Right is combined with Water Right, File Nos.: 21,729-D1; 21,729-D2; 21,731; 21,732-D1; 21,732-D2; 21,733; 21,734; 21,841; 21,842; 22,325; 22,326; 22,327; 22,329; 22,330; 22,331; 22,332; 22,333; 22,334; 22,335; 22,338; 22,339; 22,340; 22,341; 22,342; 22,343; 22,345; 22,346; 27,760; 29,816; 30,083; and 30,084 the water used shall not exceed a rolling ten-year aggregate Limitation of 15,640.848 million gallons (48,000 acre-feet) during any, each, and every ten (10) consecutive calendar years (the "Ten-Year Rolling Aggregate Limitation" as defined in the Master Order) at the places of use authorized herein.

File No. 21,730 Page No. 3

As provided in the Master Order, the authorized quantity of water for municipal use under this Water Right is subject to a Limitation such that when this Water Right is combined with Vested Right, File No. RS 008; and Water Right, File Nos. 206; 1,267; 1,861; 17,586; 17,587; 21,729-D1; and 21,729-D2 the water used shall not exceed 600.000 million gallons (1,841.3 acre-feet) per calendar year (the "Reasonable-Need Limitation" for the City of Russell, as such term is defined and calculated in the Master Order).

- 4. In all other respects, the Certificate, as modified and amended by the aforementioned orders, including the Master Order, remains as issued.
- 5. This Change Approval is contingent and conditioned upon the terms of the Master Order and will not become effective unless and until such time as the Master Order becomes effective.
- 6. Any person who is aggrieved by this Change Approval may file a petition for administrative review by the Secretary pursuant to K.S.A. 82a-708b, K.S.A. 2016 Supp. 82a-1901, and K.S.A. 77-527. K.S.A. 2016 Supp. 82a-1901 applies because the proceeding regarding this matter began before the 2017 amendments became effective. Any petition for administrative review by the Secretary must include a statement of its basis as provided in K.S.A. 77-527(c). This Change Approval will become a final order, without further notice, unless a petition for administrative review by the Secretary pursuant to K.S.A. 82a-708b, K.S.A. 2016 Supp. 82a-1901, and K.S.A. 77-527 is filed within 15 days after the date of service shown on the Certificate of Service. Any request for administrative review by the Secretary must be in writing and submitted to the attention of:

Chief Legal Counsel, Kansas Department of Agriculture, 1320 Research Park Drive. Manhattan, Kansas 66502, Fax: (785) 564-6777,

with copies to those shown in the Certificate of Service.

TO DAVID DAVID W. BARFIELD.

CHIEF ENGINEER

Divis

Divis Dated at Manhattan, Kansas, this

David W. Barfield, P.E. Chief Engineer

Division of Water Resources Kansas Department of Agriculture

State of Kansas

SS

County of Riley

The foregoing instrument was acknowledged before me this 27th day of March, 2019, by David W. Barfield, P.E., Chief Engineer, Division of Water Resources, Kansas Department of Agriculture.

THE SOCOARTMENT OF

KAREN HUNTER My Appointment Ex October 24, 2022

CERTIFICATE OF SERVICE

On this 26 day of (2019, I hereby certify that the attached original Approval of Application to Change the Place of Use, the Point of Diversion and the Use Made of the Water Under an Existing Water Right, Water Right, File No. 21,730, dated (27), 2019, was mailed postage prepaid, first class, US mail to the following:

Toby Dougherty, City Manager CITY OF HAYS City Hall, 16th & Main P.O. Box 490 Hays, KS 67601

With photocopies to:

Jon Quinday, City Manager CITY OF RUSSELL 133 W. 8th Street P.O. Box 112 Russell, KS 67665

David M. Traster FOULSTON SIEFKIN LLP 1551 N. Waterfront Parkway, Suite 100 Wichita, Kansas 67206-4466

Daniel J. Buller FOULSTON SIEFKIN LLP 9225 Indian Creek Parkway, Suite 600 Overland Park, Kansas 66210

John T. Bird
Todd Powell
GLASSMAN BIRD AND POWELL, LLP
Attention: Attorneys for the City of Hays, Kansas 112
200 West Thirteenth Street
Hays, KS 67601-0727

Kenneth L. Cole WOELK & COLE 4 S. Kansas St. P.O. Box 431 Russell, KS 67665-0431

Stafford Field Office
Stockton Field Office
Big Bend Groundwater Management District No. 5

Kansasanona aano

KDA Staff

KANSAS DEPARTMENT OF AGRICULTURE Mike Beam, Acting Secretary of Agriculture

DIVISION OF WATER RESOURCESDavid W. Barfield, Chief Engineer

APPROVAL OF APPLICATION TO CHANGE THE PLACE OF USE, THE POINT OF DIVERSION AND THE USE MADE OF THE WATER UNDER AN EXISTING WATER RIGHT

WATER RIGHT FILE NO. 21,731

The Chief Engineer, Division of Water Resources, Kansas Department of Agriculture, after due consideration of the written Application for Approval to Change the Place of Use, the Point of Diversion or the Use Made of the Water Under an Existing Water Right, submitted by Toby Dougherty, City Manager, on behalf of the City of Hays, 1507 Main Street, Hays, Kansas 67601, and by Jon Quinday, City Manager, on behalf of the City of Russell, 133 W. 8th Street, Russell, Kansas 67665, and received in this office on June 26, 2015, as amended (the "Change Application"), for approval of changes in the location of the place of use, the point of diversion, and the use made of water under the Certificate of Appropriation issued on July 25, 1995 (the "Certificate"), pursuant to the application for permit to appropriate water for beneficial use regarding the above-mentioned Water Right, File No. 21,731 (the "Water Right"), as modified and amended by the Order of the Chief Engineer dated November 22, 1996. approving the application to change the authorized place of use, the Order of the Chief Engineer dated August 19, 1998, approving the application to change the authorized point of diversion, and the Order of the Chief Engineer dated September 8, 1998, correcting the location of the points of diversion, finds that the changes requested in the Change Application are reasonable and will not impair existing rights, that such changes relate to the same local source of supply, and that the Change Application should be and is hereby approved pursuant to K.S.A. 82a-708b and as provided herein.

This approval order (the "Change Approval") is attached as an exhibit to, is incorporated in, and is subject to the terms of that certain Master Order Contingently Approving Change Applications Regarding R9 Water Rights (the "Master Order"), issued by the Chief Engineer concurrently with this Change Approval. The effective date of the changes approved herein for the Water Right shall be as provided in the Master Order. Upon effectiveness as provided in the Master Order:

1. The authorized use made of water for the Water Right shall be:

Municipal Use,

the authorized locations of the places of use for the Water Right shall be:

and the authorized locations of the places of use shall be those that are specifically described in **Appendix F** to the Master Order,

and the location of the point of diversion for the Water Right shall be authorized from two (2) wells located as follows:

File No. 21,731 Page No. 2

one (1) well (Well G) located in the Northwest Quarter of the Northeast Quarter of the Southwest Quarter (NW¼NE¼SW¼) of Section 30, more particularly described as being near a point 2,282 feet North and 3,870 feet West of the Southeast corner of said section, in a quantity not to exceed 62.563 million gallons (192 acre-feet) of groundwater per calendar year at a diversion rate not in excess of 1,040 gallons per minute (2.32 c.f.s.), and

one (1) well (Well H) located in the Southwest Quarter of the Southwest Quarter of the Northeast Quarter (SW¼SW¼NE¼) of Section 31, more particularly described as being near a point 3,142 feet North and 2,099 feet West of the Southeast corner of said section, in a quantity not to exceed 198.117 million gallons (608 acre-feet) of groundwater per calendar year at a diversion rate not in excess of 765 gallons per minute (1.70 c.f.s.),

both in Township 25 South, Range 19 West, Edwards County, Kansas,

to be completed within the mapped boundaries as shown on the maps marked Exhibits Y, Z, AA, and BB accompanying the Change Application, and pursuant to the Master Order.

- 2. Due to the aforementioned changes, the Water Right shall be reduced to a total authorized rate of diversion not to exceed 1,805 gallons per minute (4.02 c.f.s.).
- 3. Due to the aforementioned changes, this Change Approval removes the following Limitation, (as that term is defined in the Master Order), on the quantity of water for the Water Right, which Limitation is set forth as follows in the Certificate:

The quantity for the two (2) wells, one (1) well located in the Southwest Quarter of the Southeast Quarter of the Southwest Quarter (SW½SE½SW½) of Section 30, more particularly described as being near a point 380 feet North and 3,785 feet West of the Southeast corner of said section, and one (1) well located in the Northwest Quarter of the Northwest Quarter (NW½NE½NW½) of Section 31, more particularly described as being near a point 5,125 feet North and 3,920 feet West of the Southeast corner of said section is further limited to 192 acre-feet of water per calendar year when the wells are operated simultaneously.

- 4. The following additional conditions of this Change Approval also shall apply to this Water Right:
 - a. Installation of the works for diversion of water shall be completed on or before December 31, 2029, or within any authorized extension of time granted by the Chief Engineer for good cause shown. The Water Right owner shall notify the Chief Engineer when construction of the diversion works has been completed.
 - b. All wells with a diversion rate of 100 gallons per minute or more drilled under the authority of this Change Approval shall have a tube or other device installed in a manner acceptable to, and in accordance with, specifications adopted by the Chief Engineer. This tube or device shall be suitable for making water level measurements and shall be maintained in a condition satisfactory to the Chief Engineer.
 - c. The Water Right owner shall submit to the Chief Engineer a copy of the well log required by the Kansas Department of Health and Environment under the authority of K.S.A. 82a-1212, currently form WWC-5, within 30 days following the drilling of the well at the location authorized herein.

File No. 21,731 Page No. 3

d. All diversion works into which any type of chemical or other foreign substance will be injected into the water pumped from the diversion works shall be equipped with an in-line, automatic, quick-closing check valve capable of preventing pollution of the source of the water supply. The type of valve installed shall meet specifications adopted by the Chief Engineer and shall be maintained in an operating condition satisfactory to the Chief Engineer.

- e. Prior to the use of water, the Water Right owner shall properly install an acceptable water meter on the diversion works authorized for this Water Right, in strict accordance with K.A.R. 5-1-4 through 5-1-12. The Water Right owner shall notify the Chief Engineer when installation of the water meter has been completed. The Water Right owner shall maintain the water meter in an operating condition satisfactory to the Chief Engineer at all times during diversion of water and shall maintain records from which the total quantity of water diverted may be determined. The Water Right owner shall also annually report to the Chief Engineer the reading of said water meter and the total quantity of water diverted. Such records shall be furnished to the Chief Engineer by March 1 following the end of each calendar year.
- 5. Further, the following Limitations shall apply to this Water Right, for which Limitations the Chief Engineer specifically retains jurisdiction and authority to review and modify, as provided in the Master Order:

As provided in the Master Order, this Water Right's rate of diversion from the well described as (Well G): located in the Northwest Quarter of the Northwest Quarter of the Southwest Quarter (NW1/4NE1/4SW1/4) of Section 30, more particularly described as being near a point 2,282 feet North and 3,870 feet West of the Southeast corner of said section, Township 25 South, Range 19 West, Edwards County, Kansas, is subject to a Limitation such that the rate of diversion shall not exceed 1,040 gallons per minute (2.32 c.f.s.), when this Water Right is combined with Water Right, File No. 21,730, for municipal use.

As provided in the Master Order, the authorized quantity of water for municipal use under this Water Right is subject to a Limitation Such that when this Water Right is combined with Water Right, File Nos.: 21,729-D1; 21,729-D2; 21,730; 21,732-D1; 21,732-D2; 21,733; 21,734; 21,841; 21,842; 22,325; 22,326; 22,327; 22,329; 22,330; 22,331; 22,332; 22,333; 22,334; 22,335; 22,338; 22,339; 22,340; 22,341; 22,342; 22,343; 22,345; 22,346; 27,760; 29,816; 30,083; and 30,084 the water used shall not exceed a rolling ten-year aggregate Limitation of 15,640.848 million gallons (48,000 acre-feet) during any, each, and every ten (10) consecutive calendar years (the "Ten-Year Rolling Aggregate Limitation" as defined in the Master Order) at the places of use authorized herein.

As provided in the Master Order, the authorized quantity of water for municipal use under this Water Right is subject to a Limitation such that when this Water Right is combined with Vested Right, File No. RS 008; and Water Right, File Nos. 206; 1,267; 1,861; 17,586; 17,587; 21,729-D1; 21,729-D2; and 21,730 the water used shall not exceed 600.000 million gallons (1,841.3 acre-feet) per calendar year (the "Reasonable-Need Limitation" for the City of Russell, as such term is defined and calculated in the Master Order).

- 6. In all other respects, the Certificate, as modified and amended by the aforementioned orders, including the Master Order, remains as issued.
- 7. This Change Approval is contingent and conditioned upon the terms of the Master Order and will not become effective unless and until such time as the Master Order becomes effective.

File No. 21,731 Page No. 4

8. Any person who is aggrieved by this Change Approval may file a petition for administrative review by the Secretary pursuant to K.S.A. 82a-708b, K.S.A. 2016 Supp. 82a-1901, and K.S.A. 77-527. K.S.A. 2016 Supp. 82a-1901 applies because the proceeding regarding this matter began before the 2017 amendments became effective. Any petition for administrative review by the Secretary must include a statement of its basis as provided in K.S.A. 77-527(c). This Change Approval will become a final order, without further notice, unless a petition for administrative review by the Secretary pursuant to K.S.A. 82a-708b, K.S.A. 2016 Supp. 82a-1901, and K.S.A. 77-527 is filed within 15 days after the date of service shown on the Certificate of Service. Any request for administrative review by the Secretary must be in writing and submitted to the attention of:

Chief Legal Counsel, Kansas Department of Agriculture, 1320 Research Park Drive, Manhattan, Kansas 66502, Fax: (785) 564-6777,

with copies to those shown in the Certificate of Service.

Dated at Manhattan, Kansas, this 27th day of March, 2019.

David W. Barfield, P.E.
Chief Engineer
Division of Water Resources
ansas Department of Agriculture

State of Kansas

) SS

County of Riley

The foregoing instrument was acknowledged before me this 27th day of March, 2019, by David W. Barfield, P.E., Chief Engineer, Division of Water Resources, Kansas Department of Agriculture.

My Appointment Expires Notary Public October 24, 2022

CERTIFICATE OF SERVICE

On this 28 day of (2019, I hereby certify that the attached original Approval of Application to Change the Place of Use, the Point of Diversion and the Use Made of the Water Under an Existing Water Right, Water Right, File No. 21,731, dated (27, 2019, was mailed postage prepaid, first class, US mail to the following:

Toby Dougherty, City Manager CITY OF HAYS City Hall, 16th & Main P.O. Box 490 Hays, KS 67601

With photocopies to:

Jon Quinday, City Manager CITY OF RUSSELL 133 W. 8th Street P.O. Box 112 Russell, KS 67665

David M. Traster FOULSTON SIEFKIN LLP 1551 N. Waterfront Parkway, Suite 100 Wichita, Kansas 67206-4466

Daniel J. Buller FOULSTON SIEFKIN LLP 9225 Indian Creek Parkway, Suite 600 Overland Park, Kansas 66210

John T. Bird Todd Powell GLASSMAN BIRD AND POWELL, LLP Attention: Attorneys for the City of Hays, Kansas 200 West Thirteenth Street Hays, KS 67601-0727

Kenneth L. Cole WOELK & COLE 4 S. Kansas St. P.O. Box 431 Russell, KS 67665-0431

Stafford Field Office Stockton Field Office Big Bend Groundwater Management District No. 5

crem KDA-Staff

KANSAS DEPARTMENT OF AGRICULTURE Mike Beam, Acting Secretary of Agriculture

DIVISION OF WATER RESOURCESDavid W. Barfield, Chief Engineer

APPROVAL OF APPLICATION TO CHANGE THE PLACE OF USE, THE POINT OF DIVERSION AND THE USE MADE OF THE WATER UNDER AN EXISTING WATER RIGHT

WATER RIGHT FILE NO. 21,732-D1

The Chief Engineer, Division of Water Resources, Kansas Department of Agriculture, after due consideration of the written Application for Approval to Change the Place of Use, the Point of Diversion or the Use Made of the Water Under an Existing Water Right, submitted by Toby Dougherty, City Manager, on behalf of the City of Hays, 1507 Main Street, Hays, Kansas 67601, and by Jon Quinday, City Manager, on behalf of the City of Russell, 133 W. 8th Street, Russell, Kansas 67665, and received in this office on June 26, 2015, as amended (the "Change Application"), for approval of changes in the location of the place of use, the point of diversion, and the use made of water under the Certificate of Appropriation issued on June 5, 1987 (the "Certificate"), pursuant to the application for permit to appropriate water for beneficial use regarding the above-mentioned Water Right, File No. 21,732 (the "Water Right), as modified and amended by the Order of the Chief Engineer dated January 17, 2018, dividing Water Right, File No. 21,732, into File Nos. 21,732-D1 and 21,732-D2, finds that the changes requested in the Change Application are reasonable and will not impair existing rights, that such changes relate to the same local source of supply, and that the Change Application should be and is hereby approved pursuant to K.S.A. 82a-708b and as provided herein.

This approval order (the "Change Approval") is attached as an exhibit to, is incorporated in, and is subject to the terms of, that certain Master Order Contingently Approving Change Applications Regarding R9 Water Rights (the "Master Order"), issued by the Chief Engineer concurrently with this Change Approval. The effective date of the changes approved herein for the Water Right shall be as provided in the Master Order. Upon effectiveness as provided in the Master Order:

1. The authorized use made of water for the Water Right shall be:

Municipal Use,

and the authorized locations of the places of use shall be those that are specifically described in **Appendix F** to the Master Order,

and the location of the point of diversion for the Water Right shall be authorized from one (1) well located as follows:

File No. 21,732-D1 Page No. 2

one (1) well (Well B) located in the Southeast Quarter of the Southwest Quarter of the Northeast Quarter (SE½SW½NE½) of Section 32, more particularly described as being near a point 2,724 feet North and 1,916 feet West of the Southeast corner of said section, Township 25 South, Range 19 West, Edwards County, Kansas, in a quantity not to exceed 115.025 million gallons (353 acre-feet) of groundwater per calendar year at a diversion rate not in excess of 885 gallons per minute (1.97 c.f.s.),

to be completed within the mapped boundaries as shown on the maps marked Exhibits R and S accompanying the Change Application, and pursuant to the Master Order.

- 2. The following additional conditions of this Change Approval also shall apply to this Water Right:
 - a. Installation of the works for diversion of water shall be completed on or before December 31, 2029, or within any authorized extension of time granted by the Chief Engineer for good cause shown. The Water Right owner shall notify the Chief Engineer when construction of the diversion works has been completed.
 - b. All wells with a diversion rate of 100 gallons per minute or more drilled under the authority of this Change Approval shall have a tube or other device installed in a manner acceptable to, and in accordance with, specifications adopted by the Chief Engineer. This tube or device shall be suitable for making water level measurements and shall be maintained in a condition satisfactory to the Chief Engineer.
 - c. The Water Right owner shall submit to the Chief Engineer a copy of the well log required by the Kansas Department of Health and Environment under the authority of K.S.A. 82a-1212, currently form WWC-5, within 30 days following the drilling of the well at the location authorized herein.
 - d. All diversion works into which any type of chemical or other foreign substance will be injected into the water pumped from the diversion works shall be equipped with an in-line, automatic, quick-closing check valve capable of preventing pollution of the source of the water supply. The type of valve installed shall meet specifications adopted by the Chief Engineer and shall be maintained in an operating condition satisfactory to the Chief Engineer.
 - e. Prior to the use of water, the Water Right owner shall properly install an acceptable water meter on the diversion works authorized for this Water Right, in strict accordance with K.A.R. 5-1-4 through 5-1-12. The Water Right owner shall notify the Chief Engineer when installation of the water meter has been completed. The Water Right owner shall maintain the water meter in an operating condition satisfactory to the Chief Engineer at all times during diversion of water and shall maintain records from which the total quantity of water diverted may be determined. The Water Right owner shall also annually report to the Chief Engineer the reading of said water meter and the total quantity of water diverted. Such records shall be furnished to the Chief Engineer by March 1 following the end of each calendar year.
- 3. Further, the following Limitations (as that term is defined in the Master Order), shall apply to this Water Right, for which Limitations the Chief Engineer specifically retains jurisdiction and authority to review and modify, as provided in the Master Order:

File No. 21,732-D1 Page No. 3

As provided in the Master Order, the authorized quantity of water for municipal use under this Water Right is subject to a Limitation such that when this Water Right is combined with Water Right, File Nos. 21,729-D1; 21,729-D2; 21,730; 21,731; 21,732-D2; 21,733; 21,734; 21,841; 21,842; 22,325; 22,326; 22,327; 22,329; 22,330; 22,331; 22,332; 22,333; 22,334; 22,335; 22,338; 22,339; 22,340; 22,341; 22,342; 22,343; 22,345; 22,346; 27,760; 29,816, 30,083; and 30,084 the water used shall not exceed a rolling ten-year aggregate Limitation of 15,640.848 million gallons (48,000 acre-feet) during any, each, and every ten (10) consecutive calendar years (the "Ten-Year Rolling Aggregate Limitation" as defined in the Master Order) at the places of use authorized herein.

As provided in the Master Order, the authorized quantity of water for municipal use under this Water Right is subject to a Limitation such that when this Water Right is combined with Vested Right, File No. RS 008; and Water Right, File Nos. 206; 1,267; 1,861; 17,586; 17,587; 21,729-D1; 21,729-D2; 21,730; and 21,731 the water used shall not exceed 600.000 million gallons (1,841.3 acre-feet) per calendar year (the "Reasonable-Need Limitation" for the City of Russell, as such term is defined and periodically calculated as provided in the Master Order).

As provided in the Master Order, the authorized quantity of water for municipal use under this Water Right is subject to a Limitation such that when this Water Right is combined with Vested Right, File No. EL 002 and Water Right, File Nos. 1,248; 5,757; 18,857; 18,858; 21,729-D1; 21,729-D2; 21,730; and 21,731 the water used shall not exceed 1,847.650 million gallons (5,670.23 acre-feet) per calendar year (the "Reasonable-Need Limitation" for the City of Hays, as such term is defined and calculated in the Master Order).

- 4. In all other respects, the Certificate, as modified and amended by the aforementioned orders, including the Master Order, remains as issued.
- 5. This Change Approval is contingent and conditioned upon the terms of the Master Order and will not become effective unless and until such time as the Master Order becomes effective.
- 6. Any person who is aggrieved by this Change Approval may file a petition for administrative review by the Secretary pursuant to K.S.A. 82a-708b, K.S.A. 2016 Supp. 82a-1901, and K.S.A. 77-527. K.S.A. 2016 Supp. 82a-1901 applies because the proceeding regarding this matter began before the 2017 amendments became effective. Any petition for administrative review by the Secretary must include a statement of its basis as provided in K.S.A. 77-527(c). This Change Approval will become a final order, without further notice, unless a petition for administrative review by the Secretary pursuant to K.S.A. 82a-708b, K.S.A. 2016 Supp. 82a-1901, and K.S.A. 77-527 is filed within 15 days after the date of service shown on the Certificate of Service. Any request for administrative review by the Secretary must be in writing and submitted to the attention of:

Chief Legal Counsel, Kansas Department of Agriculture, 1320 Research Park Drive, Manhattan, Kansas 66502, Fax: (785) 564-6777,

with copies to those shown in the Certificate of Service.

Dated at Manhattan, Kansas, this

27th day of March, 2019.

David W. Barfield, P.E.
Chief Engineer
CHIEF ENGINEER
Chief Engineer
Davision of Water Resources

State of Kansas

)

SS

County of Riley

The foregoing instrument was acknowledged before me this 27th day of March, 2019, by David W. Barfield, P.E., Chief Engineer, Division of Water Resources, Kansas Department of Agriculture.

KAREN HUNTER
My Appointment Expires
October 24, 2022

Notary Public

CERTIFICATE OF SERVICE

On this 28 day of 1000, 2019, I hereby certify that the attached original Approval of Application to Change the Place of Use, the Point of Diversion or the Use Made of the Water Under an Existing Water Right, Water Right, File No. 21,732-D1, dated 1000, 27, 2019, was mailed postage prepaid, first class, US mail to the following:

Toby Dougherty, City Manager CITY OF HAYS City Hall, 16th & Main P.O. Box 490 Hays, KS 67601

With photocopies to:

Jon Quinday, City Manager CITY OF RUSSELL 133 W. 8th Street P.O. Box 112 Russell, KS 67665

David M. Traster FOULSTON SIEFKIN LLP 1551 N. Waterfront Parkway, Suite 100 Wichita, Kansas 67206-4466

Daniel J. Buller FOULSTON SIEFKIN LLP 9225 Indian Creek Parkway, Suite 600 Overland Park, Kansas 66210

John T. Bird
Todd Powell
GLASSMAN BIRD AND POWELL, LLP
Attention: Attorneys for the City of Hays, Kansas
200 West Thirteenth Street
Hays, KS 67601-0727

Kenneth L. Cole WOELK & COLE 4 S. Kansas St. P.O. Box 431 Russell, KS 67665-0431

Stafford Field Office Stockton Field Office Big Bend Groundwater Management District No. 5

Larer Children KDA Staff

KANSAS DEPARTMENT OF AGRICULTURE Mike Beam, Acting Secretary of Agriculture

DIVISION OF WATER RESOURCESDavid W. Barfield, Chief Engineer

APPROVAL OF APPLICATION TO CHANGE THE PLACE OF USE, THE POINT OF DIVERSION AND THE USE MADE OF THE WATER UNDER AN EXISTING WATER RIGHT

WATER RIGHT FILE NO. 21,732-D2

The Chief Engineer, Division of Water Resources, Kansas Department of Agriculture, after due consideration of the written Application for Approval to Change the Place of Use, the Point of Diversion or the Use Made of the Water Under an Existing Water Right, submitted by Toby Dougherty, City Manager, on behalf of the City of Hays, 1507 Main Street, Hays, Kansas 67601, and by Jon Quinday, City Manager, on behalf of the City of Russell, 133 W. 8th Street, Russell, Kansas 67665, and received in this office on April 27, 2018 (the "Change Application"), for approval of changes in the location of the place of use, the point of diversion, and the use made of water under the Certificate of Appropriation issued on June 5, 1987 (the "Certificate"), pursuant to the application for permit to appropriate water for beneficial use regarding the above-mentioned Water Right, File No. 21,732 (the "Water Right), as modified and amended by the Order of the Chief Engineer dated January 17, 2018, dividing Water Right, File No. 21,732, into File Nos. 21,732-D1 and 21,732-D2, finds that the changes requested in the Change Application are reasonable and will not impair existing rights, that such changes relate to the same local source of supply, and that the Change Application should be and is hereby approved pursuant to K.S.A. 82a-708b and as provided herein.

This approval order (the "Change Approval") is attached as an exhibit to, is incorporated in, and is subject to the terms of, that certain Master Order Contingently Approving Change Applications Regarding R9 Water Rights (the "Master Order"), issued by the Chief Engineer concurrently with this Change Approval. The effective date of the changes approved herein for the Water Right shall be as provided in the Master Order. Upon effectiveness as provided in the Master Order:

1. The authorized use made of water for the Water Right shall be:

Municipal Use,

and the authorized locations of the places of use shall be those that are specifically described in **Appendix F** to the Master Order,

and the location of the point of diversion for the Water Right shall be authorized from one (1) well located as follows:

one (1) well (Well B) located in the Southeast Quarter of the Southwest Quarter of the Northeast Quarter (SE½SW½NE½) of Section 32, more particularly described as being near a point 2,724 feet North and 1,916 feet West of the Southeast corner of said section, Township 25 South, Range 19 West, Edwards County, Kansas, in a quantity not to exceed 78.204 million gallons (240 acre-feet) of groundwater per calendar year at a diversion rate not in excess of 885 gallons per minute (1.97 c.f.s.),

File No. 21,732-D2 Page No. 2

to be completed within the mapped boundaries as shown on the maps marked Exhibits L and M accompanying the Change Application, and pursuant to the Master Order.

- 2. The following additional conditions of this Change Approval also shall apply to this Water Right:
 - a. Installation of the works for diversion of water shall be completed on or before December 31, 2029, or within any authorized extension of time granted by the Chief Engineer for good cause shown. The Water Right owner shall notify the Chief Engineer when construction of the diversion works has been completed.
 - b. All wells with a diversion rate of 100 gallons per minute or more drilled under the authority of this Change Approval shall have a tube or other device installed in a manner acceptable to, and in accordance with, specifications adopted by the Chief Engineer. This tube or device shall be suitable for making water level measurements and shall be maintained in a condition satisfactory to the Chief Engineer.
 - c. The Water Right owner shall submit to the Chief Engineer a copy of the well log required by the Kansas Department of Health and Environment under the authority of K.S.A. 82a-1212, currently form WWC-5, within 30 days following the drilling of the well at the location authorized herein.
 - d. All diversion works into which any type of chemical or other foreign substance will be injected into the water pumped from the diversion works shall be equipped with an in-line, automatic, quick-closing check valve capable of preventing pollution of the source of the water supply. The type of valve installed shall meet specifications adopted by the Chief Engineer and shall be maintained in an operating condition satisfactory to the Chief Engineer.
 - e. Prior to the use of water, the Water Right owner shall properly install an acceptable water meter on the diversion works authorized for this Water Right, in strict accordance with K.A.R. 5-1-4 through 5-1-12. The Water Right owner shall notify the Chief Engineer when installation of the water meter has been completed. The Water Right owner shall maintain the water meter in an operating condition satisfactory to the Chief Engineer at all times during diversion of water and shall maintain records from which the total quantity of water diverted may be determined. The Water Right owner shall also annually report to the Chief Engineer the reading of said water meter and the total quantity of water diverted. Such records shall be furnished to the Chief Engineer by March 1 following the end of each calendar year.
- 3. Further, the following Limitations (as that term is defined in the Master Order), shall apply to this Water Right, for which Limitations the Chief Engineer specifically retains jurisdiction and authority to review and modify, as provided in the Master Order:

As provided in the Master Order, this Water Right is subject to a Limitation such that when this Water Right is combined with Water Right, File No. 21,732-D1, the total rate of diversion shall not exceed 885 gallons per minute (1.97 c.f.s.) for municipal use from the point of diversion authorized herein.

File No. 21,732-D2 Page No. 3

As provided in the Master Order, the authorized quantity of water for municipal use under this Water Right is subject to a Limitation such that when this Water Right is combined with Water Right, File Nos. 21,729-D1; 21,729-D2; 21,730; 21,731; 21,732-D1; 21,733; 21,734; 21,841; 21,842; 22,325; 22,326; 22,327; 22,329; 22,330; 22,331; 22,332; 22,333; 22,334; 22,335; 22,338; 22,339; 22,339; 22,340; 22,341; 22,342; 22,343; 22,345; 22,346; 27,760; 29,816, 30,083; and 30,084 the water used shall not exceed a rolling ten-year aggregate Limitation of 15,640.848 million gallons (48,000 acre-feet) during any, each, and every ten (10) consecutive calendar years (the "Ten-Year Rolling Aggregate Limitation" as defined in the Master Order) at the places of use authorized herein.

As provided in the Master Order, the authorized quantity of water for municipal use under this Water Right is subject to a Limitation such that when this Water Right is combined with Vested Right, File No. RS 008; and Water Right, File Nos. 206; 1,267; 1,861; 17,586; 17,587; 21,729-D1; 21,729-D2; 21,730; 21,731; and 21,732-D1 the water used shall not exceed 600.000 million gallons (1,841.3 acre-feet) per calendar year (the "Reasonable-Need Limitation" for the City of Russell, as such term is defined and periodically calculated as provided in the Master Order).

As provided in the Master Order, the authorized quantity of water for municipal use under this Water Right is subject to a Limitation such that when this Water Right is combined with Vested Right, File No. EL 002 and Water Right, File Nos. 1,248; 5,757; 18,857; 18,858; 21,729-D1; 21,729-D2; 21,730; 21,731; and 21,732-D1 the water used shall not exceed 1,847.650 million gallons (5,670.23 acre-feet) per calendar year (the "Reasonable-Need Limitation" for the City of Hays, as such term is defined and calculated in the Master Order).

- 4. In all other respects, the Certificate, as modified and amended by the aforementioned orders, including the Master Order, remains as issued.
- 5. This Change Approval is contingent and conditioned upon the terms of the Master Order and will not become effective unless and until such time as the Master Order becomes effective.
- 6. Any person who is aggrieved by this Change Approval may file a petition for administrative review by the Secretary pursuant to K.S.A. 82a-708b, K.S.A. 2016 Supp. 82a-1901, and K.S.A. 77-527. K.S.A. 2016 Supp. 82a-1901 applies because the proceeding regarding this matter began before the 2017 amendments became effective. Any petition for administrative review by the Secretary must include a statement of its basis as provided in K.S.A. 77-527(c). This Change Approval will become a final order, without further notice, unless a petition for administrative review by the Secretary pursuant to K.S.A. 82a-708b, K.S.A. 2016 Supp. 82a-1901, and K.S.A. 77-527 is filed within 15 days after the date of service shown on the Certificate of Service. Any request for administrative review by the Secretary must be in writing and submitted to the attention of:

Chief Legal Counsel, Kansas Department of Agriculture, 1320 Research Park Drive, Manhattan, Kansas 66502, Fax: (785) 564-6777,

with copies to those shown in the Certificate of Service.

Dated at Mar	nhattan, Kansa	as, this 27th day of March, 2019.
		ARTON WAR
		David W. Barfield, P.E. Chief Engineer Division of Water Resources
		Kansas Department of Agriculture
State of Kansas)) SS	
County of Piley	, 00	

The foregoing instrument was acknowledged before me this 27th day of March, 2019, by David W. Barfield, P.E., Chief Engineer, Division of Water Resources, Kansas Department of Agriculture.

KAREN HUNTER
My Appointment Expires
October 24, 2022

Notary Public

On this 2° day of 2° 2019, I hereby certify that the attached original Approval of Application to Change the Place of Use, the Point of Diversion and the Use Made of the Water Under an Existing Water Right, Water Right, File No. 21,732-D2, dated 2° , 2019, was mailed postage prepaid, first class, US mail to the following:

CITY OF HAYS City Hall, 16th & Main P.O. Box 490 Hays, KS 67601

With photocopies to:

Jon Quinday, City Manager CITY OF RUSSELL 133 W. 8th Street P.O. Box 112 Russell, KS 67665

David M. Traster FOULSTON SIEFKIN LLP 1551 N. Waterfront Parkway, Suite 100 Wichita, Kansas 67206-4466

Daniel J. Buller FOULSTON SIEFKIN LLP 9225 Indian Creek Parkway, Suite 600 Overland Park, Kansas 66210

John T. Bird Todd Powell GLASSMAN BIRD AND POWELL, LLP Attention: Attorneys for the City of Hays, Kansas 200 West Thirteenth Street Hays, KS 67601-0727

Kenneth L. Cole WOELK & COLE 4 S. Kansas St. P.O. Box 431 Russell, KS 67665

Stafford Field Office Stockton Field Office Big Bend Groundwater Management District No. 5

Haren Dag

KANSAS DEPARTMENT OF AGRICULTURE Mike Beam, Acting Secretary of Agriculture

DIVISION OF WATER RESOURCES
David W. Barfield, Chief Engineer

APPROVAL OF APPLICATION TO CHANGE THE PLACE OF USE, THE POINT OF DIVERSION AND THE USE MADE OF THE WATER UNDER AN EXISTING WATER RIGHT

WATER RIGHT FILE NO. 21,733

The Chief Engineer, Division of Water Resources, Kansas Department of Agriculture, after due consideration of the written Application for Approval to Change the Place of Use, the Point of Diversion or the Use Made of the Water Under an Existing Water Right, submitted by Toby Dougherty, City Manager, on behalf of the City of Hays, 1507 Main Street, Hays, Kansas 67601, and by Jon Quinday, City Manager, on behalf of the City of Russell, 133 W. 8th Street, Russell, Kansas 67665, and received in this office on June 26, 2015, as amended (the "Change Application"), for approval of changes in the location of the place of use, the point of diversion, and the use made of water under the Certificate of Appropriation issued on November 30, 1987 (the "Certificate"), pursuant to the application for permit to appropriate water for beneficial use regarding the above-mentioned Water Right, File No. 21,733 (the "Water Right"), finds that the changes requested in the Change Application are reasonable and will not impair existing rights, that such changes relate to the same local source of supply, and that the Change Application should be and is hereby approved pursuant to K.S.A. 82a-708b and as provided herein.

This approval order (the "Change Approval") is attached as an exhibit to, is incorporated in, and is subject to the terms of that certain Master Order Contingently Approving Change Applications Regarding R9 Water Rights (the "Master Order"), issued by the Chief Engineer concurrently with this Change Approval. The effective date of the changes approved herein for the Water Right shall be as provided in the Master Order. Upon effectiveness as provided in the Master Order:

1. The authorized use made of water for the Water Right shall be:

Municipal Use,

and the authorized locations of the places of use shall be those that are specifically described in **Appendix F** to the Master Order,

and the location of the point of diversion for the Water Right shall be authorized from one (1) well located as follows:

one (1) well (Well C) located in the Northeast Quarter of the Southeast Quarter of the Southwest Quarter (NE¼SE¼SW¼) of Section 33, more particularly described as being near a point 824 feet North and 3,036 feet West of the Southeast corner of said section, in a quantity not to exceed 61.586 million gallons (189 acre-feet) of groundwater per calendar year at a diversion rate not in excess of 915 gallons per minute (2.04 c.f.s.), Township 25 South, Range 19 West, Edwards County, Kansas,

to be completed within the mapped boundaries as shown on the maps marked Exhibits P, and Q accompanying the Change Application, and pursuant to the Master Order.

File No. 21,733 Page No. 2

2. The following additional conditions of this Change Approval also shall apply to this Water Right:

- a. Installation of the works for diversion of water shall be completed on or before December 31, 2029, or within any authorized extension of time granted by the Chief Engineer for good cause shown. The Water Right owner shall notify the Chief Engineer when construction of the diversion works has been completed.
- b. All wells with a diversion rate of 100 gallons per minute or more drilled under the authority of this Change Approval shall have a tube or other device installed in a manner acceptable to, and in accordance with, specifications adopted by the Chief Engineer. This tube or device shall be suitable for making water level measurements and shall be maintained in a condition satisfactory to the Chief Engineer.
- c. The Water Right owner shall submit to the Chief Engineer a copy of the well log required by the Kansas Department of Health and Environment under the authority of K.S.A. 82a-1212, currently form WWC-5, within 30 days following the drilling of the well at the location authorized herein.
- d. All diversion works into which any type of chemical or other foreign substance will be injected into the water pumped from the diversion works shall be equipped with an in-line, automatic, quick-closing check valve capable of preventing pollution of the source of the water supply. The type of valve installed shall meet specifications adopted by the Chief Engineer and shall be maintained in an operating condition satisfactory to the Chief Engineer.
- e. Prior to the use of water, the Water Right owner shall properly install an acceptable water meter on the diversion works authorized for this Water Right, in strict accordance with K.A.R. 5-1-4 through 5-1-12. The Water Right owner shall notify the Chief Engineer when installation of the water meter has been completed. The Water Right owner shall maintain the water meter in an operating condition satisfactory to the Chief Engineer at all times during diversion of water and shall maintain records from which the total quantity of water diverted may be determined. The Water Right owner shall also annually report to the Chief Engineer the reading of said water meter and the total quantity of water diverted. Such records shall be furnished to the Chief Engineer by March 1 following the end of each calendar year.
- 3. Further, the following Limitations shall apply to this Water Right, for which Limitations the Chief Engineer specifically retains jurisdiction and authority to review and modify, as provided in the Master Order:

As provided in the Master Order, the authorized quantity of water for municipal use under this Water Right is subject to a Limitation such that when this Water Right is combined with Water Right, File Nos.: 21,729-D1; 21,729-D2; 21,730; 21,731; 21,732-D1; 21,732-D2; 21,734; 21,841; 21,842; 22,325; 22,326; 22,327; 22,329; 22,330; 22,331; 22,332; 22,333; 22,334; 22,335; 22,338; 22,339; 22,340; 22,341; 22,342; 22,343; 22,345; 22,346; 27,760; 29,816; 30,083; and 30,084 the water used shall not exceed a rolling ten-year aggregate Limitation of 15,640.848 million gallons (48,000 acre-feet) during any, each, and every ten (10) consecutive calendar years (the "Ten-Year Rolling Aggregate Limitation" as defined in the Master Order) at the places of use authorized herein.

File No. 21,733 Page No. 3

As provided in the Master Order, the authorized quantity of water for municipal use under this Water Right is subject to a Limitation such that when this Water Right is combined with Vested Right, File No. RS 008; and Water Right, File Nos. 206; 1,267; 1,861; 17,586; 17,587; 21,729-D1; 21,729-D2; 21,730; 21,731; 21,732-D1; and 21,732-D2 the water used shall not exceed 600.000 million gallons (1,841.3 acre-feet) per calendar year (the "Reasonable-Need Limitation" for the City of Russell, as such term is defined and calculated in the Master Order)

As provided in the Master Order, the authorized quantity of water for municipal use under this Water Right is subject to a Limitation such that when this Water Right is combined with Vested Right, File No. EL 002 and Water Right, File Nos. 1,248; 5,757; 18,857; 18,858; 21,729-D1; 21,729-D2; 21,730; 21,731; 21,732-D1 and 21,732-D2 the water used shall not exceed 1,847.650 million gallons (5,670.23 acre-feet) per calendar year (the "Reasonable-Need Limitation" for the City of Hays, as such term is defined and calculated in the Master Order).

- 4. In all other respects, the Certificate, as modified and amended by the aforementioned orders, including the Master Order, remains as issued.
- 5. This Change Approval is contingent and conditioned upon the terms of the Master Order and will not become effective unless and until such time as the Master Order becomes effective.
- 6. Any person who is aggrieved by this Change Approval may file a petition for administrative review by the Secretary pursuant to K.S.A. 82a-708b, K.S.A. 2016 Supp. 82a-1901, and K.S.A. 77-527. K.S.A. 2016 Supp. 82a-1901 applies because the proceeding regarding this matter began before the 2017 amendments became effective. Any petition for administrative review by the Secretary must include a statement of its basis as provided in K.S.A. 77-527(c). This Change Approval will become a final order, without further notice, unless a petition for administrative review by the Secretary pursuant to K.S.A. 82a-708b, K.S.A. 2016 Supp. 82a-1901, and K.S.A. 77-527 is filed within 15 days after the date of service shown on the Certificate of Service. Any request for administrative review by the Secretary must be in writing and submitted to the attention of:

Chief Legal Counsel, Kansas Department of Agriculture, 1320 Research Park Drive, Manhattan, Kansas 66502, Fax: (785) 564-6777,

with copies to those shown in the Certificate of Service.

Dated at Mar	nhattan, Kansa	s, this 27th day of March , 2019.
		MATER RESOURCE (1)
		David W. Barfield, P.E. Chief Engineer CHIEF ENGINEER Division of Water Resources
State of Kansas)	DEPARTMENT OF AGRICULTURE
County of Riley) SS)	. White settings.

The foregoing instrument was acknowledged before me this 27th day of March, 2019, by David W. Barfield, P.E., Chief Engineer, Division of Water Resources, Kansas Department of Agriculture.

KAREN HUNTER
My Appointment Expires
October 24, 2022
Notary Public

On this 28 day of \(\) 2019, I hereby certify that the attached original Approval of Application to Change the Place of Use, the Point of Diversion and the Use Made of the Water Under an Existing Water Right, Water Right, File No. 21,733, dated \(\)

Toby Dougherty, City Manager CITY OF HAYS City Hall, 16th & Main P.O. Box 490 Hays, KS 67601

With photocopies to:

Jon Quinday, City Manager CITY OF RUSSELL 133 W. 8th Street P.O. Box 112 Russell. KS 67665

David M. Traster FOULSTON SIEFKIN LLP 1551 N. Waterfront Parkway, Suite 100 Wichita, Kansas 67206-4466

Daniel J. Buller FOULSTON SIEFKIN LLP 9225 Indian Creek Parkway, Suite 600 Overland Park, Kansas 66210

John T. Bird Todd Powell GLASSMAN BIRD AND POWELL, LLP Attention: Attorneys for the City of Hays, Kansas 200 West Thirteenth Street Hays, KS 67601-0727

Kenneth L. Cole WOELK & COLE 4 S. Kansas St. P.O. Box 431 Russell, KS 67665-0431

Stafford Field Office Stockton Field Office Big Bend Groundwater Management District No. 5

KDA Staff

KANSAS DEPARTMENT OF AGRICULTURE Mike Beam, Acting Secretary of Agriculture

DIVISION OF WATER RESOURCES
David W. Barfield, Chief Engineer

APPROVAL OF APPLICATION TO CHANGE THE PLACE OF USE, THE POINT OF DIVERSION AND THE USE MADE OF THE WATER UNDER AN EXISTING WATER RIGHT

WATER RIGHT FILE NO. 21,734

The Chief Engineer, Division of Water Resources, Kansas Department of Agriculture, after due consideration of the written Application for Approval to Change the Place of Use, the Point of Diversion or the Use Made of the Water Under an Existing Water Right, submitted by Toby Dougherty, City Manager, on behalf of the City of Hays, 1507 Main Street, Hays, Kansas 67601, and by Jon Quinday, City Manager, on behalf of the City of Russell, 133 W. 8th Street, Russell, Kansas 67665, and received in this office on June 26, 2015, as amended (the "Change Application"), for approval of changes in the location of the place of use, the point of diversion, and the use made of water under the Certificate of Appropriation issued on January 19, 2006 (the "Certificate"), pursuant to the application for permit to appropriate water for beneficial use regarding the above-mentioned Water Right, File No. 21,734 (the "Water Right"), as modified and amended by the Order of the Chief Engineer dated September 4, 2008, approving the application to change the points of diversion, finds that the changes requested in the Change Application are reasonable and will not impair existing rights, that such changes relate to the same local source of supply, and that the Change Application should be and is hereby approved pursuant to K.S.A. 82a-708b and as provided herein.

This approval order (the "Change Approval") is attached as an exhibit to, is incorporated in, and is subject to the terms of that certain Master Order Contingently Approving Change Applications Regarding R9 Water Rights (the "Master Order"), issued by the Chief Engineer concurrently with this Change Approval. The effective date of the changes approved herein for the Water Right shall be as provided in the Master Order. Upon effectiveness as provided in the Master Order:

1. The authorized use made of water for the Water Right shall be:

Municipal Use,

and the authorized locations of the places of use shall be those that are specifically described in **Appendix F** to the Master Order.

and the location of the points of diversion for the Water Right shall be authorized from three (3) wells located as follows:

one (1) well (Well C) located in the Northeast Quarter of the Southeast Quarter of the Southwest Quarter (NE¼SE¼SW¼) of Section 33, more particularly described as being near a point 824 feet North and 3,036 feet West of the Southeast corner of said section, in a quantity not to exceed 57.610 million gallons (176.8 acre-feet) of groundwater per calendar year at a diversion rate not in excess of 935 gallons per minute (2.08 c.f.s.), in Township 25 South, Range 19 West, and

File No. 21,734 Page No. 2

one (1) well (Well D) located in Lot 3 of Section 5, more particularly described as being near a point 4,867 feet North and 3,107 feet West of the Southeast corner of said section, in a quantity not to exceed 192.676 million gallons (591.3 acre-feet) of groundwater per calendar year at a diversion rate not in excess of 1,500 gallons per minute (3.34 c.f.s.), in Township 26 South, Range 19 West, and

one (1) well (Well E) located in the Northwest Quarter of the Southeast Quarter (NW¼SE¼SE¼) of Section 5, more particularly described as being near a point 1,577 feet North and 901 feet West of the Southeast corner of said section, in a quantity not to exceed 39.428 million gallons (121 acre-feet) of groundwater per calendar year at a diversion rate not in excess of 1,035 gallons per minute (2.31 c.f.s.), in Township 26 South, Range 19 West,

all in Edwards County, Kansas.

to be completed within the mapped boundaries as shown on the maps marked Exhibits S, T, U, V, W, and X accompanying the Change Application, and pursuant to the Master Order.

- 2. Due to the aforementioned changes, the Water Right shall be reduced to a total authorized rate of diversion not to exceed 3,470 gallons per minute (7.73 c.f.s.).
- 3. Due to the aforementioned changes, the Water Right shall be reduced to a total authorized quantity of water not to exceed 289.714 million gallons (889.1 acre-feet) per calendar year.
- 4. Due to the aforementioned changes, this Change Approval removes the following Limitation, (as that term is defined in the Master Order), on the rate of diversion for the Water Right, which Limitation is set forth as follows in the Certificate:

This appropriation right is further limited to a diversion rate which when the wells operate simultaneously will provide a maximum diversion rate not in excess of 4,800 gallons per minute (10.7 c.f.s.) for irrigation use on the property described herein.

5. Due to the aforementioned changes, this Change Approval removes the following Limitation, (as that term is defined in the Master Order), on the quantity of water for the Water Right, which Limitation is set forth as follows in the Certificate:

This appropriation right is further limited to a total quantity of water not to exceed 1,040 acre-feet of water per calendar year for irrigation use on the land described herein

- 6. The following additional conditions of this Change Approval also shall apply to this Water Right:
 - a. Installation of the works for diversion of water shall be completed on or before December 31, 2029, or within any authorized extension of time granted by the Chief Engineer for good cause shown. The Water Right owner shall notify the Chief Engineer when construction of the diversion works has been completed.
 - b. All wells with a diversion rate of 100 gallons per minute or more drilled under the authority of this Change Approval shall have a tube or other device installed in a manner acceptable to, and in accordance with, specifications adopted by the Chief Engineer. This tube or device shall be suitable for making water level measurements and shall be maintained in a condition satisfactory to the Chief Engineer.

File No. 21,734 Page No. 3

c. The Water Right owner shall submit to the Chief Engineer a copy of the well log required by the Kansas Department of Health and Environment under the authority of K.S.A. 82a-1212, currently form WWC-5, within 30 days following the drilling of the well at the location authorized herein.

- d. All diversion works into which any type of chemical or other foreign substance will be injected into the water pumped from the diversion works shall be equipped with an in-line, automatic, quick-closing check valve capable of preventing pollution of the source of the water supply. The type of valve installed shall meet specifications adopted by the Chief Engineer and shall be maintained in an operating condition satisfactory to the Chief Engineer.
- e. Prior to the use of water, the Water Right owner shall properly install an acceptable water meter on the diversion works authorized for this Water Right, in strict accordance with K.A.R. 5-1-4 through 5-1-12. The Water Right owner shall notify the Chief Engineer when installation of the water meter has been completed. The Water Right owner shall maintain the water meter in an operating condition satisfactory to the Chief Engineer at all times during diversion of water and shall maintain records from which the total quantity of water diverted may be determined. The Water Right owner shall also annually report to the Chief Engineer the reading of said water meter and the total quantity of water diverted. Such records shall be furnished to the Chief Engineer by March 1 following the end of each calendar year.
- 7. Further, the following Limitations shall apply to this Water Right, for which Limitations the Chief Engineer specifically retains jurisdiction and authority to review and modify, as provided in the Master Order:

As provided in the Master Order, this Water Right's rate of diversion from the well described as (Well C): located in the Northeast Quarter of the Southeast Quarter of the Southwest Quarter (NE¼SE¼SW¼) of Section 33, more particularly described as being near a point 824 feet North and 3,036 feet West of the Southeast corner of said section, Township 25 South, Range 19 West, Edwards County, Kansas, is subject to a Limitation such that the rate of diversion shall not exceed 1,360 gallons per minute (3.03 c.f.s.), when this Water Right is combined with Water Right, File No. 21,733, for municipal use.

As provided in the Master Order, the authorized quantity of water for municipal use under this Water Right is subject to a Limitation such that when this Water Right is combined with Water Right, File Nos.: 21,729-D1; 21,729-D2; 21,730; 21,731; 21,732-D1; 21,732-D2; 21,733; 21,841; 21,842; 22,325; 22,326; 22,327; 22,329; 22,330; 22,331; 22,332; 22,333; 22,334; 22,335; 22,338; 22,339; 22,340; 22,341; 22,342; 22,343; 22,345; 22,346; 27,760; 29,816; 30,083; and 30,084 the water used shall not exceed a rolling ten-year aggregate Limitation of 15,640.848 million gallons (48,000 acre-feet) during any, each, and every ten (10) consecutive calendar years; (the "Ten-Year Rolling Aggregate Limitation" as defined in the Master Order the subject of use authorized herein.

As provided in the Master Order, the authorized quantity of water for municipal use under this Water Right is subject to a Limitation such that when this Water Right is combined with Vested Right, File No. RS 008; and Water Right, File Nos. 206; 1,267; 1,861; 17,586; 17,587; 21,729-D1; 21,729-D2; 21,730; 21,731; 21,732-D1; 21,732-D2; and 21,733 the water used shall not exceed 600.000 million gallons (1,841.3 acre-feet) per calendar year (the "Reasonable-Need Limitation" for the City of Russell, as such term is defined and calculated in the Master Order).

As provided in the Master Order, the authorized quantity of water for municipal use under this Water Right is subject to a Limitation such that when this Water Right is combined with Vested Right, File No. EL 002 and Water Right, File Nos. 1,248; 5,757; 18,857; 18,858; 21,729-D1; 21,729-D2; 21,730; 21,731; 21,732-D1; 21,732-D2; and 21,733 the water used shall not exceed 1,847.650 million gallons (5,670.23 acre-feet) per calendar year (the "Reasonable-Need Limitation" for the City of Hays, as such term is defined and calculated in the Master Order).

- 8. In all other respects, the Certificate, as modified and amended by the aforementioned orders, including the Master Order, remains as issued.
- 9. This Change Approval is contingent and conditioned upon the terms of the Master Order and will not become effective unless and until such time as the Master Order becomes effective.
- 10. Any person who is aggrieved by this Change Approval may file a petition for administrative review by the Secretary pursuant to K.S.A. 82a-708b, K.S.A. 2016 Supp. 82a-1901, and K.S.A. 77-527. K.S.A. 2016 Supp. 82a-1901 applies because the proceeding regarding this matter began before the 2017 amendments became effective. Any petition for administrative review by the Secretary must include a statement of its basis as provided in K.S.A. 77-527(c). This Change Approval will become a final order, without further notice, unless a petition for administrative review by the Secretary pursuant to K.S.A. 82a-708b, K.S.A. 2016 Supp. 82a-1901, and K.S.A. 77-527 is filed within 15 days after the date of service shown on the Certificate of Service. Any request for administrative review by the Secretary must be in writing and submitted to the attention of:

Chief Legal Counsel, Kansas Department of Agriculture, 1320 Research Park Drive, Manhattan, Kansas 66502, Fax: (785) 564-6777,

with copies to those shown in the Certificate of Service.

Dated at Manhattan, Kansas, this 27th day of March, 2019.

David W. Barfield, P.E. Chief Engineer

Division of Water Resources

State of Kansas

SS (

County of Riley

The foregoing instrument was acknowledged before me this 27th day of March, 2019, by David W. Barfield, P.E., Chief Engineer, Division of Water Resources, Kansas Department of Agriculture.



On this 28 day of Month, 2019, I hereby certify that the attached original Approval of Application to Change the Place of Use, the Point of Diversion and the Use Made of the Water Under an Existing Water Right, Water Right, File No. 21,734, dated Month 27, was mailed postage prepaid, first class, US mail to the following:

Toby Dougherty, City Manager CITY OF HAYS City Hall, 16th & Main P.O. Box 490 Hays, KS 67601

With photocopies to:

Jon Quinday, City Manager CITY OF RUSSELL 133 W. 8th Street P.O. Box 112 Russell, KS 67665

David M. Traster FOULSTON SIEFKIN LLP 1551 N. Waterfront Parkway, Suite 100 Wichita, Kansas 67206-4466

Daniel J. Buller FOULSTON SIEFKIN LLP 9225 Indian Creek Parkway, Suite 600 Overland Park, Kansas 66210

John T. Bird Todd Powell GLASSMAN BIRD AND POWELL, LLP Attention: Attorneys for the City of Hays, Kansas 200 West Thirteenth Street Hays, KS 67601-0727

Kenneth L. Cole WOELK & COLE 4 S. Kansas St. P.O. Box 431 Russell, KS 67665-0431

Stafford Field Office Stockton Field Office Big Bend Groundwater Management District No. 5

Haren KDA Staff

KANSAS DEPARTMENT OF AGRICULTURE

Mike Beam, Acting Secretary of Agriculture

DIVISION OF WATER RESOURCES David W. Barfield. Chief Engineer

APPROVAL OF APPLICATION TO CHANGE THE PLACE OF USE, THE POINT OF DIVERSION AND THE USE MADE OF THE WATER UNDER AN EXISTING WATER RIGHT

WATER RIGHT FILE NO. 21,841

The Chief Engineer, Division of Water Resources, Kansas Department of Agriculture, after due consideration of the written Application for Approval to Change the Place of Use, the Point of Diversion or the Use Made of the Water Under an Existing Water Right, submitted by Toby Dougherty, City Manager, on behalf of the City of Hays, 1507 Main Street, Hays, Kansas 67601, and by Jon Quinday, City Manager, on behalf of the City of Russell, 133 W. 8th Street, Russell, Kansas 67665, and received in this office on June 26, 2015, as amended (the "Change Application"), for approval of changes in the location of the place of use, the point of diversion, and the use made of water under the Certificate of Appropriation issued on May 10, 1988 (the "Certificate"), pursuant to the application for permit to appropriate water for beneficial use regarding the above-mentioned Water Right, File No. 21,841 (the "Water Right"), finds that the changes requested in the Change Application are reasonable and will not impair existing rights, that such changes relate to the same local source of supply, and that the Change Application should be and is hereby approved pursuant to K.S.A. 82a-708b and as provided herein.

This approval order (the "Change Approval") is attached as an exhibit to, is incorporated in, and is subject to the terms of that certain Master Order Contingently Approving Change Applications Regarding R9 Water Rights (the "Master Order"), issued by the Chief Engineer concurrently with this Change Approval. The effective date of the changes approved herein for the Water Right shall be as provided in the Master Order. Upon effectiveness as provided in the Master Order:

1. The authorized use made of water for the Water Right shall be:

Municipal Use.

and the authorized locations of the places of use shall be those that are specifically described in **Appendix F** to the Master Order,

and the location of the point of diversion for the Water Right shall be authorized from one (1) well located as follows:

one (1) well (Well F) located in the Northwest Quarter of the Southeast Quarter of the Northeast Quarter (NW1/4SE1/4NE1/4) of Section 4, more particularly described as being near a point 4.545 feet North and 1.311 feet West of the Southeast corner of said section. in a quantity not to exceed 63.541 million gallons (195 acre-feet) of groundwater per calendar year at a diversion rate not in excess of 890 gallons per minute (1.98 c.f.s.), Township 26 South, Range 19 West, Edwards County, Kansas,

to be completed within the mapped boundaries as shown on the maps marked Exhibits N and O accompanying the Change Application, and pursuant to the Master Order.

File No. 21,841 Page No. 2

2. The following additional conditions of this Change Approval also shall apply to this Water Right:

- a. Installation of the works for diversion of water shall be completed on or before December 31, 2029, or within any authorized extension of time granted by the Chief Engineer for good cause shown. The Water Right owner shall notify the Chief Engineer when construction of the diversion works has been completed.
- b. All wells with a diversion rate of 100 gallons per minute or more drilled under the authority of this Change Approval shall have a tube or other device installed in a manner acceptable to, and in accordance with, specifications adopted by the Chief Engineer. This tube or device shall be suitable for making water level measurements and shall be maintained in a condition satisfactory to the Chief Engineer.
- c. The Water Right owner shall submit to the Chief Engineer a copy of the well log required by the Kansas Department of Health and Environment under the authority of K.S.A. 82a-1212, currently form WWC-5, within 30 days following the drilling of the well at the location authorized herein.
- d. All diversion works into which any type of chemical or other foreign substance will be injected into the water pumped from the diversion works shall be equipped with an in-line, automatic, quick-closing check valve capable of preventing pollution of the source of the water supply. The type of valve installed shall meet specifications adopted by the Chief Engineer and shall be maintained in an operating condition satisfactory to the Chief Engineer.
- e. Prior to the use of water, the Water Right owner shall properly install an acceptable water meter on the diversion works authorized for this Water Right, in strict accordance with K.A.R. 5-1-4 through 5-1-12. The Water Right owner shall notify the Chief Engineer when installation of the water meter has been completed. The Water Right owner shall maintain the water meter in an operating condition satisfactory to the Chief Engineer at all times during diversion of water and shall maintain records from which the total quantity of water diverted may be determined. The Water Right owner shall also annually report to the Chief Engineer the reading of said water meter and the total quantity of water diverted. Such records shall be furnished to the Chief Engineer by March 1 following the end of each calendar year.
- 3. Further, the following Limitations (as that term is defined in the Master Order) shall apply to this Water Right, for which Limitations the Chief Engineer specifically retains jurisdiction and authority to review and modify, as provided in the Master Order:

As provided in the Master Order, the authorized quantity of water for municipal use under this Water Right is subject to a Limitation such that when this Water Right is combined with Water Right, File Nos.: 21,729-D1; 21,729-D2; 21,730; 21,731; 21,732-D1; 21,732-D2; 21,733; 21,734; 21,842; 22,325; 22,326; 22,327; 22,329; 22,330; 22,331; 22,332; 22,333; 22,334; 22,335; 22,338; 22,339; 22,340; 22,341; 22,342; 22,343; 22,345; 22,346; 27,760; 29,816; 30,083; and 30,084 the water used shall not exceed a rolling ten-year aggregate Limitation of 15,640.848 million gallons (48,000 acre-feet) during any, each, and every ten (10) consecutive calendar years (the "Ten-Year Rolling Aggregate Limitation" as defined in the Master Order) at the places of use authorized herein.

File No. 21,841 Page No. 3

As provided in the Master Order, the authorized quantity of water for municipal use under this Water Right is subject to a Limitation such that when this Water Right is combined with Vested Right, File No. RS 008; and Water Right, File Nos. 206; 1,267; 1,861; 17,586; 17,587; 21,729-D1; 21,729-D2; 21,730; 21,731; 21,732-D1; 21,732-D2; 21,733; and 21,734 the water used shall not exceed 600.000 million gallons (1,841.3 acre-feet) per calendar year (the "Reasonable-Need Limitation" for the City of Russell, as such term is defined and calculated in the Master Order).

As provided in the Master Order, the authorized quantity of water for municipal use under this Water Right is subject to a Limitation such that when this Water Right is combined with Vested Right, File No. EL 002 and Water Right; File Nos. 1,248; 5,757; 18,857; 18,858; 21,729-D1; 21,729-D2; 21,730; 21,732-D1; 21,732-D2; 21,733 and 21,734 the water used shall not exceed 1,847.650 million gallons (5,670.23 acre-feet) per calendar year (the "Reasonable-Need Limitation" for the City of Hays, as such term is defined and calculated in the Master Order).

- 4. In all other respects, the Certificate, as modified and amended by the aforementioned orders, including the Master Order, remains as issued.
- 5. This Change Approval is contingent and conditioned upon the terms of the Master Order and will not become effective unless and until such time as the Master Order becomes effective.
- 6. Any person who is aggrieved by this Change Approval may file a petition for administrative review by the Secretary pursuant to K.S.A. 82a-708b, K.S.A. 2016 Supp. 82a-1901, and K.S.A. 77-527. K.S.A. 2016 Supp. 82a-1901 applies because the proceeding regarding this matter began before the 2017 amendments became effective. Any petition for administrative review by the Secretary must include a statement of its basis as provided in K.S.A. 77-527(c). This Change Approval will become a final order, without further notice, unless a petition for administrative review by the Secretary pursuant to K.S.A. 82a-708b, K.S.A. 2016 Supp. 82a-1901, and K.S.A. 77-527 is filed within 15 days after the date of service shown on the Certificate of Service. Any request for administrative review by the Secretary must be in writing and submitted to the attention of:

Chief Legal Counsel, Kansas Department of Agriculture, 1320 Research Park Drive, Manhattan, Kansas 66502, Fax: (785) 564-6777,

with copies to those shown in the Certificate of Service.

Dated at Ma	ınhattan, Kans	as, this 27th day of March , 2019.
		white White and wall
		David W. Barfield, P.E. Chief Engineer Division of Water Resources Division of Agriculture
		Division of Water Resources Kansas Department of Agriculture
State of Kansas)) SS	THE TOP OF PARTMENT OF PARTMENT OF THE PARTMEN
County of Riley)	

The foregoing instrument was acknowledged before me this 27th day of March , 2019, by David W. Barfield, P.E., Chief Engineer, Division of Water Resources, Kansas Department of Agriculture.

KAREN HUNTER
My Appointment Expires
October 24, 2022

Notary Public

On this 26 day of Coch 2019, I hereby certify that the attached original Approval of Application to Change the Place of Use, the Point of Diversion and the Use Made of the Water Under an Existing Water Right, Water Right, File No. 21,7841, dated Coch 27, 2019, was mailed postage prepaid, first class, US mail to the following:

CITY OF HAYS City Hall, 16th & Main P.O. Box 490 Hays, KS 67601

With photocopies to:

Jon Quinday, City Manager CITY OF RUSSELL 133 W. 8th Street P.O. Box 112 Russell, KS 67665

David M. Traster FOULSTON SIEFKIN LLP 1551 N. Waterfront Parkway, Suite 100 Wichita, Kansas 67206-4466

Daniel J. Buller FOULSTON SIEFKIN LLP 9225 Indian Creek Parkway, Suite 600 Overland Park, Kansas 66210

John T. Bird Todd Powell GLASSMAN BIRD AND POWELL, LLP Attention: Attorneys for the City of Hays, Kansas 200 West Thirteenth Street Hays, KS 67601-0727

Kenneth L. Cole WOELK & COLE 4 S. Kansas St. P.O. Box 431 Russell, KS 67665-0431

Stafford Field Office Stockton Field Office Big Bend Groundwater Management District No. 5

KDA Staff

KANSAS DEPARTMENT OF AGRICULTURE Mike Beam, Acting Secretary of Agriculture

DIVISION OF WATER RESOURCESDavid W. Barfield, Chief Engineer

APPROVAL OF APPLICATION TO CHANGE THE PLACE OF USE, THE POINT OF DIVERSION AND THE USE MADE OF THE WATER UNDER AN EXISTING WATER RIGHT

WATER RIGHT FILE NO. 21,842

The Chief Engineer, Division of Water Resources, Kansas Department of Agriculture, after due consideration of the written Application for Approval to Change the Place of Use, the Point of Diversion or the Use Made of the Water Under an Existing Water Right, submitted by Toby Dougherty, City Manager, on behalf of the City of Hays, 1507 Main Street, Hays, Kansas 67601, and by Jon Quinday, City Manager, on behalf of the City of Russell, 133 W. 8th Street, Russell, Kansas 67665, and received in this office on June 26, 2015, as amended (the "Change Application"), for approval of changes in the location of the place of use, the point of diversion, and the use made of water under the Certificate of Appropriation issued on May 10, 1988 (the "Certificate"), pursuant to the application for permit to appropriate water for beneficial use regarding the above-mentioned Water Right, File No. 21,842 (the "Water Right"), finds that the changes requested in the Change Application are reasonable and will not impair existing rights, that such changes relate to the same local source of supply, and that the Change Application should be and is hereby approved pursuant to K.S.A. 82a-708b and as provided herein.

This approval order (the "Change Approval") is attached as an exhibit to, is incorporated in, and is subject to the terms of that certain Master Order Contingently Approving Change Applications Regarding R9 Water Rights (the "Master Order"), issued by the Chief Engineer concurrently with this Change Approval. The effective date of the changes approved herein for the Water Right shall be as provided in the Master Order. Upon effectiveness as provided in the Master Order:

1. The authorized use made of water for the Water Right shall be:

Municipal Use,

and the authorized locations of the places of use shall be those that are specifically described in **Appendix F** to the Master Order,

and the location of the point of diversion for the Water Right shall be authorized from one (1) well located as follows:

one (1) well (Well E) located in the Northwest Quarter of the Southeast Quarter of the Southeast Quarter (NW1/4SE1/4SE1/4) of Section 5, more particularly described as being near a point 1,577 feet North and 901 feet West of the Southeast corner of said section, in a quantity not to exceed 63.541 million gallons (195 acre-feet) of groundwater per calendar year at a diversion rate not in excess of 900 gallons per minute (2.01 c.f.s.), Township 26 South, Range 19 West, Edwards County, Kansas,

to be completed within the mapped boundaries as shown on the maps marked Exhibits M and N accompanying the Change Application, and pursuant to the Master Order.

File No. 21,842 Page No. 2

2. The following additional conditions of this Change Approval also shall apply to this Water Right:

- a. Installation of the works for diversion of water shall be completed on or before December 31, 2029, or within any authorized extension of time granted by the Chief Engineer for good cause shown. The Water Right owner shall notify the Chief Engineer when construction of the diversion works has been completed.
- b. All wells with a diversion rate of 100 gallons per minute or more drilled under the authority of this Change Approval shall have a tube or other device installed in a manner acceptable to, and in accordance with, specifications adopted by the Chief Engineer. This tube or device shall be suitable for making water level measurements and shall be maintained in a condition satisfactory to the Chief Engineer.
- c. The Water Right owner shall submit to the Chief Engineer a copy of the well log required by the Kansas Department of Health and Environment under the authority of K.S.A. 82a-1212, currently form WWC-5, within 30 days following the drilling of the well at the location authorized herein.
- d. All diversion works into which any type of chemical or other foreign substance will be injected into the water pumped from the diversion works shall be equipped with an in-line, automatic, quick-closing check valve capable of preventing pollution of the source of the water supply. The type of valve installed shall meet specifications adopted by the Chief Engineer and shall be maintained in an operating condition satisfactory to the Chief Engineer.
- e. Prior to the use of water, the Water Right owner shall properly install an acceptable water meter on the diversion works authorized for this Water Right, in strict accordance with K.A.R. 5-1-4 through 5-1-12. The Water Right owner shall notify the Chief Engineer when installation of the water meter has been completed. The Water Right owner shall maintain the water meter in an operating condition satisfactory to the Chief Engineer at all times during diversion of water and shall maintain records from which the total quantity of water diverted may be determined. The Water Right owner shall also annually report to the Chief Engineer the reading of said water meter and the total quantity of water diverted. Such records shall be furnished to the Chief Engineer by March 1 following the end of each calendar year.
- 3. Further, the following Limitations (as that term is defined in the Master Order) shall apply to this Water Right, for which Limitations the Chief Engineer specifically retains jurisdiction and authority to review and modify, as provided in the Master Order:

As provided in the Master Order, this Water Right's rate of diversion from the well described as (Well E) located in the Northwest Quarter of the Southeast Quarter of the Southeast Quarter (NW¼SE¼SE¼) of Section 5, more particularly described as being near a point 1,577 feet North and 901 feet West of the Southeast corner of said section Township 26 South, Range 19 West, Edwards County, Kansas, is subject to a Limitation such that the rate of diversion shall not exceed 1,270 gallons per minute (2.83 c.f.s.), when this Water Right is combined with Water Right, File No. 21,734, for municipal use.

File No. 21,842 Page No. 3

As provided in the Master Order, the authorized quantity of water for municipal use under this Water Right is subject to a Limitation such that when this Water Right is combined with Water Right, File Nos.: 21,729-D1; 21,729-D2; 21,730; 21,731; 21,732-D1; 21,732-D2; 21,733; 21,734; 21,841; 22,325; 22,326; 22,327; 22,329; 22,330; 22,331; 22,332; 22,333; 22,334; 22,335; 22,338; 22,339; 22,340; 22,341; 22,342; 22,343; 22,345; 22,346; 27,760; 29,816; 30,083; and 30,084 the water used shall not exceed a rolling ten-year aggregate Limitation of 15,640.848 million gallons (48,000 acre-feet) during any, each, and every ten (10) consecutive calendar years (the "Ten-Year Rolling Aggregate Limitation" as defined in the Master Order) at the places of use authorized herein.

As provided in the Master Order, the authorized quantity of water for municipal use under this Water Right is subject to a Limitation, such that when this Water Right is combined with Vested Right, File No. RS 008; and Water Right, File Nos. 206; 1,267; 1,861; 17,586; 17,587; 21,729-D1; 21,729-D2; 21,730; 21,731; 21,732-D1; 21;732-D2; 21,733; 21,734; and 21,841 the water used shall not exceed 600.000 million gallons (1,841.3 acre-feet) per calendar year (the "Reasonable-Need Limitation" for the City of Russell, as such term is defined and calculated in the Master Order).

As provided in the Master Order, the authorized quantity of water for municipal use under this Water Right is subject to a Limitation such that when this Water Right is combined with Vested Right, File No. EL 002 and Water Right, File Nos. 1,248; 5,757; 18,857; 18,858; 21,729-D1; 21,729-D2; 21,730; 21,731; 21,732-D1; 21,732-D2; 21,733; 21,734; and 21,841 the water used shall not exceed 1,847.650 million gallons (5,670.23 acre-feet) per calendar year (the "Reasonable-Need Limitation" for the City of Hays, as such term is defined and calculated in the Master Order).

- 4. In all other respects, the Certificate, as modified and amended by the aforementioned orders, including the Master Order, remains as issued.
- 5. This Change Approval is contingent and conditioned upon the terms of the Master Order and will not become effective unless and until such time as the Master Order becomes effective.
- 6. Any person who is aggrieved by this Change Approval may file a petition for administrative review by the Secretary pursuant to K.S.A. 82a-708b, K.S.A. 2016 Supp. 82a-1901, and K.S.A. 77-527. K.S.A. 2016 Supp. 82a-1901 applies because the proceeding regarding this matter began before the 2017 amendments became effective. Any petition for administrative review by the Secretary must include a statement of its basis as provided in K.S.A. 77-527(c). This Change Approval will become a final order, without further notice, unless a petition for administrative review by the Secretary pursuant to K.S.A. 82a-708b, K.S.A. 2016 Supp. 82a-1901, and K.S.A. 77-527 is filed within 15 days after the date of service shown on the Certificate of Service. Any request for administrative review by the Secretary must be in writing and submitted to the attention of:

Chief Legal Counsel, Kansas Department of Agriculture, 1320 Research Park Drive, Manhattan, Kansas 66502, Fax: (785) 564-6777,


with copies to those shown in the Certificate of Service.

Dated at Manhattan, Kansas, this 27th day of March, 2019.

DAVID W. BARFIELD) and in Berlind
DAVID W. BARFIELD CHIEF ENGINEER CHIEF ENGINEER	David W. Barfield, P.E. Chief Engineer Division of Water Resources ansas Department of Agriculture

State of Kansas)
) SS
County of Riley)

The foregoing instrument was acknowledged before me this 27th day of March , 2019, by David W. Barfield, P.E., Chief Engineer, Division of Water Resources, Kansas Department of Agriculture.



On this 28 day of 1000 2019, I hereby certify that the attached original Approval of Application to Change the Place of Use, the Point of Diversion and the Use Made of the Water Under an Existing Water Right, Water Right, File No. 21,842, dated 17 , 2019, was mailed postage prepaid, first class, US mail to the following:

Toby Dougherty, City Manager CITY OF HAYS City Hall, 16th & Main P.O. Box 490 Hays, KS 67601

With photocopies to:

Jon Quinday, City Manager CITY OF RUSSELL 133 W. 8th Street P.O. Box 112 Russell, KS 67665

David M. Traster FOULSTON SIEFKIN LLP 1551 N. Waterfront Parkway, Suite 100 Wichita, Kansas 67206-4466

Daniel J. Buller FOULSTON SIEFKIN LLP 9225 Indian Creek Parkway, Suite 600 Overland Park, Kansas 66210

John T. Bird Todd Powell GLASSMAN BIRD AND POWELL, LLP Attention: Attorneys for the City of Hays, Kansas 200 West Thirteenth Street Hays, KS 67601-0727

Kenneth L. Cole WOELK & COLE 4 S. Kansas St. P.O. Box 431 Russell, KS 67665-0431

Stafford Field Office Stockton Field Office Big Bend Groundwater Management District No. 5

KDA Staff

KANSAS DEPARTMENT OF AGRICULTURE Mike Beam, Acting Secretary of Agriculture

DIVISION OF WATER RESOURCES
David W. Barfield, Chief Engineer

APPROVAL OF APPLICATION TO CHANGE THE PLACE OF USE, THE POINT OF DIVERSION AND THE USE MADE OF THE WATER UNDER AN EXISTING WATER RIGHT

WATER RIGHT FILE NO. 22,325

The Chief Engineer, Division of Water Resources, Kansas Department of Agriculture, after due consideration of the written Application for Approval to Change the Place of Use, the Point of Diversion or the Use Made of the Water Under an Existing Water Right, submitted by Toby Dougherty, City Manager, on behalf of the City of Hays, 1507 Main Street, Hays, Kansas 67601, and by Jon Quinday, City Manager, on behalf of the City of Russell, 133 W. 8th Street, Russell, Kansas 67665, and received in this office on June 26, 2015, as amended (the "Change Application"), for approval of changes in the location of the place of use, the point of diversion, and the use made of water under the Certificate of Appropriation issued on June 11, 1987 (the "Certificate"), pursuant to the application for permit to appropriate water for beneficial use regarding the above-mentioned Water Right, File No. 22,325 (the "Water Right"), as modified and amended by the order of the Chief Engineer dated March 9, 1988, approving the application to change the place of use, the order of the Chief Engineer dated February 2, 1990, approving the application to change the location of the point of diversion and the order of the Chief Engineer in the matter of the authorized points of diversion, finds that the changes requested in the Change Application are reasonable and will not impair existing rights, that such changes relate to the same local source of supply, and that the Change Application should be and is hereby approved pursuant to K.S.A. 82a-708b and as provided herein.

This approval order (the "Change Approval") is attached as an exhibit to, is incorporated in, and is subject to the terms of that certain Master Order Contingently Approving Change Applications Regarding R9 Water Rights (the "Master Order"), issued by the Chief Engineer concurrently with this Change Approval. The effective date of the changes approved herein for the Water Right shall be as provided in the Master Order. Upon effectiveness as provided in the Master Order:

1. The authorized use made of water for the Water Right shall be:

Municipal Use,

and the authorized locations of the places of use shall be those that are specifically described in **Appendix F** to the Master Order,

and the location of the point of diversion for the Water Right shall be authorized from one (1) well located as follows:

one (1) well (Well I) located in the Southeast Quarter of the Northeast Quarter of the Northwest Quarter (SE¼NE½NW¼) of Section 1, more particularly described as being near a point 5,034 feet North and 2,790 feet West of the Southeast corner of said section, in a quantity not to exceed 60.608 million gallons (186 acre-feet) of groundwater per calendar year at a diversion rate not in excess of 805 gallons per minute (1.79 c.f.s.), Township 26 South, Range 20 West, Edwards County, Kansas,

File No. 22,325 Page No. 2

to be completed within the mapped boundaries as shown on the maps marked Exhibits Q and R accompanying the Change Application, and pursuant to the Master Order.

- 2. Due to the aforementioned changes, the Water Right shall be reduced to a total authorized rate of diversion not to exceed 805 gallons per minute (1.79 c.f.s.).
- 3. Due to the aforementioned changes, this Change Approval removes the following Limitation, (as that term is defined in the Master Order), on the rate of diversion for the Water Right, which Limitation is set forth as follows in the Certificate:

This appropriation right is further limited to a diversion rate which when the wells operate simultaneously will provide a diversion rate not in excess of 1,000 gallons per minute (2.23 c.f.s.) for irrigation use on the property described herein.

- 4. The following additional conditions of this Change Approval also shall apply to this Water Right:
 - a. Installation of the works for diversion of water shall be completed on or before December 31, 2029, or within any authorized extension of time granted by the Chief Engineer for good cause shown. The Water Right owner shall notify the Chief Engineer when construction of the diversion works has been completed.
 - b. All wells with a diversion rate of 100 gallons per minute or more drilled under the authority of this Change Approval shall have a tube or other device installed in a manner acceptable to, and in accordance with, specifications adopted by the Chief Engineer. This tube or device shall be suitable for making water level measurements and shall be maintained in a condition satisfactory to the Chief Engineer.
 - c. The Water Right owner shall submit to the Chief Engineer a copy of the well log required by the Kansas Department of Health and Environment under the authority of K.S.A. 82a-1212, currently form WWC-5, within 30 days following the drilling of the well at the location authorized herein.
 - d. All diversion works into which any type of chemical or other foreign substance will be injected into the water pumped from the diversion works shall be equipped with an in-line, automatic, quick-closing check valve capable of preventing pollution of the source of the water supply. The type of valve installed shall meet specifications adopted by the Chief Engineer and shall be maintained in an operating condition satisfactory to the Chief Engineer.
 - e. Prior to the use of water, the Water Right owner shall properly install an acceptable water meter on the diversion works authorized for this Water Right, in strict accordance with K.A.R. 5-1-4 through 5-1-12. The Water Right owner shall notify the Chief Engineer when installation of the water meter has been completed. The Water Right owner shall maintain the water meter in an operating condition satisfactory to the Chief Engineer at all times during diversion of water and shall maintain records from which the total quantity of water diverted may be determined. The Water Right owner shall also annually report to the Chief Engineer the reading of said water meter and the total quantity of water diverted. Such records shall be furnished to the Chief Engineer by March 1 following the end of each calendar year.

File No. 22,325 Page No. 3

5. Further, the following Limitations shall apply to this Water Right, for which Limitations the Chief Engineer specifically retains jurisdiction and authority to review and modify, as provided in the Master Order:

As provided in the Master Order, the authorized quantity of water for municipal use under this Water Right is subject to a Limitation such that when this Water Right is combined with Water Right, File Nos.: 21,729-D1; 21,729-D2; 21,730; 21,731; 21,732-D1; 21,732-D2; 21,733; 21,734; 21,841; 21,842; 22,326; 22,327; 22,329; 22,330; 22,331; 22,332; 22,333; 22,334; 22,335; 22,338; 22,338; 22,339; 22,340; 22,341; 22,342; 22,343; 22,345; 22,346; 27,760; 29,816; 30,083; and 30,084 the water used shall not exceed a rolling ten-year aggregate Limitation of 15,640.848 million gallons (48,000 acre-feet) during any, each, and every ten (10) consecutive calendar years (the "Ten-Year Rolling Aggregate Limitation" as defined in the Master Order) at the places of use authorized herein.

As provided in the Master Order, the authorized quantity of water for municipal use under this Water Right is subject to a Limitation such that when this Water Right is combined with Vested Right, File No. RS 008; and Water Right, File Nos. 206; 1,267; 1,861; 17,586; 17,587; 21,729-D1; 21,729-D2; 21,730; 21,731; 21,732-D1; 21;732-D2; 21,733; 21,734; 21,841; and 21,842 the water used shall not exceed 600.000 million gallons (1,841.3 acrefeet) per calendar year (the "Reasonable-Need Limitation" for the City of Russell, as such term is defined and calculated in the Master Order).

As provided in the Master Order, the authorized quantity of water for municipal use under this Water Right is subject to a Limitation such that when this Water Right is combined with Vested Right, File No. EL 002 and Water Right, File Nos. 1,248; 5,757; 18,857; 18,858; 21,729-D1; 21,729-D2; 21,730; 21,731; 21,732-D1; 21,732-D2; 21,733; 21,734; 21,841; and 21,842 the water used shall not exceed 1,847.650 million gallons (5,670.23 acre-feet) per calendar year (the "Reasonable-Need Limitation" for the City of Hays, as such term is defined and calculated in the Master Order).

- 6. In all other respects, the Certificate, as modified and amended by the aforementioned orders, including the Master Order, remains as issued.
- 7. This Change Approval is contingent and conditioned upon the terms of the Master Order and will not become effective unless and until such time as the Master Order becomes effective.
- 8. Any person who is aggrieved by this Change Approval may file a petition for administrative review by the Secretary pursuant to K.S.A. 82a-708b, K.S.A. 2016 Supp. 82a-1901, and K.S.A. 77-527. K.S.A. 2016 Supp. 82a-1901 applies because the proceeding regarding this matter began before the 2017 amendments became effective. Any petition for administrative review by the Secretary must include a statement of its basis as provided in K.S.A. 77-527(c). This Change Approval will become a final order, without further notice, unless a petition for administrative review by the Secretary pursuant to K.S.A. 82a-708b, K.S.A. 2016 Supp. 82a-1901, and K.S.A. 77-527 is filed within 15 days after the date of service shown on the Certificate of Service. Any request for administrative review by the Secretary must be in writing and submitted to the attention of:

Chief Legal Counsel, Kansas Department of Agriculture, 1320 Research Park Drive, Manhattan, Kansas 66502, Fax: (785) 564-6777,

Dated at Mar	nhattan, Kans	as, this 27th day of March , 2019.
		WATER RESOLUTION
		in the second was and was
		David W. Barfield, P.E.
		Chief Engineer Chief Engineer Chief Engineer Chief Engineer
		Kansas Department of Agriculture
04-4	`	Mansas Department of Agriculture
State of Kansas)	FARTMENT Of Market
) SS	ANTICON TO MANAGEMENT OF THE PROPERTY OF THE P
County of Riley)	

The foregoing instrument was acknowledged before me this 27th day of March , 2019, by David W. Barfield, P.E., Chief Engineer, Division of Water Resources, Kansas Department of Agriculture.

KAREN HUNTER
My Appointment Expires
October 24, 2022
Notary Public

On this 28 day of Mount 2019, I hereby certify that the attached original Approval of Application to Change the Place of Use, the Point of Diversion and the Use Made of the Water Under an Existing Water Right, Water Right, File No. 22,325, dated 77, 2019, was mailed postage prepaid, first class, US mail to the following:

Toby Dougherty, City Manager CITY OF HAYS City Hall, 16th & Main P.O. Box 490 Hays, KS 67601

With photocopies to:

Jon Quinday, City Manager CITY OF RUSSELL 133 W. 8th Street P.O. Box 112 Russell, KS 67665

David M. Traster FOULSTON SIEFKIN LLP 1551 N. Waterfront Parkway, Suite 100 Wichita, Kansas 67206-4466

Daniel J. Buller FOULSTON SIEFKIN LLP 9225 Indian Creek Parkway, Suite 600 Overland Park, Kansas 66210

John T. Bird Todd Powell GLASSMAN BIRD AND POWELL, LLP Attention: Attorneys for the City of Hays, Kansas 200 West Thirteenth Street Hays, KS 67601-0727

Stafford Field Office Stockton Field Office Big Bend Groundwater Management District No. 5

KDA Staff

KANSAS DEPARTMENT OF AGRICULTURE Mike Beam, Acting Secretary of Agriculture

DIVISION OF WATER RESOURCESDavid W. Barfield, Chief Engineer

APPROVAL OF APPLICATION TO CHANGE THE PLACE OF USE, THE POINT OF DIVERSION OR THE USE MADE OF THE WATER UNDER AN EXISTING WATER RIGHT

WATER RIGHT FILE NO. 22,326

The Chief Engineer, Division of Water Resources, Kansas Department of Agriculture, after due consideration of the written Application for Approval to Change the Place of Use, the Point of Diversion or the Use Made of the Water Under an Existing Water Right, submitted by Toby Dougherty, City Manager, on behalf of the City of Hays, 1507 Main Street, Hays, Kansas 67601, and by Jon Quinday, City Manager, on behalf of the City of Russell, 133 W. 8th Street, Russell, Kansas 67665, and received in this office on June 26, 2015, as amended (the "Change Application"), for approval of changes in the location of the place of use, the point of diversion, and the use made of water under the Certificate of Appropriation issued on June 11, 1987 (the "Certificate"), pursuant to the application for permit to appropriate water for beneficial use regarding the above-mentioned Water Right, File No. 22,326 (the "Water Right"), finds that the changes requested in the Change Application are reasonable and will not impair existing rights, that such changes relate to the same local source of supply, and that the Change Application should be and is hereby approved pursuant to K.S.A. 82a-708b and as provided herein.

This approval order (the "Change Approval") is attached as an exhibit to, is incorporated in, and is subject to the terms of that certain Master Order Contingently Approving Change Applications Regarding R9 Water Rights (the "Master Order"), issued by the Chief Engineer concurrently with this Change Approval. The effective date of the changes approved herein for the Water Right shall be as provided in the Master Order. Upon effectiveness as provided in the Master Order:

1. The authorized use made of water for the Water Right shall be:

Municipal Use,

the authorized locations of the places of use for the Water Right shall be:
and the authorized locations of the places of use shall be those that are specifically described in **Appendix F** to the Master Order,

and the location of the point of diversion for the Water Right shall be authorized from one (1) well located as follows:

one (1) well (Well I) located in the Southeast Quarter of the Northeast Quarter of the Northwest Quarter (SE¼NE½NW¼) of Section 1, more particularly described as being near a point 5,034 feet North and 2,790 feet West of the Southeast corner of said section, in a quantity not to exceed 61.260 million gallons (188 acre-feet) of groundwater per calendar year at a diversion rate not in excess of 805 gallons per minute (1.79 c.f.s.), Township 26 South, Range 20 West, Edwards County, Kansas,

to be completed within the mapped boundaries as shown on the maps marked Exhibits Q and R accompanying the Change Application, and pursuant to the Master Order.

File No. 22,326 Page No. 2

2. Due to the aforementioned changes, the Water Right shall be reduced to a total authorized rate of diversion not to exceed 805 gallons per minute (1.79 c.f.s.).

3. Due to the aforementioned changes, this Change Approval removes the following Limitation, (as that term is defined in the Master Order), on the rate of diversion for the Water Right, which Limitation is set forth as follows in the Certificate:

This appropriation right is further limited to a diversion rate which when the wells operate simultaneously will provide a diversion rate not in excess of 1,000 gallons per minute (2.23 c.f.s.) for irrigation use on the property described herein.

- 4. The following additional conditions of this Change Approval also shall apply to this Water Right:
 - a. Installation of the works for diversion of water shall be completed on or before December 31, 2029, or within any authorized extension of time granted by the Chief Engineer for good cause shown. The Water Right owner shall notify the Chief Engineer when construction of the diversion works has been completed.
 - b. All wells with a diversion rate of 100 gallons per minute or more drilled under the authority of this Change Approval shall have a tube or other device installed in a manner acceptable to, and in accordance with, specifications adopted by the Chief Engineer. This tube or device shall be suitable for making water level measurements and shall be maintained in a condition satisfactory to the Chief Engineer.
 - c. The Water Right owner shall submit to the Chief Engineer a copy of the well log required by the Kansas Department of Health and Environment under the authority of K.S.A. 82a-1212, currently form WWC-5, within 30 days following the drilling of the well at the location authorized herein.
 - d. All diversion works into which any type of chemical or other foreign substance will be injected into the water pumped from the diversion works shall be equipped with an in-line, automatic, quick-closing check valve capable of preventing pollution of the source of the water supply. The type of valve installed shall meet specifications adopted by the Chief Engineer and shall be maintained in an operating condition satisfactory to the Chief Engineer.
 - e. Prior to the use of water, the Water Right owner shall properly install an acceptable water meter on the diversion works authorized for this Water Right, in strict accordance with K.A.R. 5-1-4 through 5-1-12. The Water Right owner shall notify the Chief Engineer when installation of the water meter has been completed. The Water Right owner shall maintain the water meter in an operating condition satisfactory to the Chief Engineer at all times during diversion of water and shall maintain records from which the total quantity of water diverted may be determined. The Water Right owner shall also annually report to the Chief Engineer the reading of said water meter and the total quantity of water diverted. Such records shall be furnished to the Chief Engineer by March 1 following the end of each calendar year.
- 5. Further, the following Limitations shall apply to this Water Right, for which Limitations the Chief Engineer specifically retains jurisdiction and authority to review and modify, as provided in the Master Order:

File No. 22,326 Page No. 3

As provided in the Master Order, this Water Right is subject to a Limitation such that when this Water Right is combined with Water Right, File No. 22,325, the total rate of diversion shall not exceed 805 gallons per minute (1.79 c.f.s.) for municipal use from the point of diversion authorized herein.

As provided in the Master Order, the authorized quantity of water for municipal use under this Water Right is subject to a Limitation such that when this Water Right is combined with Water Right, File Nos.: 21,729-D1; 21,729-D2; 21,730; 21,731; 21,732-D1; 21,732-D2; 21,733; 21,734; 21,841; 21,842; 22,325; 22,327; 22,329; 22,330; 22,331; 22,332; 22,333; 22,334; 22,335; 22,338; 22,339; 22,340; 22,341; 22,342; 22,343; 22,345; 22,346; 27,760; 29,816; 30,083; and 30,084 the water used shall not exceed a rolling ten-year aggregate Limitation of 15,640.848 million gallons (48,000 acre-feet) during any, each, and every ten (10) consecutive calendar years (the "Ten-Year Rolling Aggregate Limitation" as defined in the Master Order) at the places of use authorized herein.

As provided in the Master Order, the authorized quantity of water for municipal use under this Water Right is subject to a Limitation such that when this Water Right is combined with Vested Right, File No. RS 008; and Water Right, File Nos. 206; 1,267; 1,861; 17,586; 17,587; 21,729-D1; 21,729-D2; 21,730; 21,731; 21,732-D1; 21;732-D2; 21,733; 21,734; 21,841; 21,842; and 22,325 the water used shall not exceed 600.000 million gallons (1,841.3 acre-feet) per calendar year (the "Reasonable-Need Limitation" for the City of Russell, as such term is defined and calculated in the Master Order).

As provided in the Master Order, the authorized quantity of water for municipal use under this Water Right is subject to a Limitation such that when this Water Right is combined with Vested Right, File No. EL 002 and Water Right, File Nos. 1,248; 5,757; 18,857; 18,858; 21,729-D1; 21,729-D2; 21,730; 21,731; 21,732-D1; 21,732-D2; 21,733; 21,734; 21,841; 21,842; and 22,325 the water used shall not exceed 1,847.650 million gallons (5,670.23 acre-feet) per calendar year (the "Reasonable-Need Limitation" for the City of Hays, as such term is defined and calculated in the Master Order).

- 6. In all other respects, the Certificate, as modified and amended by the aforementioned orders, including the Master Order, remains as issued.
- 7. This Change Approval is contingent and conditioned upon the terms of the Master Order and will not become effective unless and until such time as the Master Order becomes effective.
- 8. Any person who is aggrieved by this Change Approval may file a petition for administrative review by the Secretary pursuant to K.S.A. 82a-708b, K.S.A. 2016 Supp. 82a-1901, and K.S.A. 77-527. K.S.A. 2016 Supp. 82a-1901 applies because the proceeding regarding this matter began before the 2017 amendments became effective. Any petition for administrative review by the Secretary must include a statement of its basis as provided in K.S.A. 77-527(c). This Change Approval will become a final order, without further notice, unless a petition for administrative review by the Secretary pursuant to K.S.A. 82a-708b, K.S.A. 2016 Supp. 82a-1901, and K.S.A. 77-527 is filed within 15 days after the date of service shown on the Certificate of Service. Any request for administrative review by the Secretary must be in writing and submitted to the attention of:

Chief Legal Counsel, Kansas Department of Agriculture, 1320 Research Park Drive, Manhattan, Kansas 66502, Fax: (785) 564-6777, Dated at Manhattan, Kansas, this 27th day of March , 2019.

David W. Barfield, P.E.

Chief Engineer

Chief Engineer

State of Kansas

)

SS

County of Riley

David W. Barfield, P.E.

Chief Engineer

Chief Engineer

County of Riley

The foregoing instrument was acknowledged before me this 27th day of March, 2019, by David W. Barfield, P.E., Chief Engineer, Division of Water Resources, Kansas Department of Agriculture.

KAREN HUNTER
My Appointment Expires
October 24, 2022

Notary Rublic

On this 28 day of \(\), 2019, I hereby certify that the attached original Approval of Application to Change the Place of Use, the Point of Diversion and the Use Made of the Water Under an Existing Water Right, Water Right, File No. 22,326, dated \(\)

Toby Dougherty, City Manager CITY OF HAYS City Hall, 16th & Main P.O. Box 490 Hays, KS 67601

With photocopies to:

Jon Quinday, City Manager CITY OF RUSSELL 133 W. 8th Street P.O. Box 112 Russell, KS 67665

David M. Traster FOULSTON SIEFKIN LLP 1551 N. Waterfront Parkway, Suite 100 Wichita, Kansas 67206-4466

Daniel J. Buller FOULSTON SIEFKIN LLP 9225 Indian Creek Parkway, Suite 600 Overland Park, Kansas 66210

John T. Bird Todd Powell GLASSMAN BIRD AND POWELL, LLP Attention: Attorneys for the City of Hays, Kansas 200 West Thirteenth Street Hays, KS 67601-0727

Kenneth L. Cole WOELK & COLE 4 S. Kansas St. P.O. Box 431 Russell, KS 67665-0431

Stafford Field Office Stockton Field Office Big Bend Groundwater Management District No. 5

Horan KDA Staff

KANSAS DEPARTMENT OF AGRICULTURE

Mike Beam, Acting Secretary of Agriculture

DIVISION OF WATER RESOURCES
David W. Barfield, Chief Engineer

APPROVAL OF APPLICATION TO CHANGE THE PLACE OF USE, THE POINT OF DIVERSION AND THE USE MADE OF THE WATER UNDER AN EXISTING WATER RIGHT

WATER RIGHT FILE NO. 22,327

The Chief Engineer, Division of Water Resources, Kansas Department of Agriculture, after due consideration of the written Application for Approval to Change the Place of Use, the Point of Diversion or the Use Made of the Water Under an Existing Water Right, submitted by Toby Dougherty, City Manager, on behalf of the City of Hays, 1507 Main Street, Hays, Kansas 67601, and by Jon Quinday, City Manager, on behalf of the City of Russell, 133 W. 8th Street, Russell, Kansas 67665, and received in this office on June 26, 2015, as amended (the "Change Application"), for approval of changes in the location of the place of use, the point of diversion, and the use made of water under the Certificate of Appropriation issued on June 17, 1987 (the "Certificate"), pursuant to the application for permit to appropriate water for beneficial use regarding the above-mentioned Water Right, File No. 22,327 (the "Water Right"), finds that the changes requested in the Change Application are reasonable and will not impair existing rights, that such changes relate to the same local source of supply, and that the Change Application should be and is hereby approved pursuant to K.S.A. 82a-708b and as provided herein.

This approval order (the "Change Approval") is attached as an exhibit to, is incorporated in, and is subject to the terms of that certain Master Order Contingently Approving Change Applications Regarding R9 Water Rights (the "Master Order"), issued by the Chief Engineer concurrently with this Change Approval. The effective date of the changes approved herein for the Water Right shall be as provided in the Master Order. Upon effectiveness as provided in the Master Order:

1. The authorized use made of water for the Water Right shall be:

Municipal Use,

and the authorized locations of the places of use shall be those that are specifically described in **Appendix F** to the Master Order,

and the location of the point of diversion for the Water Right shall be authorized from one (1) well located as follows:

one (1) well (Well I) located in the Southeast Quarter of the Northeast Quarter of the Northwest Quarter (SE¼NE¼NW¼) of Section 1, more particularly described as being near a point 5,034 feet North and 2,790 feet West of the Southeast corner of said section, in a quantity not to exceed 47.509 million gallons (145.8 acre-feet) of groundwater per calendar year at a diversion rate not in excess of 805 gallons per minute (1.79 c.f.s.), Township 26 South, Range 20 West, Edwards County, Kansas,

to be completed within the mapped boundaries as shown on the maps marked Exhibits Q and R accompanying the Change Application, and pursuant to the Master Order.

File No. 22,327 Page No. 2

2. Due to the aforementioned changes, the Water Right shall be reduced to a total authorized rate of diversion not to exceed 805 gallons per minute (1.79 c.f.s.).

3. Due to the aforementioned changes, this Change Approval removes the following Limitation, (as that term is defined in the Master Order), on the rate of diversion for the Water Right, which Limitation is set forth as follows in the Certificate:

This appropriation right is further limited to a diversion rate which when the wells operate simultaneously will provide a diversion rate not in excess of 950 gallons per minute (2.12 c.f.s.) for irrigation use on the property described herein.

- 4. The following additional conditions of this Change Approval also shall apply to this Water Right:
 - a. Installation of the works for diversion of water shall be completed on or before December 31, 2029, or within any authorized extension of time granted by the Chief Engineer for good cause shown. The Water Right owner shall notify the Chief Engineer when construction of the diversion works has been completed.
 - b. All wells with a diversion rate of 100 gallons per minute or more drilled under the authority of this Change Approval shall have a tube or other device installed in a manner acceptable to, and in accordance with, specifications adopted by the Chief Engineer. This tube or device shall be suitable for making water level measurements and shall be maintained in a condition satisfactory to the Chief Engineer.
 - c. The Water Right owner shall submit to the Chief Engineer a copy of the well log required by the Kansas Department of Health and Environment under the authority of K.S.A. 82a-1212, currently form WWC-5, within 30 days following the drilling of the well at the location authorized herein.
 - d. All diversion works into which any type of chemical or other foreign substance will be injected into the water pumped from the diversion works shall be equipped with an in-line, automatic, quick-closing check valve capable of preventing pollution of the source of the water supply. The type of valve installed shall meet specifications adopted by the Chief Engineer and shall be maintained in an operating condition satisfactory to the Chief Engineer.
 - e. Prior to the use of water, the Water Right owner shall properly install an acceptable water meter on the diversion works authorized for this Water Right, in strict accordance with K.A.R. 5-1-4 through 5-1-12. The Water Right owner shall notify the Chief Engineer when installation of the water meter has been completed. The Water Right owner shall maintain the water meter in an operating condition satisfactory to the Chief Engineer at all times during diversion of water and shall maintain records from which the total quantity of water diverted may be determined. The Water Right owner shall also annually report to the Chief Engineer the reading of said water meter and the total quantity of water diverted. Such records shall be furnished to the Chief Engineer by March 1 following the end of each calendar year.
- 5. Further, the following Limitations shall apply to this Water Right, for which Limitations the Chief Engineer specifically retains jurisdiction and authority to review and modify, as provided in the Master Order:

File No. 22,327 Page No. 3

As provided in the Master Order, this Water Right is subject to a Limitation such that when this Water Right is combined with Water Right, File Nos. 22,325 and 22,326, the total rate of diversion shall not exceed 805 gallons per minute (1.79 c.f.s.) for municipal use from the point of diversion authorized herein.

As provided in the Master Order, the authorized quantity of water for municipal use under this Water Right is subject to a Limitation such that when this Water Right is combined with Water Right, File Nos.: 21,729-D1; 21,729-D2; 21,730; 21,731; 21,732-D1; 21,732-D2; 21,733; 21,734; 21,841; 21,842; 22,325; 22,326; 22,329; 22,330; 22,331; 22,332; 22,333; 22,334; 22,335; 22,338; 22,339; 22,340; 22,341; 22,342; 22,343; 22,345; 22,346; 27,760; 29,816; 30,083; and 30,084 the water used shall not exceed a rolling ten-year aggregate Limitation of 15,640.848 million gallons (48,000 acre-feet) during any, each, and every ten (10) consecutive calendar years (the "Ten-Year Rolling Aggregate Limitation" as defined in the Master Order) at the places of use authorized herein.

As provided in the Master Order, the authorized quantity of water for municipal use under this Water Right is subject to a Limitation such that when this Water Right is combined with Vested Right, File No. RS 008; and Water Right, File Nos. 206; 1,267; 1,861; 17,586; 17,587; 21,729-D1; 21,729-D2; 21,730; 21,731; 21,732-D1; 21;732-D2; 21,733; 21,734; 21,841; 21,842; 22,325; and 22,326 the water used shall not exceed 600.000 million gallons (1,841.3 acre-feet) per calendar year (the "Reasonable-Need Limitation" for the City of Russell, as such term is defined and calculated in the Master Order).

As provided in the Master Order, the authorized quantity of water for municipal use under this Water Right is subject to a Limitation such that when this Water Right is combined with Vested Right, File No. EL 002 and Water Right, File Nos. 1,248; 5,757; 18,857; 18,858; 21,729-D1; 21,729-D2; 21,730; 21,731; 21,732-D1; 21,732-D2; 21,733; 21,734; 21,841; 21,842; 22,325; and 22,326 the water used shall not exceed 1,847.650 million gallons (5,670.23 acre-feet) per calendar year (the "Reasonable-Need Limitation" for the City of Hays, as such term is defined and calculated in the Master Order).

- 6. In all other respects, the Certificate, as modified and amended by the aforementioned orders, including the Master Order, remains as issued.
- 7. This Change Approval is contingent and conditioned upon the terms of the Master Order and will not become effective unless and until such time as the Master Order becomes effective.
- 8. Any person who is aggrieved by this Change Approval may file a petition for administrative review by the Secretary pursuant to K.S.A. 82a-708b, K.S.A. 2016 Supp. 82a-1901, and K.S.A. 77-527. K.S.A. 2016 Supp. 82a-1901 applies because the proceeding regarding this matter began before the 2017 amendments became effective. Any petition for administrative review by the Secretary must include a statement of its basis as provided in K.S.A. 77-527(c). This Change Approval will become a final order, without further notice, unless a petition for administrative review by the Secretary pursuant to K.S.A. 82a-708b, K.S.A. 2016 Supp. 82a-1901, and K.S.A. 77-527 is filed within 15 days after the date of service shown on the Certificate of Service. Any request for administrative review by the Secretary must be in writing and submitted to the attention of:

Chief Legal Counsel, Kansas Department of Agriculture, 1320 Research Park Drive, Manhattan, Kansas 66502, Fax: (785) 564-6777, Dated at Manhattan, Kansas, this 27th day of March, 2019.

David W. Barfield, P.E.

CHIEF ENGINEER

CHIEF ENGI

The foregoing instrument was acknowledged before me this 27th day of March, 2019, by David W. Barfield, P.E., Chief Engineer, Division of Water Resources, Kansas Department of Agriculture.

KAREN HUNTER
My Appointment Expires
October 24, 2022

Notary Public

On this 26 day of March, 2019, I hereby certify that the attached original Approval of Application to Change the Place of Use, the Point of Diversion and the Use Made of the Water Under an Existing Water Right, Water Right, File No. 22,327, dated March 27, 2019, was mailed postage prepaid, first class, US mail to the following:

Toby Dougherty, City Manager CITY OF HAYS City Hall, 16th & Main P.O. Box 490 Hays, KS 67601

With photocopies to:

Jon Quinday, City Manager CITY OF RUSSELL 133 W. 8th Street P.O. Box 112 Russell, KS 67665

David M. Traster FOULSTON SIEFKIN LLP 1551 N. Waterfront Parkway, Suite 100 Wichita, Kansas 67206-4466

Daniel J. Buller FOULSTON SIEFKIN LLP 9225 Indian Creek Parkway, Suite 600 Overland Park, Kansas 66210

John T. Bird Todd Powell GLASSMAN BIRD AND POWELL, LLP Attention: Attorneys for the City of Hays, Kansas 200 West Thirteenth Street Hays, KS 67601-0727

Kenneth L. Cole WOELK & COLE 4 S. Kansas St. P.O. Box 431 Russell, KS 67665-0431

Stafford Field Office Stockton Field Office Big Bend Groundwater Management District No. 5

KDA Staff

KANSAS DEPARTMENT OF AGRICULTURE

Mike Beam, Acting Secretary of Agriculture

DIVISION OF WATER RESOURCESDavid W. Barfield, Chief Engineer

APPROVAL OF APPLICATION TO CHANGE THE PLACE OF USE, THE POINT OF DIVERSION AND THE USE MADE OF THE WATER UNDER AN EXISTING WATER RIGHT

WATER RIGHT FILE NO. 22,329

The Chief Engineer, Division of Water Resources, Kansas Department of Agriculture, after due consideration of the written Application for Approval to Change the Place of Use, the Point of Diversion or the Use Made of the Water Under an Existing Water Right, submitted by Toby Dougherty, City Manager, on behalf of the City of Hays, 1507 Main Street, Hays, Kansas 67601, and by Jon Quinday, City Manager, on behalf of the City of Russell, 133 W. 8th Street, Russell, Kansas 67665, and received in this office on June 26, 2015, as amended (the "Change Application"), for approval of changes in the location of the place of use, the point of diversion, and the use made of water under the Certificate of Appropriation issued on June 11, 1987 (the "Certificate"), pursuant to the application for permit to appropriate water for beneficial use regarding the above-mentioned Water Right, File No. 22,329 (the "Water Right"), finds that the changes requested in the Change Application are reasonable and will not impair existing rights, that such changes relate to the same local source of supply, and that the Change Application should be and is hereby approved pursuant to K.S.A. 82a-708b and as provided herein.

This approval order (the "Change Approval") is attached as an exhibit to, is incorporated in, and is subject to the terms of that certain Master Order Contingently Approving Change Applications Regarding R9 Water Rights (the "Master Order"), issued by the Chief Engineer concurrently with this Change Approval. The effective date of the changes approved herein for the Water Right shall be as provided in the Master Order. Upon effectiveness as provided in the Master Order:

1. The authorized use made of water for the Water Right shall be:

Municipal Use,

and the authorized locations of the places of use shall be those that are specifically described in **Appendix F** to the Master Order,

and the location of the point of diversion for the Water Right shall be authorized from one (1) well located as follows:

one (1) well (Well J) located in the Northeast Quarter of the Southwest Quarter of the Southwest Quarter (NE¼SW¼SW¼) of Section 1, more particularly described as being near a point 1,634 feet North and 4,078 feet West of the Southeast corner of said section, in a quantity not to exceed 24.439 million gallons (75 acre-feet) of groundwater per calendar year at a diversion rate not in excess of 570 gallons per minute (1.27 c.f.s.), Township 26 South, Range 20 West, Edwards County, Kansas,

File No. 22,329 Page No. 2

to be completed within the mapped boundaries as shown on the maps marked Exhibits O, and P accompanying the Change Application, and pursuant to the Master Order.

- 2. Due to the aforementioned changes, the Water Right shall be reduced to a total authorized quantity of water not to exceed 24.439 million gallons (75 acre-feet) per calendar year.
- 3. The following additional conditions of this Change Approval also shall apply to this Water Right:
 - a. Installation of the works for diversion of water shall be completed on or before December 31, 2029, or within any authorized extension of time granted by the Chief Engineer for good cause shown. The Water Right owner shall notify the Chief Engineer when construction of the diversion works has been completed.
 - b. All wells with a diversion rate of 100 gallons per minute or more drilled under the authority of this Change Approval shall have a tube or other device installed in a manner acceptable to, and in accordance with, specifications adopted by the Chief Engineer. This tube or device shall be suitable for making water level measurements and shall be maintained in a condition satisfactory to the Chief Engineer.
 - c. The Water Right owner shall submit to the Chief Engineer a copy of the well log required by the Kansas Department of Health and Environment under the authority of K.S.A. 82a-1212, currently form WWC-5, within 30 days following the drilling of the well at the location authorized herein.
 - d. All diversion works into which any type of chemical or other foreign substance will be injected into the water pumped from the diversion works shall be equipped with an in-line, automatic, quick-closing check valve capable of preventing pollution of the source of the water supply. The type of valve installed shall meet specifications adopted by the Chief Engineer and shall be maintained in an operating condition satisfactory to the Chief Engineer.
 - e. Prior to the use of water, the Water Right owner shall properly install an acceptable water meter on the diversion works authorized for this Water Right, in strict accordance with K.A.R. 5-1-4 through 5-1-12. The Water Right owner shall notify the Chief Engineer when installation of the water meter has been completed. The Water Right owner shall maintain the water meter in an operating condition satisfactory to the Chief Engineer at all times during diversion of water and shall maintain records from which the total quantity of water diverted may be determined. The Water Right owner shall also annually report to the Chief Engineer the reading of said water meter and the total quantity of water diverted. Such records shall be furnished to the Chief Engineer by March 1 following the end of each calendar year.
- 4. Further, the following Limitations shall apply to this Water Right, for which Limitations the Chief Engineer specifically retains jurisdiction and authority to review and modify, as provided in the Master Order:

File No. 22,329 Page No. 3

As provided in the Master Order, the authorized quantity of water for municipal use under this Water Right is subject to a Limitation such that when this Water Right is combined with Water Right, File Nos.: 21,729-D1; 21,729-D2; 21,730; 21,731; 21,732-D1; 21,732-D2; 21,733; 21,734; 21,841; 21,842; 22,325; 22,326; 22,327; 22,330; 22,331; 22,332; 22,333; 22,334; 22,335; 22,338; 22,339; 22,340; 22,341; 22,342; 22,343; 22,345; 22,346; 27,760; 29,816; 30,083; and 30,084 the water used shall not exceed a rolling ten-year aggregate Limitation of 15,640.848 million gallons (48,000 acre-feet) during any, each, and every ten (10) consecutive calendar years (the "Ten-Year Rolling Aggregate Limitation" as defined in the Master Order) at the places of use authorized herein.

As provided in the Master Order, the authorized quantity of water for municipal use under this Water Right is subject to a Limitation such that when this Water Right is combined with Vested Right, File No. RS 008; and Water Right, File Nos. 206; 1,267; 1,861; 17,586; 17,587; 21,729-D1; 21,729-D2; 21,730; 21,731; 21,732-D1; 21;732-D2; 21,733; 21,734; 21,841; 21,842; 22,325; 22,326; and 22,327 the water used shall not exceed 600.000 million gallons (1,841.3 acre-feet) per calendar year (the "Reasonable-Need Limitation" for the City of Russell, as such term is defined and calculated in the Master Order).

As provided in the Master Order, the authorized quantity of water for municipal use under this Water Right is subject to a Limitation such that when this Water Right is combined with Vested Right, File No. EL 002 and Water Right, File Nos. 1,248; 5,757; 18,857; 18,858; 21,729-D1; 21,729-D2; 21,730; 21,731; 21,732-D1; 21,732-D2; 21,733; 21,734; 21,841; 21,842; 22,325; 22,326; and 22,327 the water used shall not exceed 1,847.650 million gallons (5,670.23 acre-feet) per calendar year (the "Reasonable-Need Limitation" for the City of Hays, as such term is defined and calculated in the Master Order).

- 5. In all other respects, the Certificate, as modified and amended by the aforementioned orders, including the Master Order, remains as issued.
- 6. This Change Approval is contingent and conditioned upon the terms of the Master Order and will not become effective unless and until such time as the Master Order becomes effective.
- 7. Any person who is aggrieved by this Change Approval may file a petition for administrative review by the Secretary pursuant to K.S.A. 82a-708b, K.S.A. 2016 Supp. 82a-1901, and K.S.A. 77-527. K.S.A. 2016 Supp. 82a-1901 applies because the proceeding regarding this matter began before the 2017 amendments became effective. Any petition for administrative review by the Secretary must include a statement of its basis as provided in K.S.A. 77-527(c). This Change Approval will become a final order, without further notice, unless a petition for administrative review by the Secretary pursuant to K.S.A. 82a-708b, K.S.A. 2016 Supp. 82a-1901, and K.S.A. 77-527 is filed within 15 days after the date of service shown on the Certificate of Service. Any request for administrative review by the Secretary must be in writing and submitted to the attention of:

Chief Legal Counsel, Kansas Department of Agriculture, 1320 Research Park Drive, Manhattan, Kansas 66502, Fax: (785) 564-6777,

with copies to those shown in the Certificate of Service.

Dated at Manh	attan, Kansas, this	27th day of Warch,	2019.
		DAVID W. BARFIELD	Sand or Dafiel
	•	CHIEF ENGINEER	David W. Barfield, P.E. Chief Engineer Division of Water Resources ansas Department of Agriculture
State of Kansas)) SS	APTMENT OF MANAGEMENT	ansas Department of Agriculture
County of Riley)		

The foregoing instrument was acknowledged before me this 27th day of March , 2019, by David W. Barfield, P.E., Chief Engineer, Division of Water Resources, Kansas Department of Agriculture.

NOTARY KAREN HUNTER
My Appointment Expires
October 24, 2022

Notary Public

CERTIFICATE OF SERVICE

On this Z^B day of (\sqrt{2019}, 2019, I hereby certify that the attached original Approval of Application to Change the Place of Use, the Point of Diversion or the Use Made of the Water Under an Existing Water Right, Water Right, File No. 22,329, dated (\sqrt{27}, 2019, was mailed postage prepaid, first class, US mail to the following:

Toby Dougherty, City Manager CITY OF HAYS City Hall, 16th & Main P.O. Box 490 Hays, KS 67601

With photocopies to:

Jon Quinday, City Manager CITY OF RUSSELL 133 W. 8th Street P.O. Box 112 Russell, KS 67665

David M. Traster FOULSTON SIEFKIN LLP 1551 N. Waterfront Parkway, Suite 100 Wichita, Kansas 67206-4466

Daniel J. Buller FOULSTON SIEFKIN LLP 9225 Indian Creek Parkway, Suite 600 Overland Park, Kansas 66210

John T. Bird Todd Powell GLASSMAN BIRD AND POWELL, LLP Attention: Attorneys for the City of Hays, Kansas 200 West Thirteenth Street Hays, KS 67601-0727

Kenneth L. Cole WOELK & COLE 4 S. Kansas St. P.O. Box 431 Russell, KS 67665-0431

Stafford Field Office Stockton Field Office Big Bend Groundwater Management District No. 5

KDA Staff

KANSAS DEPARTMENT OF AGRICULTURE Mike Beam, Acting Secretary of Agriculture

DIVISION OF WATER RESOURCESDavid W. Barfield, Chief Engineer

APPROVAL OF APPLICATION TO CHANGE THE PLACE OF USE, THE POINT OF DIVERSION AND THE USE MADE OF THE WATER UNDER AN EXISTING WATER RIGHT

WATER RIGHT FILE NO. 22,330

The Chief Engineer, Division of Water Resources, Kansas Department of Agriculture, after due consideration of the written Application for Approval to Change the Place of Use, the Point of Diversion or the Use Made of the Water Under an Existing Water Right, submitted by Toby Dougherty, City Manager, on behalf of the City of Hays, 1507 Main Street, Hays, Kansas 67601, and by Jon Quinday, City Manager, on behalf of the City of Russell, 133 W. 8th Street, Russell, Kansas 67665, and received in this office on June 26, 2015, as amended (the "Change Application"), for approval of changes in the location of the place of use, the point of diversion, and the use made of water under the Certificate of Appropriation issued on June 11, 1987 (the "Certificate"), pursuant to the application for permit to appropriate water for beneficial use regarding the above-mentioned Water Right, File No. 22,330 (the "Water Right"), as modified and amended by the order of the Chief Engineer dated February 2, 1990 approving the application to change the point of diversion, finds that the changes requested in the Change Application are reasonable and will not impair existing rights, that such changes relate to the same local source of supply, and that the Change Application should be and is hereby approved pursuant to K.S.A. 82a-708b and as provided herein.

This approval order (the "Change Approval") is attached as an exhibit to, is incorporated in, and is subject to the terms of that certain Master Order Contingently Approving Change Applications Regarding R9 Water Rights (the "Master Order"), issued by the Chief Engineer concurrently with this Change Approval. The effective date of the changes approved herein for the Water Right shall be as provided in the Master Order. Upon effectiveness as provided in the Master Order:

1. The authorized use made of water for the Water Right shall be:

Municipal Use,

and the authorized locations of the places of use shall be those that are specifically described in **Appendix F** to the Master Order,

and the location of the point of diversion for the Water Right shall be authorized from one (1) well located as follows:

one (1) well (Well J) located in the Northeast Quarter of the Southwest Quarter of the Southwest Quarter (NE¼SW¼SW¼) of Section 1, more particularly described as being near a point 1,634 feet North and 4,078 feet West of the Southeast corner of said section, in a quantity not to exceed 24.439 million gallons (75 acre-feet) of groundwater per calendar year at a diversion rate not in excess of 620 gallons per minute (1.38 c.f.s.), Township 26 South, Range 20 West, Edwards County, Kansas,

File No. 22,330 Page No. 2

to be completed within the mapped boundaries as shown on the maps marked Exhibits O, and P accompanying the Change Application, and pursuant to the Master Order.

- 2. The following additional conditions of this Change Approval also shall apply to this Water Right:
 - a. Installation of the works for diversion of water shall be completed on or before December 31, 2029, or within any authorized extension of time granted by the Chief Engineer for good cause shown. The Water Right owner shall notify the Chief Engineer when construction of the diversion works has been completed.
 - b. All wells with a diversion rate of 100 gallons per minute or more drilled under the authority of this Change Approval shall have a tube or other device installed in a manner acceptable to, and in accordance with, specifications adopted by the Chief Engineer. This tube or device shall be suitable for making water level measurements and shall be maintained in a condition satisfactory to the Chief Engineer.
 - c. The Water Right owner shall submit to the Chief Engineer a copy of the well log required by the Kansas Department of Health and Environment under the authority of K.S.A. 82a-1212, currently form WWC-5, within 30 days following the drilling of the well at the location authorized herein.
 - d. All diversion works into which any type of chemical or other foreign substance will be injected into the water pumped from the diversion works shall be equipped with an in-line, automatic, quick-closing check valve capable of preventing pollution of the source of the water supply. The type of valve installed shall meet specifications adopted by the Chief Engineer and shall be maintained in an operating condition satisfactory to the Chief Engineer.
 - e. Prior to the use of water, the Water Right owner shall properly install an acceptable water meter on the diversion works authorized for this Water Right, in strict accordance with K.A.R. 5-1-4 through 5-1-12. The Water Right owner shall notify the Chief Engineer when installation of the water meter has been completed. The Water Right owner shall maintain the water meter in an operating condition satisfactory to the Chief Engineer at all times during diversion of water and shall maintain records from which the total quantity of water diverted may be determined. The Water Right owner shall also annually report to the Chief Engineer the reading of said water meter and the total quantity of water diverted. Such records shall be furnished to the Chief Engineer by March 1 following the end of each calendar year.
- 3. Further, the following Limitations shall apply to this Water Right, for which Limitations the Chief Engineer specifically retains jurisdiction and authority to review and modify, as provided in the Master Order:

As provided in the Master Order, this Water Right is subject to a Limitation such that when this Water Right is combined with Water Right, File No. 22,329, the total rate of diversion shall not exceed 700 gallons per minute (1.56 c.f.s.) for municipal use from the point of diversion authorized herein.

File No. 22,330 Page No. 3

As provided in the Master Order, the authorized quantity of water for municipal use under this Water Right is subject to a Limitation such that when this Water Right is combined with Water Right, File Nos.: 21,729-D1; 21,729-D2; 21,730; 21,731; 21,732-D1; 21,732-D2; 21,733; 21,734; 21,841; 21,842; 22,325; 22,326; 22,327; 22,329; 22,331; 22,332; 22,333; 22,334; 22,335; 22,338; 22,339; 22,340; 22,341; 22,342; 22,343; 22,345; 22,346; 27,760; 29,816; 30,083; and 30,084 the water used shall not exceed a rolling ten-year aggregate Limitation of 15,640.848 million gallons (48,000 acre-feet) during any, each, and every ten (10) consecutive calendar, years (the "Ten-Year Rolling Aggregate Limitation" as defined in the Master Order) at the places of use authorized herein.

As provided in the Master Order, the authorized quantity of water for municipal use under this Water Right is subject to a Limitation such that when this Water Right is combined with Vested Right, File No. RS 008; and Water Right, File Nos. 206; 1,267; 1,861; 17,586; 17,587; 21,729-D1; 21,729-D2; 21,730; 21,731; 21,732-D1; 21;732-D2; 21,733; 21,734; 21,841; 21,842; 22,325; 22,326; 22,327; and 22,329 the water used shall not exceed 600.000 million gallons (1,841.3 acre-feet) per calendar year (the "Reasonable-Need Limitation" for the City of Russell, as such term is defined and calculated in the Master Order).

As provided in the Master Order, the authorized quantity of water for municipal use under this Water Right is subject to a Limitation such that when this Water Right is combined with Vested Right, File No. EL 002 and Water Right, File Nos. 1,248; 5,757; 18,857; 18,858; 21,729-D1; 21,729-D2; 21,730; 21,731; 21,732-D1; 21,732-D2; 21,733; 21,734; 21,841; 21,842; 22,325; 22,326; 22,327; and 22,329 the water used shall not exceed 1,847.650 million gallons (5,670.23 acre-feet) per calendar year (the "Reasonable-Need Limitation" for the City of Hays, as such term is defined and calculated in the Master Order).

- 4. In all other respects, the Certificate, as modified and amended by the aforementioned orders, including the Master Order, remains as issued.
- 5. This Change Approval is contingent and conditioned upon the terms of the Master Order and will not become effective unless and until such time as the Master Order becomes effective.
- 6. Any person who is aggrieved by this Change Approval may file a petition for administrative review by the Secretary pursuant to K.S.A. 82a-708b, K.S.A. 2016 Supp. 82a-1901, and K.S.A. 77-527. K.S.A. 2016 Supp. 82a-1901 applies because the proceeding regarding this matter began before the 2017 amendments became effective. Any petition for administrative review by the Secretary must include a statement of its basis as provided in K.S.A. 77-527(c). This Change Approval will become a final order, without further notice, unless a petition for administrative review by the Secretary pursuant to K.S.A. 82a-708b, K.S.A. 2016 Supp. 82a-1901, and K.S.A. 77-527 is filed within 15 days after the date of service shown on the Certificate of Service. Any request for administrative review by the Secretary must be in writing and submitted to the attention of:

Chief Legal Counsel, Kansas Department of Agriculture, 1320 Research Park Drive, Manhattan, Kansas 66502, Fax: (785) 564-6777,

with copies to those shown in the Certificate of Service.

Dated at Ma	nhattan, Kansa	s, this 27th day of March, 2019.
		MATER RESOLUTION
		ingo we bedied
		David W. Barfield, P.E.
		Chief Engineer
		Chief Engineer Chief Engineer Chief Engineer Chief Engineer
		Light Sas Department of Agriculture
State of Kansas)	OF PARTMENT OF PAR
O / (D)) SS	AND THE PERSON OF THE PERSON O
County of Riley)	

The foregoing instrument was acknowledged before me this 27th day of March , 2019, by David W. Barfield, P.E., Chief Engineer, Division of Water Resources, Kansas Department of Agriculture.

KAREN HUNTER

My Appointment Expires

October 24, 2022

Notary Public

CERTIFICATE OF SERVICE

On this 20 day of ~ 2019, I hereby certify that the attached original Approval of Application to Change the Place of Use, the Point of Diversion or the Use Made of the Water Under an Existing Water Right, Water Right, File No. 22,330, dated ~ 27 , 2019, was mailed postage prepaid, first class, US mail to the following:

Toby Dougherty, City Manager CITY OF HAYS City Hall, 16th & Main P.O. Box 490 Hays, KS 67601

With photocopies to:

Jon Quinday, City Manager CITY OF RUSSELL 133 W. 8th Street P.O. Box 112 Russell, KS 67665

David M. Traster FOULSTON SIEFKIN LLP 1551 N. Waterfront Parkway, Suite 100 Wichita, Kansas 67206-4466

Daniel J. Buller FOULSTON SIEFKIN LLP 9225 Indian Creek Parkway, Suite 600 Overland Park, Kansas 66210

John T. Bird Todd Powell GLASSMAN BIRD AND POWELL, LLP Attention: Attorneys for the City of Hays, Kansas 200 West Thirteenth Street Hays, KS 67601-0727

Kenneth L. Cole WOELK & COLE 4 S. Kansas St. P.O. Box 431 Russell, KS 67665-0431

Stafford Field Office Stockton Field Office Big Bend Groundwater Management District No. 5

Hann KDA Staff

KANSAS DEPARTMENT OF AGRICULTURE Mike Beam. Acting Secretary of Agriculture

DIVISION OF WATER RESOURCES
David W. Barfield, Chief Engineer

APPROVAL OF APPLICATION TO CHANGE THE PLACE OF USE, THE POINT OF DIVERSION AND THE USE MADE OF THE WATER UNDER AN EXISTING WATER RIGHT

WATER RIGHT FILE NO. 22,331

The Chief Engineer, Division of Water Resources, Kansas Department of Agriculture, after due consideration of the written Application for Approval to Change the Place of Use, the Point of Diversion or the Use Made of the Water Under an Existing Water Right, submitted by Toby Dougherty, City Manager, on behalf of the City of Hays, 1507 Main Street, Hays, Kansas 67601, and by Jon Quinday, City Manager, on behalf of the City of Russell, 133 W. 8th Street, Russell, Kansas 67665, and received in this office on June 26, 2015, as amended (the "Change Application"), for approval of changes in the location of the place of use, the point of diversion, and the use made of water under the Certificate of Appropriation issued on December 7, 1994 (the "Certificate"), pursuant to the application for permit to appropriate water for beneficial use regarding the above-mentioned Water Right, File No. 22,331 (the "Water Right"), finds that the changes requested in the Change Application are reasonable and will not impair existing rights, that such changes relate to the same local source of supply, and that the Change Application should be and is hereby approved pursuant to K.S.A. 82a-708b and as provided herein.

This approval order (the "Change Approval") is attached as an exhibit to, is incorporated in, and is subject to the terms of that certain Master Order Contingently Approving Change Applications Regarding R9 Water Rights (the "Master Order"), issued by the Chief Engineer concurrently with this Change Approval. The effective date of the changes approved herein for the Water Right shall be as provided in the Master Order. Upon effectiveness as provided in the Master Order:

1. The authorized use made of water for the Water Right shall be:

Municipal Use,

and the authorized locations of the places of use shall be those that are specifically described in **Appendix F** to the Master Order,

and the location of the point of diversion for the Water Right shall be authorized from one (1) well located as follows:

one (1) well (Well J) located in the Northeast Quarter of the Southwest Quarter of the Southwest Quarter (NE¼SW¼SW¼) of Section 1, more particularly described as being near a point 1,634 feet North and 4,078 feet West of the Southeast corner of said section, in a quantity not to exceed 58.653 million gallons (180 acre-feet) of groundwater per calendar year at a diversion rate not in excess of 700 gallons per minute (1.56 c.f.s.), Township 26 South, Range 20 West, Edwards County, Kansas,

to be completed within the mapped boundaries as shown on the maps marked Exhibits Q, and R accompanying the Change Application, and pursuant to the Master Order.

File No. 22,331 Page No. 2

2. Due to the aforementioned changes, the Water Right shall be reduced to a total authorized rate of diversion not to exceed 700 gallons per minute (1.56 c.f.s.).

3. Due to the aforementioned changes, this Change Approval removes the following Limitation, (as that term is defined in the Master Order), on the rate of diversion for the Water Right, which Limitation is set forth as follows in the Certificate:

This appropriation right is further limited to a diversion rate which when the wells operate simultaneously will provide a diversion rate not in excess of 1,000 gallons per minute (2.23 c.f.s.) for irrigation use on the property described herein.

- 4. The following additional conditions of this Change Approval also shall apply to this Water Right:
 - a. Installation of the works for diversion of water shall be completed on or before December 31, 2029, or within any authorized extension of time granted by the Chief Engineer for good cause shown. The Water Right owner shall notify the Chief Engineer when construction of the diversion works has been completed.
 - b. All wells with a diversion rate of 100 gallons per minute or more drilled under the authority of this Change Approval shall have a tube or other device installed in a manner acceptable to, and in accordance with, specifications adopted by the Chief Engineer. This tube or device shall be suitable for making water level measurements and shall be maintained in a condition satisfactory to the Chief Engineer.
 - c. The Water Right owner shall submit to the Chief Engineer a copy of the well log required by the Kansas Department of Health and Environment under the authority of K.S.A. 82a-1212, currently form WWC-5, within 30 days following the drilling of the well at the location authorized herein.
 - d. All diversion works into which any type of chemical or other foreign substance will be injected into the water pumped from the diversion works shall be equipped with an in-line, automatic, quick-closing check valve capable of preventing pollution of the source of the water supply. The type of valve installed shall meet specifications adopted by the Chief Engineer and shall be maintained in an operating condition satisfactory to the Chief Engineer.
 - e. Prior to the use of water, the Water Right owner shall properly install an acceptable water meter on the diversion works authorized for this Water Right, in strict accordance with K.A.R. 5-1-4 through 5-1-12. The Water Right owner shall notify the Chief Engineer when installation of the water meter has been completed. The Water Right owner shall maintain the water meter in an operating condition satisfactory to the Chief Engineer at all times during diversion of water and shall maintain records from which the total quantity of water diverted may be determined. The Water Right owner shall also annually report to the Chief Engineer the reading of said water meter and the total quantity of water diverted. Such records shall be furnished to the Chief Engineer by March 1 following the end of each calendar year.
- 5. Further, the following Limitations shall apply to this Water Right, for which Limitations the Chief Engineer specifically retains jurisdiction and authority to review and modify, as provided in the Master Order:

As provided in the Master Order, this Water Right is subject to a Limitation such that when this Water Right is combined with Water Right, File Nos. 22,329 and 22,330, the total rate of diversion shall not exceed 700 gallons per minute (1.56 c.f.s.) for municipal use from the point of diversion authorized herein.

File No. 22,331 Page No. 3

As provided in the Master Order, the authorized quantity of water for municipal use under this Water Right is subject to a Limitation such that when this Water Right is combined with Water Right, File Nos.: 21,729-D1; 21,729-D2; 21,730; 21,731; 21,732-D1; 21,732-D2; 21,733; 21,734; 21,841; 21,842; 22,325; 22,326; 22,327; 22,329; 22,330; 22,332; 22,333; 22,334; 22,335; 22,338; 22,339; 22,340; 22,341; 22,342; 22,343; 22,345; 22,346; 27,760; 29,816; 30,083; and 30,084 the water used shall not exceed a rolling ten-year aggregate Limitation of 15,640.848 million gallons (48,000 acre-feet) during any, each, and every ten (10) consecutive calendar, years (the "Ten-Year Rolling Aggregate Limitation" as defined in the Master Order) at the places of use authorized herein.

As provided in the Master Order, the authorized quantity of water for municipal use under this Water Right is subject to a Limitation such that when this Water Right is combined with Vested Right, File No. RS 008; and Water Right, File Nos. 206; 1,267; 1,861; 17,586; 17,587; 21,729-D1; 21,729-D2; 21,730; 21,731, 21,732-D1; 21,732-D2; 21,733; 21,734; 21,841; 21,842; 22,325; 22,326; 22,327; 22,329; and 22,330 the water used shall not exceed 600.000 million gallons (1,841.3 acre-feet) per calendar year (the "Reasonable-Need Limitation" for the City of Russell, as such term is defined and calculated in the Master Order).

As provided in the Master Order, the authorized quantity of water for municipal use under this Water Right is subject to a Limitation such that when this Water Right is combined with Vested Right, File No. EL 002 and Water Right, File Nos. 1,248; 5,757; 18,857; 18,858; 21,729-D1; 21,729-D2; 21,730; 21,731; 21,732-D1; 21,732-D2; 21,733; 21,734; 21,841; 21,842; 22,325; 22,326; 22,327; 22,329; and 22,330 the water used shall not exceed 1,847.650 million gallons (5,670.23 acre-feet) per calendar year (the "Reasonable-Need Limitation" for the City of Hays, as such term is defined and calculated in the Master Order).

- 6. In all other respects, the Certificate, as modified and amended by the aforementioned orders, including the Master Order, remains as issued.
- 7. This Change Approval is contingent and conditioned upon the terms of the Master Order and will not become effective unless and until such time as the Master Order becomes effective.
- 8. Any person who is aggrieved by this Change Approval may file a petition for administrative review by the Secretary pursuant to K.S.A. 82a-708b, K.S.A. 2016 Supp. 82a-1901, and K.S.A. 77-527. K.S.A. 2016 Supp. 82a-1901 applies because the proceeding regarding this matter began before the 2017 amendments became effective. Any petition for administrative review by the Secretary must include a statement of its basis as provided in K.S.A. 77-527(c). This Change Approval will become a final order, without further notice, unless a petition for administrative review by the Secretary pursuant to K.S.A. 82a-708b, K.S.A. 2016 Supp. 82a-1901, and K.S.A. 77-527 is filed within 15 days after the date of service shown on the Certificate of Service. Any request for administrative review by the Secretary must be in writing and submitted to the attention of:

Chief Legal Counsel, Kansas Department of Agriculture, 1320 Research Park Drive, Manhattan, Kansas 66502, Fax: (785) 564-6777,

with copies to those shown in the Certificate of Service.

Dated at Manhattan, Kansas, this 27th day of March, 2019.

WATER RESOURCE	Jadu Balinh
DAVID W. Br	David W. Barfield, P.E. Chief Engineer Division of Water Resources ansas Department of Agriculture

State of Kansas)) SS County of Riley)

The foregoing instrument was acknowledged before me this 27th day of March, 2019, by David W. Barfield, P.E., Chief Engineer, Division of Water Resources, Kansas Department of Agriculture.

KAREN HUNTER
My Appointment Expires
October 24, 2022

Notary Public

CERTIFICATE OF SERVICE

On this Zbday of Now, 2019, I hereby certify that the attached original Approval of Application to Change the Place of Use, the Point of Diversion and the Use Made of the Water Under an Existing Water Right, Water Right, File No. 22,331, dated Now, 27, 2019, was mailed postage prepaid, first class, US mail to the following:

Toby Dougherty, City Manager CITY OF HAYS City Hall, 16th & Main P.O. Box 490 Hays, KS 67601

With photocopies to:

Jon Quinday, City Manager CITY OF RUSSELL 133 W. 8th Street P.O. Box 112 Russell, KS 67665

David M. Traster FOULSTON SIEFKIN LLP 1551 N. Waterfront Parkway, Suite 100 Wichita, Kansas 67206-4466

Daniel J. Buller FOULSTON SIEFKIN LLP 9225 Indian Creek Parkway, Suite 600 Overland Park, Kansas 66210

John T. Bird Todd Powell GLASSMAN BIRD AND POWELL, LLP Attention: Attorneys for the City of Hays, Kansas 200 West Thirteenth Street Hays, KS 67601-0727

Kenneth L. Cole WOELK & COLE 4 S. Kansas St. P.O. Box 431 Russell, KS 67665-0431

Stafford Field Office Stockton Field Office Big Bend Groundwater Management District No. 5

Haver Back

KANSAS DEPARTMENT OF AGRICULTURE Mike Beam, Acting Secretary of Agriculture

DIVISION OF WATER RESOURCES David W. Barfield, Chief Engineer

APPROVAL OF APPLICATION TO CHANGE THE PLACE OF USE, THE POINT OF DIVERSION AND THE USE MADE OF THE WATER UNDER AN EXISTING WATER RIGHT

WATER RIGHT FILE NO. 22,332

The Chief Engineer, Division of Water Resources, Kansas Department of Agriculture, after due consideration of the written Application for Approval to Change the Place of Use, the Point of Diversion or the Use Made of the Water Under an Existing Water Right, submitted by Toby Dougherty, City Manager, on behalf of the City of Hays, 1507 Main Street, Hays, Kansas 67601, and by Jon Quinday, City Manager, on behalf of the City of Russell, 133 W. 8th Street, Russell, Kansas 67665, and received in this office on June 26, 2015, as amended (the "Change Application"), for approval of changes in the location of the place of use, the point of diversion, and the use made of water under the Certificate of Appropriation issued on June 11, 1987 (the "Certificate"), pursuant to the application for permit to appropriate water for beneficial use regarding the above-mentioned Water Right, File No. 22,332 (the "Water Right"), finds that the changes requested in the Change Application are reasonable and will not impair existing rights, that such changes relate to the same local source of supply, and that the Change Application should be and is hereby approved pursuant to K.S.A. 82a-708b and as provided herein.

This approval order (the "Change Approval") is attached as an exhibit to, is incorporated in, and is subject to the terms of that certain Master Order Contingently Approving Change Applications Regarding R9 Water Rights (the "Master Order"), issued by the Chief Engineer concurrently with this Change Approval. The effective date of the changes approved herein for the Water Right shall be as provided in the Master Order. Upon effectiveness as provided in the Master Order:

1. The authorized use made of water for the Water Right shall be:

Municipal Use,

and the authorized locations of the places of use shall be those that are specifically described in **Appendix F** to the Master Order,

and the location of the point of diversion for the Water Right shall be authorized from one (1) well located as follows:

one (1) well (Well J) located in the Northeast Quarter of the Southwest Quarter of the Southwest Quarter (NE¼SW¼SW¼) of Section 1, more particularly described as being near a point 1,634 feet North and 4,078 feet West of the Southeast corner of said section, in a quantity not to exceed 43.990 million gallons (135 acre-feet) of groundwater per calendar year at a diversion rate not in excess of 700 gallons per minute (1.56 c.f.s.), Township 26 South, Range 20 West, Edwards County, Kansas,

to be completed within the mapped boundaries as shown on the maps marked Exhibits P, and Q accompanying the Change Application, and pursuant to the Master Order.

File No. 22,332 Page No. 2

2. Due to the aforementioned changes, the Water Right shall be reduced to a total authorized quantity not to exceed 43.990 million gallons (135 acre-feet) of water per calendar year.

- 3. Due to the aforementioned changes, the Water Right shall be reduced to a total authorized rate of diversion not to exceed 700 gallons per minute (1.56 c.f.s.).
- 4. Due to the aforementioned changes, this Change Approval removes the following Limitation, (as that term is defined in the Master Order), on the rate of diversion for the Water Right, which Limitation is set forth as follows in the Certificate:

This appropriation right is further limited to a diversion rate which when the wells operate simultaneously will provide a diversion rate not in excess of 980 gallons per minute (2.18 c.f.s.) for irrigation use on the property described herein.

- 5. The following additional conditions of this Change Approval also shall apply to this Water Right:
 - a. Installation of the works for diversion of water shall be completed on or before December 31, 2029, or within any authorized extension of time granted by the Chief Engineer for good cause shown. The Water Right owner shall notify the Chief Engineer when construction of the diversion works has been completed.
 - b. All wells with a diversion rate of 100 gallons per minute or more drilled under the authority of this Change Approval shall have a tube or other device installed in a manner acceptable to, and in accordance with, specifications adopted by the Chief Engineer. This tube or device shall be suitable for making water level measurements and shall be maintained in a condition satisfactory to the Chief Engineer.
 - c. The Water Right owner shall submit to the Chief Engineer a copy of the well log required by the Kansas Department of Health and Environment under the authority of K.S.A. 82a-1212, currently form WWC-5, within 30 days following the drilling of the well at the location authorized herein.
 - d. All diversion works into which any type of chemical or other foreign substance will be injected into the water pumped from the diversion works shall be equipped with an in-line, automatic, quick-closing check valve capable of preventing pollution of the source of the water supply. The type of valve installed shall meet specifications adopted by the Chief Engineer and shall be maintained in an operating condition satisfactory to the Chief Engineer.
 - e. Prior to the use of water, the Water Right owner shall properly install an acceptable water meter on the diversion works authorized for this Water Right, in strict accordance with K.A.R. 5-1-4 through 5-1-12. The Water Right owner shall notify the Chief Engineer when installation of the water meter has been completed. The Water Right owner shall maintain the water meter in an operating condition satisfactory to the Chief Engineer at all times during diversion of water and shall maintain records from which the total quantity of water diverted may be determined. The Water Right owner shall also annually report to the Chief Engineer the reading of said water meter and the total quantity of water diverted. Such records shall be furnished to the Chief Engineer by March 1 following the end of each calendar year.
- 6. Further, the following Limitations shall apply to this Water Right, for which Limitations the Chief Engineer specifically retains jurisdiction and authority to review and modify, as provided in the Master Order:

File No. 22,332 Page No. 3

As provided in the Master Order, this Water Right is subject to a Limitation such that when this Water Right is combined with Water Right, File Nos. 22,329, 22,330 and 22,331, the total rate of diversion shall not exceed 700 gallons per minute (1.56 c.f.s.) for municipal use from the point of diversion authorized herein.

As provided in the Master Order, the authorized quantity of water for municipal use under this Water Right is subject to a Limitation such that when this Water Right is combined with Water Right, File Nos.: 21,729-D1; 21,729-D2; 21,730; 21,731; 21,732-D1; 21,732-D2; 21,733; 21,734; 21,841; 21,842; 22,325; 22,326; 22,327; 22,329; 22,330; 22,331; 22,333; 22,334; 22,335; 22,338; 22,339; 22,340; 22,341; 22,342; 22,343; 22,345; 22,346; 27,760; 29,816; 30,083; and 30,084 the water used shall not exceed a rolling ten-year aggregate Limitation of 15,640.848 million gallons (48,000 acre-feet) during any, each, and every ten (10) consecutive calendar years (the "Ten-Year Rolling Aggregate Limitation" as defined in the Master Order) at the places of use authorized herein.

As provided in the Master Order, the authorized quantity of water for municipal use under this Water Right is subject to a Limitation such that when this Water Right is combined with Vested Right, File No. RS 008, and Water Right; File Nos. 206; 1,267; 1,861; 17,586; 17,587; 21,729-D1; 21,729-D2; 21,730; 21,731; 21,732-D1; 21,732-D2; 21,733; 21,734; 21,841; 21,842; 22,325; 22,326; 22,327; 22,329; 22,330; and 22,331 the water used shall not exceed 600.000 million gallons (1,841.3 acre-feet) per calendar year (the "Reasonable-Need Limitation" for the City of Russell, as such term is defined and calculated in the Master Order).

As provided in the Master Order, the authorized quantity of water for municipal use under this Water Right is subject to a Limitation such that when this Water Right is combined with Vested Right, File No. EL 002 and Water Right, File Nos. 1,248; 5,757; 18,857; 18,858; 21,729-D1; 21,729-D2; 21,730; 21,731; 21,732-D1; 21,732-D2; 21,733; 21,734; 21,841; 21,842; 22,325; 22,326; 22,327; 22,329; 22,330; and 22,331 the water used shall not exceed 1,847.650 million gallons (5,670.23 acre-feet) per calendar year (the "Reasonable-Need Limitation" for the City of Hays, as such term is defined and calculated in the Master Order).

- 7. In all other respects, the Certificate, as modified and amended by the aforementioned orders, including the Master Order, remains as issued.
- 8. This Change Approval is contingent and conditioned upon the terms of the Master Order and will not become effective unless and until such time as the Master Order becomes effective.
- 9. Any person who is aggrieved by this Change Approval may file a petition for administrative review by the Secretary pursuant to K.S.A. 82a-708b, K.S.A. 2016 Supp. 82a-1901, and K.S.A. 77-527. K.S.A. 2016 Supp. 82a-1901 applies because the proceeding regarding this matter began before the 2017 amendments became effective. Any petition for administrative review by the Secretary must include a statement of its basis as provided in K.S.A. 77-527(c). This Change Approval will become a final order, without further notice, unless a petition for administrative review by the Secretary pursuant to K.S.A. 82a-708b, K.S.A. 2016 Supp. 82a-1901, and K.S.A. 77-527 is filed within 15 days after the date of service shown on the Certificate of Service. Any request for administrative review by the Secretary must be in writing and submitted to the attention of:

Chief Legal Counsel, Kansas Department of Agriculture, 1320 Research Park Drive, Manhattan, Kansas 66502, Fax: (785) 564-6777,

with copies to those shown in the Certificate of Service.

Dated at Manhattan, Kansas, this 27th day of March, 2019.

DAVID W. BARFIELD

CHIEF ENGINEER

Chief Engineer

Chief Engineer

Division of Water Resources

Division of Water Resources

Of Kansas

Department of Agriculture

State of Kansas

SS

County of Riley

The foregoing instrument was acknowledged before me this 27th day of March, 2019, by David W. Barfield, P.E., Chief Engineer, Division of Water Resources, Kansas Department of Agriculture.

> KAREN HUNTER My Appointment Expires October 24, 2022

Notary.

CERTIFICATE OF SERVICE

On this day of March, 2019, I hereby certify that the attached original Approval of Application to Change the Place of Use, the Point of Diversion and the Use Made of the Water Under an Existing Water Right, Water Right, File No. 22,332, dated March 27 , 2019, was mailed postage prepaid, first class, US mail to the following:

Toby Dougherty, City Manager CITY OF HAYS City Hall, 16th & Main P.O. Box 490 Hays, KS 67601

With photocopies to:

Jon Quinday, City Manager CITY OF RUSSELL 133 W. 8th Street P.O. Box 112 Russell, KS 67665

David M. Traster FOULSTON SIEFKIN LLP 1551 N. Waterfront Parkway, Suite 100 Wichita, Kansas 67206-4466

Daniel J. Buller FOULSTON SIEFKIN LLP 9225 Indian Creek Parkway, Suite 600 Overland Park, Kansas 66210

John T. Bird Todd Powell GLASSMAN BIRD AND POWELL, LLP Attention: Attorneys for the City of Hays, Kansas 200 West Thirteenth Street Hays, KS 67601-0727

Kenneth L. Cole WOELK & COLE 4 S. Kansas St. P.O. Box 431 Russell, KS 67665-0431

Stafford Field Office Stockton Field Office Big Bend Groundwater Management District No. 5

KDA Staff

KANSAS DEPARTMENT OF AGRICULTURE Mike Beam, Acting Secretary of Agriculture

DIVISION OF WATER RESOURCESDavid W. Barfield, Chief Engineer

APPROVAL OF APPLICATION TO CHANGE THE PLACE OF USE, THE POINT OF DIVERSION AND THE USE MADE OF THE WATER UNDER AN EXISTING WATER RIGHT

WATER RIGHT FILE NO. 22,333

The Chief Engineer, Division of Water Resources, Kansas Department of Agriculture, after due consideration of the written Application for Approval to Change the Place of Use, the Point of Diversion or the Use Made of the Water Under an Existing Water Right, submitted by Toby Dougherty, City Manager, on behalf of the City of Hays, 1507 Main Street, Hays, Kansas 67601, and by Jon Quinday, City Manager, on behalf of the City of Russell, 133 W. 8th Street, Russell, Kansas 67665, and received in this office on June 26, 2015, as amended (the "Change Application"), for approval of changes in the location of the place of use, the point of diversion, and the use made of water under the Certificate of Appropriation issued on May 7, 1987 (the "Certificate"), pursuant to the application for permit to appropriate water for beneficial use regarding the above-mentioned Water Right, File No. 22,333 (the "Water Right"), finds that the changes requested in the Change Application are reasonable and will not impair existing rights, that such changes relate to the same local source of supply, and that the Change Application should be and is hereby approved pursuant to K.S.A. 82a-708b and as provided herein.

This approval order (the "Change Approval") is attached as an exhibit to, is incorporated in, and is subject to the terms of that certain Master Order Contingently Approving Change Applications Regarding R9 Water Rights (the "Master Order"), issued by the Chief Engineer concurrently with this Change Approval. The effective date of the changes approved herein for the Water Right shall be as provided in the Master Order. Upon effectiveness as provided in the Master Order:

1. The authorized use made of water for the Water Right shall be:

Municipal Use,

and the authorized locations of the places of use shall be those that are specifically described in **Appendix F** to the Master Order,

and the location of the point of diversion for the Water Right shall be authorized from one (1) well located as follows:

one (1) well (Well K) located in the Northwest Quarter of the Southwest Quarter of the Northeast Quarter (NW¼SW¼NE¼) of Section 11, more particularly described as being near a point 3,646 feet North and 2,143 feet West of the Southeast corner of said section, in a quantity not to exceed 16.293 million gallons (50 acre-feet) of groundwater per calendar year at a diversion rate not in excess of 520 gallons per minute (1.16 c.f.s.), Township 26 South, Range 20 West, Edwards County, Kansas,

File No. 22,333 Page No. 2

to be completed within the mapped boundaries as shown on the maps marked Exhibits R, and S accompanying the Change Application, and pursuant to the Master Order.

- 2. The following additional conditions of this Change Approval also shall apply to this Water Right:
 - a. Installation of the works for diversion of water shall be completed on or before December 31, 2029, or within any authorized extension of time granted by the Chief Engineer for good cause shown. The Water Right owner shall notify the Chief Engineer when construction of the diversion works has been completed.
 - b. All wells with a diversion rate of 100 gallons per minute or more drilled under the authority of this Change Approval shall have a tube or other device installed in a manner acceptable to, and in accordance with, specifications adopted by the Chief Engineer. This tube or device shall be suitable for making water level measurements and shall be maintained in a condition satisfactory to the Chief Engineer.
 - c. The Water Right owner shall submit to the Chief Engineer a copy of the well log required by the Kansas Department of Health and Environment under the authority of K.S.A. 82a-1212, currently form WWC-5, within 30 days following the drilling of the well at the location authorized herein.
 - d. All diversion works into which any type of chemical or other foreign substance will be injected into the water pumped from the diversion works shall be equipped with an in-line, automatic, quick-closing check valve capable of preventing pollution of the source of the water supply. The type of valve installed shall meet specifications adopted by the Chief Engineer and shall be maintained in an operating condition satisfactory to the Chief Engineer.
 - e. Prior to the use of water, the Water Right owner shall properly install an acceptable water meter on the diversion works authorized for this Water Right, in strict accordance with K.A.R. 5-1-4 through 5-1-12. The Water Right owner shall notify the Chief Engineer when installation of the water meter has been completed. The Water Right owner shall maintain the water meter in an operating condition satisfactory to the Chief Engineer at all times during diversion of water and shall maintain records from which the total quantity of water diverted may be determined. The Water Right owner shall also annually report to the Chief Engineer the reading of said water meter and the total quantity of water diverted. Such records shall be furnished to the Chief Engineer by March 1 following the end of each calendar year.
- 3. Further, the following Limitations (as that term is defined in the Master Order) shall apply to this Water Right, for which Limitations the Chief Engineer specifically retains jurisdiction and authority to review and modify, as provided in the Master Order:

As provided in the Master Order, the authorized quantity of water for municipal use under this Water Right is subject to a Limitation such that when this Water Right is combined with Water Right, File Nos.: 21,729-D1; 21,729-D2; 21,730; 21,731; 21,732-D1; 21,732-D2; 21,733; 21,734; 21,841; 21,842; 22,325; 22,326; 22,327; 22,329; 22,330; 22,331; 22,332; 22,334; 22,335; 22,338; 22,339; 22,340; 22,341; 22,342; 22,343; 22,345; 22,346; 27,760; 29,816; 30,083; and 30,084 the water used shall not exceed a rolling ten-year aggregate Limitation of 15,640.848 million gallons (48,000 acre-feet) during any, each, and every ten (10) consecutive calendar years (the "Ten-Year Rolling Aggregate Limitation" as defined in the Master Order) at the places of use authorized herein.

File No. 22,333 Page No. 3

As provided in the Master Order, the authorized quantity of water for municipal use under this Water Right is subject to a Limitation such that when this Water Right is combined with Vested Right, File No. RS 008; and Water Right, File Nos. 206; 1,267; 1,861; 17,586; 17,587; 21,729-D1; 21,729-D2; 21,730; 21,731; 21,732-D1; 21;732-D2; 21,733; 21,734; 21,841; 21,842; 22,325; 22,326; 22,327; 22,329; 22,330; 22,331; and 22,332 the water used shall not exceed 600.000 million gallons (1,841.3 acre-feet) per calendar year (the "Reasonable-Need Limitation" for the City of Russell, as such term is defined and calculated in the Master Order).

As provided in the Master Order, the authorized quantity of water for municipal use under this Water Right is subject to a Limitation such that when this Water Right is combined with Vested Right, File No. EL 002 and Water Right, File Nos. 1,248; 5,757; 18,857; 18,858; 21,729-D1; 21,729-D2; 21,730; 21,731; 21,732-D1; 21,732-D2; 21,733; 21,734; 21,841; 21,842; 22,325; 22,326; 22,327; 22,329; 22,330; 22,331; and 22,332 the water used shall not exceed 1,847.650 million gallons (5,670.23 acre-feet) per calendar year (the "Reasonable-Need Limitation" for the City of Hays, as such term is defined and calculated in the Master Order).

- 4. In all other respects, the Certificate, as modified and amended by the aforementioned orders, including the Master Order, remains as issued.
- 5. This Change Approval is contingent and conditioned upon the terms of the Master Order and will not become effective unless and until such time as the Master Order becomes effective.
- 6. Any person who is aggrieved by this Change Approval may file a petition for administrative review by the Secretary pursuant to K.S.A. 82a-708b, K.S.A. 2016 Supp. 82a-1901, and K.S.A. 77-527. K.S.A. 2016 Supp. 82a-1901 applies because the proceeding regarding this matter began before the 2017 amendments became effective. Any petition for administrative review by the Secretary must include a statement of its basis as provided in K.S.A. 77-527(c). This Change Approval will become a final order, without further notice, unless a petition for administrative review by the Secretary pursuant to K.S.A. 82a-708b, K.S.A. 2016 Supp. 82a-1901, and K.S.A. 77-527 is filed within 15 days after the date of service shown on the Certificate of Service. Any request for administrative review by the Secretary must be in writing and submitted to the attention of:

Chief Legal Counsel, Kansas Department of Agriculture, 1320 Research Park Drive, Manhattan, Kansas 66502, Fax: (785) 564-6777,

with copies to those shown in the Certificate of Service.

Dated at Manhattan, Kansas, this 27th day of March , 2019.

DAVID W. BARFIELD DAVID W. Barfield, P.E. Chief Engineer

Chief Engineer

State of Kansas

State of Kansas

State of Ransas

County of Riley

David W. Barfield, P.E. Chief Engineer

State of Kansas

The foregoing instrument was acknowledged before me this 27th day of March, 2019, by David W. Barfield, P.E., Chief Engineer, Division of Water Resources, Kansas Department of Agriculture.

KAREN HUNTER

My Appointment Expires

October 24, 2022

Notary Public

CERTIFICATE OF SERVICE

On this 28 day of (1, 2019, I hereby certify that the attached original Approval of Application to Change the Place of Use, the Point of Diversion and the Use Made of the Water Under an Existing Water Right, Water Right, File No. 22,333, dated (1) 27 , 2019, was mailed postage prepaid, first class, US mail to the following:

Toby Dougherty, City Manager CITY OF HAYS City Hall, 16th & Main P.O. Box 490 Hays, KS 67601

With photocopies to:

Jon Quinday, City Manager CITY OF RUSSELL 133 W. 8th Street P.O. Box 112 Russell, KS 67665

David M. Traster FOULSTON SIEFKIN LLP 1551 N. Waterfront Parkway, Suite 100 Wichita, Kansas 67206-4466

Daniel J. Buller FOULSTON SIEFKIN LLP 9225 Indian Creek Parkway, Suite 600 Overland Park, Kansas 66210

John T. Bird Todd Powell GLASSMAN BIRD AND POWELL, LLP Attention: Attorneys for the City of Hays, Kansas 200 West Thirteenth Street Hays, KS 67601-0727

Kenneth L. Cole WOELK & COLE 4 S. Kansas St. P.O. Box 431 Russell, KS 67665-0431

Stafford Field Office Stockton Field Office Big Bend Groundwater Management District No. 5

KDA Staff

KANSAS DEPARTMENT OF AGRICULTURE Mike Beam, Acting Secretary of Agriculture

DIVISION OF WATER RESOURCES David W. Barfield, Chief Engineer

APPROVAL OF APPLICATION TO CHANGE THE PLACE OF USE, THE POINT OF DIVERSION AND THE USE MADE OF THE WATER UNDER AN EXISTING WATER RIGHT

WATER RIGHT FILE NO. 22,334

The Chief Engineer, Division of Water Resources, Kansas Department of Agriculture, after due consideration of the written Application for Approval to Change the Place of Use, the Point of Diversion or the Use Made of the Water Under an Existing Water Right, submitted by Toby Dougherty, City Manager, on behalf of the City of Hays, 1507 Main Street, Hays, Kansas 67601, and by Jon Quinday, City Manager, on behalf of the City of Russell, 133 W. 8th Street, Russell, Kansas 67665, and received in this office on June 26, 2015, as amended (the "Change Application"), for approval of changes in the location of the place of use, the point of diversion, and the use made of water under the Certificate of Appropriation issued on May 21, 1987 (the "Certificate"), pursuant to the application for permit to appropriate water for beneficial use regarding the above-mentioned Water Right, File No. 22,334 (the "Water Right"), finds that the changes requested in the Change Application are reasonable and will not impair existing rights, that such changes relate to the same local source of supply, and that the Change Application should be and is hereby approved pursuant to K.S.A. 82a-708b and as provided herein.

This approval order (the "Change Approval") is attached as an exhibit to, is incorporated in, and is subject to the terms of that certain Master Order Contingently Approving Change Applications Regarding R9 Water Rights (the "Master Order"), issued by the Chief Engineer concurrently with this Change Approval. The effective date of the changes approved herein for the Water Right shall be as provided in the Master Order. Upon effectiveness as provided in the Master Order:

1. The authorized use made of water for the Water Right shall be:

Municipal Use,

and the authorized locations of the places of use shall be those that are specifically described in **Appendix F** to the Master Order,

and the location of the point of diversion for the Water Right shall be authorized from one (1) well located as follows:

one (1) well (Well K) located in the Northwest Quarter of the Southwest Quarter of the Northeast Quarter (NW¼SW¼NE¼) of Section 11, more particularly described as being near a point 3,646 feet North and 2,143 feet West of the Southeast corner of said section, in a quantity not to exceed 44.348 million gallons (136.1 acre-feet) of groundwater per calendar year at a diversion rate not in excess of 700 gallons per minute (1.56 c.f.s.), Township 26 South, Range 20 West, Edwards County, Kansas,

to be completed within the mapped boundaries as shown on the maps marked Exhibits Q, and R accompanying the Change Application, and pursuant to the Master Order.

File No. 22,334 Page No. 2

2. Due to the aforementioned changes, the Water Right shall be reduced to a total authorized quantity not to exceed 44.348 million gallons (136.1 acre-feet) of water per calendar year.

- 3. Due to the aforementioned changes, the Water Right shall be reduced to a total authorized rate of diversion not to exceed 700 gallons per minute (1.56 c.f.s.).
- 4. Due to the aforementioned changes, this Change Approval removes the following Limitation, (as that term is defined in the Master Order), on the rate of diversion for the Water Right, which Limitation is set forth as follows in the Certificate:

This appropriation right is further limited to a diversion rate which when the wells operate simultaneously will provide a diversion rate not in excess of 890 gallons per minute (1.98 c.f.s.) for irrigation use on the property described herein.

- 5. The following additional conditions of this Change Approval also shall apply to this Water Right:
 - a. Installation of the works for diversion of water shall be completed on or before December 31, 2029, or within any authorized extension of time granted by the Chief Engineer for good cause shown. The Water Right owner shall notify the Chief Engineer when construction of the diversion works has been completed.
 - b. All wells with a diversion rate of 100 gallons per minute or more drilled under the authority of this Change Approval shall have a tube or other device installed in a manner acceptable to, and in accordance with, specifications adopted by the Chief Engineer. This tube or device shall be suitable for making water level measurements and shall be maintained in a condition satisfactory to the Chief Engineer.
 - c. The Water Right owner shall submit to the Chief Engineer a copy of the well log required by the Kansas Department of Health and Environment under the authority of K.S.A. 82a-1212, currently form WWC-5, within 30 days following the drilling of the well at the location authorized herein.
 - d. All diversion works into which any type of chemical or other foreign substance will be injected into the water pumped from the diversion works shall be equipped with an in-line, automatic, quick-closing check valve capable of preventing pollution of the source of the water supply. The type of valve installed shall meet specifications adopted by the Chief Engineer and shall be maintained in an operating condition satisfactory to the Chief Engineer.
 - e. Prior to the use of water, the Water Right owner shall properly install an acceptable water meter on the diversion works authorized for this Water Right, in strict accordance with K.A.R. 5-1-4 through 5-1-12. The Water Right owner shall notify the Chief Engineer when installation of the water meter has been completed. The Water Right owner shall maintain the water meter in an operating condition satisfactory to the Chief Engineer at all times during diversion of water and shall maintain records from which the total quantity of water diverted may be determined. The Water Right owner shall also annually report to the Chief Engineer the reading of said water meter and the total quantity of water diverted. Such records shall be furnished to the Chief Engineer by March 1 following the end of each calendar year.
- 6. Further, the following Limitations shall apply to this Water Right, for which Limitations the Chief Engineer specifically retains jurisdiction and authority to review and modify, as provided in the Master Order:

File No. 22,334 Page No. 3

As provided in the Master Order, this Water Right is subject to a Limitation such that when this Water Right is combined with Water Right, File No. 22,333, the total rate of diversion shall not exceed 700 gallons per minute (1.56 c.f.s.) for municipal use from the point of diversion authorized herein.

As provided in the Master Order, the authorized quantity of water for municipal use under this Water Right is subject to a Limitation such that when this Water Right is combined with Water Right, File Nos.: 21,729-D1; 21,729-D2; 21,730; 21,731; 21,732-D1; 21,732-D2; 21,733; 21,734; 21,841; 21,842; 22,325; 22,326; 22,327; 22,329; 22,330; 22,331; 22,332; 22,333; 22,335; 22,338; 22,339; 22,340; 22,341; 22,342; 22,343; 22,345; 22,346; 27,760; 29,816; 30,083; and 30,084 the water used shall not exceed a rolling ten-year aggregate Limitation of 15,640.848 million gallons (48,000 acre-feet) during any, each, and every ten (10) consecutive calendar years (the "Ten-Year Rolling Aggregate Limitation" as defined in the Master Order) at the places of use authorized herein.

As provided in the Master Order, the authorized quantity of water for municipal use under this Water Right is subject to a Limitation such that when this Water Right is combined with Vested Right, File No. RS 008; and Water Right, File Nos. 206; 1,267; 1,861; 17,586; 17,587; 21,729-D1; 21,729-D2; 21,730; 21,731; 21,732-D1; 21;732-D2; 21,733; 21,734; 21,841; 21,842; 22,325; 22,326; 22,327; 22,329; 22,330; 22,331; 22,332; and 22,333 the water used shall not exceed 600.000 million gallons (1,841.3 acre-feet) per calendar year (the "Reasonable-Need Limitation" for the City of Russell, as such term is defined and calculated in the Master Order).

As provided in the Master Order, the authorized quantity of water for municipal use under this Water Right is subject to a Limitation such that when this Water Right is combined with Vested Right, File No. EL 002 and Water Right, File Nos. 1,248; 5,757; 18,857; 18,858; 21,729-D1; 21,729-D2; 21,730; 21,731; 21,732-D1; 21,732-D2; 21,733; 21,734; 21,841; 21,842; 22,325; 22,326; 22,327; 22,329; 22,330; 22,331; 22,332; and 22,333 the water used shall not exceed 1,847.650 million gallons (5,670.23 acre-feet) per calendar year (the "Reasonable-Need Limitation" for the City of Hays, as such term is defined and calculated in the Master Order).

- 7. In all other respects, the Certificate, as modified and amended by the aforementioned orders, including the Master Order, remains as issued.
- 8. This Change Approval is contingent and conditioned upon the terms of the Master Order and will not become effective unless and until such time as the Master Order becomes effective.
- 9. Any person who is aggrieved by this Change Approval may file a petition for administrative review by the Secretary pursuant to K.S.A. 82a-708b, K.S.A. 2016 Supp. 82a-1901, and K.S.A. 77-527. K.S.A. 2016 Supp. 82a-1901 applies because the proceeding regarding this matter began before the 2017 amendments became effective. Any petition for administrative review by the Secretary must include a statement of its basis as provided in K.S.A. 77-527(c). This Change Approval will become a final order, without further notice, unless a petition for administrative review by the Secretary pursuant to K.S.A. 82a-708b, K.S.A. 2016 Supp. 82a-1901, and K.S.A. 77-527 is filed within 15 days after the date of service shown on the Certificate of Service. Any request for administrative review by the Secretary must be in writing and submitted to the attention of:

Chief Legal Counsel, Kansas Department of Agriculture, 1320 Research Park Drive, Manhattan, Kansas 66502, Fax: (785) 564-6777,

with copies to those shown in the Certificate of Service.

Dated at Manhattan, Kansas, this 27th day of March, 2019.

DAVID W. BARFIELD:	mand un Salied
	· E = David vv. Darnold, i .L.

State of Kansas

, SS

County of Riley

The foregoing instrument was acknowledged before me this 27th day of March, 2019, by David W. Barfield, P.E., Chief Engineer, Division of Water Resources, Kansas Department of Agriculture.



Notary Rublic

CERTIFICATE OF SERVICE

On this 28 day of ~, 2019, I hereby certify that the attached original Approval of Application to Change the Place of Use, the Point of Diversion or the Use Made of the Water Under an Existing Water Right, Water Right, File No. 22,334, dated ~ 27 , 2019, was mailed postage prepaid, first class, US mail to the following:

Toby Dougherty, City Manager CITY OF HAYS City Hall, 16th & Main P.O. Box 490 Hays, KS 67601

With photocopies to:

Jon Quinday, City Manager CITY OF RUSSELL 133 W. 8th Street P.O. Box 112 Russell, KS 67665

David M. Traster FOULSTON SIEFKIN LLP 1551 N. Waterfront Parkway, Suite 100 Wichita, Kansas 67206-4466

Daniel J. Buller FOULSTON SIEFKIN LLP 9225 Indian Creek Parkway, Suite 600 Overland Park, Kansas 66210

John T. Bird Todd Powell GLASSMAN BIRD AND POWELL, LLP Attention: Attorneys for the City of Hays, Kansas 200 West Thirteenth Street Hays, KS 67601-0727

Kenneth L. Cole WOELK & COLE 4 S. Kansas St. P.O. Box 431 Russell, KS 67665-0431

Stafford Field Office Stockton Field Office Big Bend Groundwater Management District No. 5

Kon Con RDA-Staff

KANSAS DEPARTMENT OF AGRICULTURE Mike Beam, Acting Secretary of Agriculture

DIVISION OF WATER RESOURCESDavid W. Barfield, Chief Engineer

APPROVAL OF APPLICATION TO CHANGE THE PLACE OF USE, THE POINT OF DIVERSION AND THE USE MADE OF THE WATER UNDER AN EXISTING WATER RIGHT

WATER RIGHT FILE NO. 22,335

The Chief Engineer, Division of Water Resources, Kansas Department of Agriculture, after due consideration of the written Application for Approval to Change the Place of Use, the Point of Diversion or the Use Made of the Water Under an Existing Water Right, submitted by Toby Dougherty, City Manager, on behalf of the City of Hays, 1507 Main Street, Hays, Kansas 67601, and by Jon Quinday, City Manager, on behalf of the City of Russell, 133 W. 8th Street, Russell, Kansas 67665, and received in this office on June 26, 2015, as amended (the "Change Application"), for approval of changes in the location of the place of use, the point of diversion, and the use made of water under the Certificate of Appropriation issued on June 11, 1987 (the "Certificate"), pursuant to the application for permit to appropriate water for beneficial use regarding the above-mentioned Water Right, File No. 22,335 (the "Water Right"), finds that the changes requested in the Change Application are reasonable and will not impair existing rights, that such changes relate to the same local source of supply, and that the Change Application should be and is hereby approved pursuant to K.S.A. 82a-708b and as provided herein.

This approval order (the "Change Approval") is attached as an exhibit to, is incorporated in, and is subject to the terms of that certain Master Order Contingently Approving Change Applications Regarding R9 Water Rights (the "Master Order"), issued by the Chief Engineer concurrently with this Change Approval. The effective date of the changes approved herein for the Water Right shall be as provided in the Master Order. Upon effectiveness as provided in the Master Order:

1. The authorized use made of water for the Water Right shall be:

Municipal Use,

and the authorized locations of the places of use shall be those that are specifically described in **Appendix F** to the Master Order,

and the location of the point of diversion for the Water Right shall be authorized from one (1) well located as follows:

one (1) well (Well K) located in the Northwest Quarter of the Southwest Quarter of the Northeast Quarter (NW¼SW¼NE¼) of Section 11, more particularly described as being near a point 3,646 feet North and 2,143 feet West of the Southeast corner of said section, in a quantity not to exceed 46.466 million gallons (142.6 acre-feet) of groundwater per calendar year at a diversion rate not in excess of 700 gallons per minute (1.56 c.f.s.), Township 26 South, Range 20 West, Edwards County, Kansas,

File No. 22,335 Page No. 2

to be completed within the mapped boundaries as shown on the maps marked Exhibits P, and Q accompanying the Change Application, and pursuant to the Master Order.

- 2. Due to the aforementioned changes, the Water Right shall be reduced to a total authorized quantity not to exceed 46.466 million gallons (142.6 acre-feet) of water per calendar year.
- 3. Due to the aforementioned changes, the Water Right shall be reduced to a total authorized rate of diversion not to exceed 700 gallons per minute (1.56 c.f.s.).
- 4. Due to the aforementioned changes, this Change Approval removes the following Limitation, (as that term is defined in the Master Order), on the rate of diversion for the Water Right, which Limitation is set forth as follows in the Certificate:

This appropriation right is further limited to a diversion rate which when the wells operate simultaneously will provide a diversion rate not in excess of 1,000 gallons per minute (2.23 c.f.s.) for irrigation use on the property described herein.

- 5. The following additional conditions of this Change Approval also shall apply to this Water Right:
 - a. Installation of the works for diversion of water shall be completed on or before December 31, 2029, or within any authorized extension of time granted by the Chief Engineer for good cause shown. The Water Right owner shall notify the Chief Engineer when construction of the diversion works has been completed.
 - b. All wells with a diversion rate of 100 gallons per minute or more drilled under the authority of this Change Approval shall have a tube or other device installed in a manner acceptable to, and in accordance with, specifications adopted by the Chief Engineer. This tube or device shall be suitable for making water level measurements and shall be maintained in a condition satisfactory to the Chief Engineer.
 - c. The Water Right owner shall submit to the Chief Engineer a copy of the well log required by the Kansas Department of Health and Environment under the authority of K.S.A. 82a-1212, currently form WWC-5, within 30 days following the drilling of the well at the location authorized herein.
 - d. All diversion works into which any type of chemical or other foreign substance will be injected into the water pumped from the diversion works shall be equipped with an in-line, automatic, quick-closing check valve capable of preventing pollution of the source of the water supply. The type of valve installed shall meet specifications adopted by the Chief Engineer and shall be maintained in an operating condition satisfactory to the Chief Engineer.
 - e. Prior to the use of water, the Water Right owner shall properly install an acceptable water meter on the diversion works authorized for this Water Right, in strict accordance with K.A.R. 5-1-4 through 5-1-12. The Water Right owner shall notify the Chief Engineer when installation of the water meter has been completed. The Water Right owner shall maintain the water meter in an operating condition satisfactory to the Chief Engineer at all times during diversion of water and shall maintain records from which the total quantity of water diverted may be determined. The Water Right owner shall also annually report to the Chief Engineer the reading of said water meter and the total quantity of water diverted. Such records shall be furnished to the Chief Engineer by March 1 following the end of each calendar year.

File No. 22,335 Page No. 3

6. Further, the following Limitations (as the terms is defined in the Master Order) shall apply to this Water Right, for which Limitations the Chief Engineer specifically retains jurisdiction and authority to review and modify, as provided in the Master Order:

As provided in the Master Order, this Water Right is subject to a Limitation such that when this Water Right is combined with Water Right, File Nos. 22,333 and 22,334, the total rate of diversion shall not exceed 700 gallons per minute (1.56 c.f.s.) for municipal use from the point of diversion authorized herein.

As provided in the Master Order, the authorized quantity of water for municipal use under this Water Right is subject to a Limitation such that when this Water Right is combined with Water Right, File Nos.: 21,729-D1; 21,729-D2; 21,730; 21,731; 21,732-D1; 21,732-D2; 21,733; 21,734; 21,841; 21,842; 22,325; 22,326; 22,327; 22,329; 22,330; 22,331; 22,332; 22,333; 22,334; 22,338; 22,339; 22,340; 22,341; 22,342; 22,343; 22,345; 22,346; 27,760; 29,816; 30,083; and 30,084 the water used shall not exceed a rolling ten-year aggregate Limitation of 15,640.848 million gallons (48,000 acre-feet) during any, each, and every ten (10) consecutive calendar years; (the "Ten-Year Rolling Aggregate Limitation" as defined in the Master Order) at the places of use authorized herein.

As provided in the Master Order, the authorized quantity of water for municipal use under this Water Right is subject to a Limitation such that when this Water Right is combined with Vested Right, File No. RS 008; and Water Right, File Nos. 206; 1,267; 1,861; 17,586; 17,587; 21,729-D1; 21,729-D2; 21,730; 21,731; 21,732-D1; 21,732-D2; 21,733; 21,734; 21,841; 21,842; 22,325; 22,326; 22,327; 22,329; 22,330; 22,331; 22,332; 22,333; and 22,334 the water used shall not exceed 600.000 million gallons (1,841.3 acre-feet) per calendar year (the "Reasonable-Need Limitation" for the City of Russell, as such term is defined and calculated in the Master Order).

As provided in the Master Order, the authorized quantity of water for municipal use under this Water Right is subject to a Limitation such that when this Water Right is combined with Vested Right, File No. EL 002 and Water Right, File Nos. 1,248; 5,757; 18,857; 18,858; 21,729-D1; 21,729-D2; 21,730; 21,731; 21,732-D1; 21,732-D2; 21,733; 21,734; 21,841; 21,842; 22,325; 22,326; 22,327; 22,329; 22,330; 22,331; 22,332; 22,333; and 22,334 the water used shall not exceed 1,847.650 million gallons (5,670.23 acre-feet) per calendar year (the "Reasonable-Need Limitation" for the City of Hays, as such term is defined and calculated in the Master Order).

- 7. In all other respects, the Certificate, as modified and amended by the aforementioned orders, including the Master Order, remains as issued.
- 8. This Change Approval is contingent and conditioned upon the terms of the Master Order and will not become effective unless and until such time as the Master Order becomes effective.
- 9. Any person who is aggrieved by this Change Approval may file a petition for administrative review by the Secretary pursuant to K.S.A. 82a-708b, K.S.A. 2016 Supp. 82a-1901, and K.S.A. 77-527. K.S.A. 2016 Supp. 82a-1901 applies because the proceeding regarding this matter began before the 2017 amendments became effective. Any petition for administrative review by the Secretary must include a statement of its basis as provided in K.S.A. 77-527(c). This Change Approval will become a final order, without further notice, unless a petition for administrative review by the Secretary pursuant to K.S.A. 82a-708b, K.S.A. 2016 Supp. 82a-1901, and K.S.A. 77-527 is filed within 15 days after the date of service shown on the Certificate of Service. Any request for administrative review by the Secretary must be in writing and submitted to the attention of:

Chief Legal Counsel, Kansas Department of Agriculture, 1320 Research Park Drive, Manhattan, Kansas 66502, Fax: (785) 564-6777,

with copies to those shown in the Certificate of Service.

Dated at Manhattan, Kansas, this 27th day of March, 2019.

David W. Barfield, P.E.

Chief Engineer

Chief Resources

Chief Resources

Division of Water Resources

Description of Agriculture

State of Kansas

SS

County of Riley

The foregoing instrument was acknowledged before me this 27th day of March, 2019, by David W. Barfield, P.E., Chief Engineer, Division of Water Resources, Kansas Department of Agriculture.

KAREN HUNTER

My Appointment Expires

October 24, 2022

Notary Public

CERTIFICATE OF SERVICE

On this 28 day of \(\), 2019, I hereby certify that the attached original Approval of Application to Change the Place of Use, the Point of Diversion and the Use Made of the Water Under an Existing Water Right, Water Right, File No. 22,335, dated \(\)\(\)\(\) 27 \quad , 2019, was mailed postage prepaid, first class, US mail to the following:

Toby Dougherty, City Manager CITY OF HAYS City Hall, 16th & Main P.O. Box 490 Hays, KS 67601

With photocopies to:

Jon Quinday, City Manager CITY OF RUSSELL 133 W. 8th Street P.O. Box 112 Russell, KS 67665

David M. Traster FOULSTON SIEFKIN LLP 1551 N. Waterfront Parkway, Suite 100 Wichita, Kansas 67206-4466

Daniel J. Buller FOULSTON SIEFKIN LLP 9225 Indian Creek Parkway, Suite 600 Overland Park, Kansas 66210

John T. Bird Todd Powell GLASSMAN BIRD AND POWELL, LLP Attention: Attorneys for the City of Hays, Kansas 200 West Thirteenth Street Hays, KS 67601-0727

Kenneth L. Cole WOELK & COLE 4 S. Kansas St. P.O. Box 431 Russell, KS 67665-0431

Stafford Field Office Stockton Field Office Big Bend Groundwater Management District No. 5

Harer Carlo

KANSAS DEPARTMENT OF AGRICULTURE Mike Beam, Acting Secretary of Agriculture

DIVISION OF WATER RESOURCESDavid W. Barfield, Chief Engineer

APPROVAL OF APPLICATION TO CHANGE THE PLACE OF USE, THE POINT OF DIVERSION AND THE USE MADE OF THE WATER UNDER AN EXISTING WATER RIGHT

WATER RIGHT FILE NO. 22.338

The Chief Engineer, Division of Water Resources, Kansas Department of Agriculture, after due consideration of the written Application for Approval to Change the Place of Use, the Point of Diversion or the Use Made of the Water Under an Existing Water Right, submitted by Toby Dougherty, City Manager, on behalf of the City of Hays, 1507 Main Street, Hays, Kansas 67601, and by Jon Quinday, City Manager, on behalf of the City of Russell, 133 W. 8th Street, Russell, Kansas 67665, and received in this office on June 26, 2015, as amended (the "Change Application"), for approval of changes in the location of the place of use, the point of diversion, and the use made of water under the Certificate of Appropriation issued on November 1, 1994 (the "Certificate"), pursuant to the application for permit to appropriate water for beneficial use regarding the above-mentioned Water Right, File No. 22,338 (the "Water Right"), finds that the changes requested in the Change Application are reasonable and will not impair existing rights, that such changes relate to the same local source of supply, and that the Change Application should be and is hereby approved pursuant to K.S.A. 82a-708b and as provided herein.

This approval order (the "Change Approval") is attached as an exhibit to, is incorporated in, and is subject to the terms of that certain Master Order Contingently Approving Change Applications Regarding R9 Water Rights (the "Master Order"), issued by the Chief Engineer concurrently with this Change Approval. The effective date of the changes approved herein for the Water Right shall be as provided in the Master Order. Upon effectiveness as provided in the Master Order:

1. The authorized use made of water for the Water Right shall be:

Municipal Use,

and the authorized locations of the places of use shall be those that are specifically described in **Appendix F** to the Master Order,

and the location of the point of diversion for the Water Right shall be authorized from one (1) well located as follows:

one (1) well (Well L) located in the Southwest Quarter of the Northeast Quarter of the Southeast Quarter (SW½NE½SE½) of Section 10, more particularly described as being near a point 1,863 feet North and 883 feet West of the Southeast corner of said section, in a quantity not to exceed 37.994 million gallons (116.6 acre-feet) of groundwater per calendar year at a diversion rate not in excess of 950 gallons per minute (2.12 c.f.s.), Township 26 South, Range 20 West, Edwards County, Kansas,

to be completed within the mapped boundaries as shown on the maps marked Exhibits P, and Q accompanying the Change Application, and pursuant to the Master Order.

File No. 22,338 Page No. 2

2. Due to the aforementioned changes, the Water Right shall be reduced to a total authorized quantity not to exceed 37.994 million gallons (116.6 acre-feet) of water per calendar year.

- 3. Due to the aforementioned changes, the Water Right shall be reduced to a total authorized rate of diversion not to exceed 950 gallons per minute (2.12 c.f.s.).
- 4. Due to the aforementioned changes, this Change Approval removes the following Limitation, (as that term is defined in the Master Order), on the rate of diversion for the Water Right, which Limitation is set forth as follows in the Certificate:

This appropriation right is further limited to a diversion rate which when the wells operate simultaneously will provide a diversion rate not in excess of 950 gallons per minute (2.12 c.f.s.), for irrigation use on the property described herein.

- 5. The following additional conditions of this Change Approval also shall apply to this Water Right:
 - a. Installation of the works for diversion of water shall be completed on or before December 31, 2029, or within any authorized extension of time granted by the Chief Engineer for good cause shown. The Water Right owner shall notify the Chief Engineer when construction of the diversion works has been completed.
 - b. All wells with a diversion rate of 100 gallons per minute or more drilled under the authority of this Change Approval shall have a tube or other device installed in a manner acceptable to, and in accordance with, specifications adopted by the Chief Engineer. This tube or device shall be suitable for making water level measurements and shall be maintained in a condition satisfactory to the Chief Engineer.
 - c. The Water Right owner shall submit to the Chief Engineer a copy of the well log required by the Kansas Department of Health and Environment under the authority of K.S.A. 82a-1212, currently form WWC-5, within 30 days following the drilling of the well at the location authorized herein.
 - d. All diversion works into which any type of chemical or other foreign substance will be injected into the water pumped from the diversion works shall be equipped with an in-line, automatic, quick-closing check valve capable of preventing pollution of the source of the water supply. The type of valve installed shall meet specifications adopted by the Chief Engineer and shall be maintained in an operating condition satisfactory to the Chief Engineer.
 - e. Prior to the use of water, the Water Right owner shall properly install an acceptable water meter on the diversion works authorized for this Water Right, in strict accordance with K.A.R. 5-1-4 through 5-1-12. The Water Right owner shall notify the Chief Engineer when installation of the water meter has been completed. The Water Right owner shall maintain the water meter in an operating condition satisfactory to the Chief Engineer at all times during diversion of water and shall maintain records from which the total quantity of water diverted may be determined. The Water Right owner shall also annually report to the Chief Engineer the reading of said water meter and the total quantity of water diverted. Such records shall be furnished to the Chief Engineer by March 1 following the end of each calendar year.
- 6. Further, the following Limitations shall apply to this Water Right, for which Limitations the Chief Engineer specifically retains jurisdiction and authority to review and modify, as provided in the Master Order:

File No. 22,338 Page No. 3

As provided in the Master Order, the authorized quantity of water for municipal use under this Water Right is subject to a Limitation such that when this Water Right is combined with Water Right, File Nos.: 21,729-D1; 21,729-D2; 21,730; 21,731; 21,732-D1; 21,732-D2; 21,733; 21,734; 21,841; 21,842; 22,325; 22,326; 22,327; 22,329; 22,330; 22,331; 22,332; 22,333; 22,334; 22,335; 22,339; 22,340; 22,341; 22,342; 22,343; 22,345; 22,346; 27,760; 29,816; 30,083; and 30,084 the water used shall not exceed a rolling ten-year aggregate Limitation of 15,640.848 million gallons (48,000 acre-feet) during any, each, and every ten (10) consecutive calendar years (the "Ten-Year Rolling Aggregate Limitation" as defined in the Master Order) at the places of use authorized herein.

As provided in the Master Order, the authorized quantity of water for municipal use under this Water Right is subject to a Limitation such that when this Water Right is combined with Vested Right, File No. RS 008; and Water Right, File Nos. 206; 1,267; 1,861; 17,586; 17,587; 21,729-D1; 21,729-D2; 21,730; 21,731; 21,732-D1; 21,732-D2; 21,733; 21,734; 21,841; 21,842; 22,325; 22,326; 22,327; 22,329; 22,330; 22,331; 22,332; 22,333; 22,334; and 22,335 the water used shall not exceed 600.000 million gallons (1,841.3 acre-feet) per calendar year (the "Reasonable-Need Limitation" for the City of Russell, as such term is defined and calculated in the Master Order).

As provided in the Master Order, the authorized quantity of water for municipal use under this Water Right is subject to a Limitation such that when this Water Right is combined with Vested Right, File No. EL 002 and Water Right, File Nos. 1,248; 5,757; 18,857; 18,858; 21,729-D1; 21,729-D2; 21,730; 21,731; 21,732-D1; 21,732-D2; 21,733; 21,734; 21,841; 21,842; 22,325; 22,326; 22,327; 22,329; 22,330; 22,331; 22,332; 22,333; 22,334; and 22,335 the water used shall not exceed 1,847.650 million gallons (5,670.23 acre-feet) per calendar year (the "Reasonable-Need Limitation" for the City of Hays, as such term is defined and calculated in the Master Order).

- 7. In all other respects, the Certificate, as modified and amended by the aforementioned orders, including the Master Order, remains as issued.
- 8. This Change Approval is contingent and conditioned upon the terms of the Master Order and will not become effective unless and until such time as the Master Order becomes effective.
- 9. Any person who is aggrieved by this Change Approval may file a petition for administrative review by the Secretary pursuant to K.S.A. 82a-708b, K.S.A. 2016 Supp. 82a-1901, and K.S.A. 77-527. K.S.A. 2016 Supp. 82a-1901 applies because the proceeding regarding this matter began before the 2017 amendments became effective. Any petition for administrative review by the Secretary must include a statement of its basis as provided in K.S.A. 77-527(c). This Change Approval will become a final order, without further notice, unless a petition for administrative review by the Secretary pursuant to K.S.A. 82a-708b, K.S.A. 2016 Supp. 82a-1901, and K.S.A. 77-527 is filed within 15 days after the date of service shown on the Certificate of Service. Any request for administrative review by the Secretary must be in writing and submitted to the attention of:

Chief Legal Counsel, Kansas Department of Agriculture, 1320 Research Park Drive, Manhattan, Kansas 66502, Fax: (785) 564-6777,

with copies to those shown in the Certificate of Service.

Dated at Manhattan, Kansas, this 27th day of March, 2019.

David W. Barfield, P.E.
Chief Engineer
Division of Water Resources

Chartmen of Kansas Department of Agriculture

State of Kansas)) SS County of Riley)

The foregoing instrument was acknowledged before me this 27th day of March, 2019, by David W. Barfield, P.E., Chief Engineer, Division of Water Resources, Kansas Department of Agriculture.

KAREN HUNTER
My Appointment Expires
October 24, 2022
Notary Public

CERTIFICATE OF SERVICE

On this 25 day of 2019, I hereby certify that the attached original Approval of Application to Change the Place of Use, the Point of Diversion and the Use Made of the Water Under an Existing Water Right, Water Right, File No. 22,338, dated 27, 2019, was mailed postage prepaid, first class, US mail to the following:

Toby Dougherty, City Manager CITY OF HAYS City Hall, 16th & Main P.O. Box 490 Hays, KS 67601

With photocopies to:

Jon Quinday, City Manager CITY OF RUSSELL 133 W. 8th Street P.O. Box 112 Russell, KS 67665

David M. Traster FOULSTON SIEFKIN LLP 1551 N. Waterfront Parkway, Suite 100 Wichita, Kansas 67206-4466

Daniel J. Buller FOULSTON SIEFKIN LLP 9225 Indian Creek Parkway, Suite 600 Overland Park, Kansas 66210

John T. Bird Todd Powell GLASSMAN BIRD AND POWELL, LLP Attention: Attorneys for the City of Hays, Kansas 200 West Thirteenth Street Hays, KS 67601-0727

Kenneth L. Cole WOELK & COLE 4 S. Kansas St. P.O. Box 431 Russell, KS 67665-0431

Stafford Field Office Stockton Field Office Big Bend Groundwater Management District No. 5

Haven Words

KANSAS DEPARTMENT OF AGRICULTURE Mike Beam, Acting Secretary of Agriculture

DIVISION OF WATER RESOURCES David W. Barfield, Chief Engineer

APPROVAL OF APPLICATION TO CHANGE THE PLACE OF USE, THE POINT OF DIVERSION AND THE USE MADE OF THE WATER UNDER AN EXISTING WATER RIGHT

WATER RIGHT FILE NO. 22,339

The Chief Engineer, Division of Water Resources, Kansas Department of Agriculture, after due consideration of the written Application for Approval to Change the Place of Use, the Point of Diversion or the Use Made of the Water Under an Existing Water Right, submitted by Toby Dougherty, City Manager, on behalf of the City of Hays, 1507 Main Street, Hays, Kansas 67601, and by Jon Quinday, City Manager, on behalf of the City of Russell, 133 W. 8th Street, Russell, Kansas 67665, and received in this office on June 26, 2015, as amended (the "Change Application"), for approval of changes in the location of the place of use, the point of diversion, and the use made of water under the Certificate of Appropriation issued on May 21, 1987 (the "Certificate"), pursuant to the application for permit to appropriate water for beneficial use regarding the above-mentioned Water Right, File No. 22,339 (the "Water Right"), finds that the changes requested in the Change Application are reasonable and will not impair existing rights, that such changes relate to the same local source of supply, and that the Change Application should be and is hereby approved pursuant to K.S.A. 82a-708b and as provided herein.

This approval order (the "Change Approval") is attached as an exhibit to, is incorporated in, and is subject to the terms of that certain Master Order Contingently Approving Change Applications Regarding R9 Water Rights (the "Master Order"), issued by the Chief Engineer concurrently with this Change Approval. The effective date of the changes approved herein for the Water Right shall be as provided in the Master Order. Upon effectiveness as provided in the Master Order:

1. The authorized use made of water for the Water Right shall be:

Municipal Use,

and the authorized locations of the places of use shall be those that are specifically described in **Appendix F** to the Master Order,

and the location of the point of diversion for the Water Right shall be authorized from one (1) well located as follows:

one (1) well (Well L) located in the Southwest Quarter of the Northeast Quarter of the Southeast Quarter (SW¼NE¼SE½) of Section 10, more particularly described as being near a point 1,863 feet North and 883 feet West of the Southeast corner of said section, in a quantity not to exceed 38.711 million gallons (118.8 acre-feet) of groundwater per calendar year at a diversion rate not in excess of 680 gallons per minute (1.52 c.f.s.), Township 26 South, Range 20 West, Edwards County, Kansas,

to be completed within the mapped boundaries as shown on the maps marked Exhibits O, and P accompanying the Change Application, and pursuant to the Master Order.

File No. 22,339 Page No. 2

2. Due to the aforementioned changes, the Water Right shall be reduced to a total authorized quantity not to exceed 38.711 million gallons (118.8 acre-feet) of water per calendar year.

- 3. The following additional conditions of this Change Approval also shall apply to this Water Right:
 - a. Installation of the works for diversion of water shall be completed on or before December 31, 2029, or within any authorized extension of time granted by the Chief Engineer for good cause shown. The Water Right owner shall notify the Chief Engineer when construction of the diversion works has been completed.
 - b. All wells with a diversion rate of 100 gallons per minute or more drilled under the authority of this Change Approval shall have a tube or other device installed in a manner acceptable to, and in accordance with, specifications adopted by the Chief Engineer. This tube or device shall be suitable for making water level measurements and shall be maintained in a condition satisfactory to the Chief Engineer.
 - c. The Water Right owner shall submit to the Chief Engineer a copy of the well log required by the Kansas Department of Health and Environment under the authority of K.S.A. 82a-1212, currently form WWC-5, within 30 days following the drilling of the well at the location authorized herein.
 - d. All diversion works into which any type of chemical or other foreign substance will be injected into the water pumped from the diversion works shall be equipped with an in-line, automatic, quick-closing check valve capable of preventing pollution of the source of the water supply. The type of valve installed shall meet specifications adopted by the Chief Engineer and shall be maintained in an operating condition satisfactory to the Chief Engineer.
 - e. Prior to the use of water, the Water Right owner shall properly install an acceptable water meter on the diversion works authorized for this Water Right, in strict accordance with K.A.R. 5-1-4 through 5-1-12. The Water Right owner shall notify the Chief Engineer when installation of the water meter has been completed. The Water Right owner shall maintain the water meter in an operating condition satisfactory to the Chief Engineer at all times during diversion of water and shall maintain records from which the total quantity of water diverted may be determined. The Water Right owner shall also annually report to the Chief Engineer the reading of said water meter and the total quantity of water diverted. Such records shall be furnished to the Chief Engineer by March 1 following the end of each calendar year.
- 4. Further, the following Limitations (as that term is defined in the Master Order), shall apply to this Water Right, for which Limitations the Chief Engineer specifically retains jurisdiction and authority to review and modify, as provided in the Master Order:

As provided in the Master Order, this Water Right is subject to a Limitation such that when this Water Right is combined with Water Right, File No. 22,338, the total rate of diversion shall not exceed 950 gallons per minute (2.12 c.f.s.) for municipal use from the point of diversion authorized herein.

File No. 22,339 Page No. 3

As provided in the Master Order, the authorized quantity of water for municipal use under this Water Right is subject to a Limitation such that when this Water Right is combined with Water Right, File Nos.: 21,729-D1; 21,729-D2; 21,730; 21,731; 21,732-D1; 21,732-D2; 21,733; 21,734; 21,841; 21,842; 22,325; 22,326; 22,327; 22,329; 22,330; 22,331; 22,332; 22,333; 22,334; 22,335; 22,338; 22,340; 22,341; 22,342; 22,343; 22,345; 22,346; 27,760; 29,816; 30,083; and 30,084 the water used shall not exceed a rolling ten-year aggregate Limitation of 15,640 848 million gallons (48,000 acre-feet) during any, each, and every ten (10) consecutive calendar years (the "Ten-Year Rolling Aggregate Limitation" as defined in the Master Order) at the places of use authorized herein.

As provided in the Master Order, the authorized quantity of water for municipal use under this Water Right is subject to a Limitation such that when this Water Right is combined with Vested Right, File No. RS 008; and Water Right, File Nos. 206; 1,267; 1,861; 17,586; 17,587; 21,729-D1; 21,729-D2; 21,730; 21,731; 21,732-D1; 21,732-D2; 21,733; 21,734; 21,841; 21,842; 22,325; 22,326; 22,327; 22,329; 22,330; 22,331; 22,332; 22,333; 22,334; 22,335 and 22,338 the water used shall not exceed 600.000 million gallons (1,841.3 acrefeet) per calendar year (the "Reasonable-Need Limitation" for the City of Russell, as such term is defined and calculated in the Master Order).

As provided in the Master Order, the authorized quantity of water for municipal use under this Water Right is subject to a Limitation such that when this Water Right is combined with Vested Right, File No. EL 002 and Water Right, File Nos. 1,248; 5,757; 18,857; 18,858; 21,729-D1; 21,729-D2; 21,730; 21,731; 21,732-D1; 21,732-D2; 21,733; 21,734; 21,841; 21,842; 22,325; 22,326; 22,327; 22,329; 22,330; 22,331; 22,332; 22,333; 22,334; 22,335; and 22,338 the water used shall not exceed 1,847.650 million gallons (5,670.23 acre-feet) per calendar year (the "Reasonable-Need Limitation" for the City of Hays, as such term is defined and calculated in the Master Order).

- 5. In all other respects, the Certificate, as modified and amended by the aforementioned orders, including the Master Order, remains as issued.
- 6. This Change Approval is contingent and conditioned upon the terms of the Master Order and will not become effective unless and until such time as the Master Order becomes effective.
- 7. Any person who is aggrieved by this Change Approval may file a petition for administrative review by the Secretary pursuant to K.S.A. 82a-708b, K.S.A. 2016 Supp. 82a-1901, and K.S.A. 77-527. K.S.A. 2016 Supp. 82a-1901 applies because the proceeding regarding this matter began before the 2017 amendments became effective. Any petition for administrative review by the Secretary must include a statement of its basis as provided in K.S.A. 77-527(c). This Change Approval will become a final order, without further notice, unless a petition for administrative review by the Secretary pursuant to K.S.A. 82a-708b, K.S.A. 2016 Supp. 82a-1901, and K.S.A. 77-527 is filed within 15 days after the date of service shown on the Certificate of Service. Any request for administrative review by the Secretary must be in writing and submitted to the attention of:

Chief Legal Counsel, Kansas Department of Agriculture, 1320 Research Park Drive, Manhattan, Kansas 66502, Fax: (785) 564-6777,

with copies to those shown in the Certificate of Service.

Dated at Manhattan, Kansas, this 27th day of March , 2019.

David W. Barfield, P.E.

Chief Engineer

CHIEF ENGINEER

State of Kansas

State of Kansas

SS

County of Riley

The foregoing instrument was acknowledged before me this 27th day of March, 2019, by David W. Barfield, P.E., Chief Engineer, Division of Water Resources, Kansas Department of Agriculture.

MOTARY My Appointment Expires Notary Public October 24, 2022

CERTIFICATE OF SERVICE

On this 28 day of Cococc. 2019, I hereby certify that the attached original Approval of Application to Change the Place of Use, the Point of Diversion and the Use Made of the Water Under an Existing Water Right, Water Right, File No. 22,339, dated Cococc 27, 2019, was mailed postage prepaid, first class, US mail to the following:

Toby Dougherty, City Manager CITY OF HAYS City Hall, 16th & Main P.O. Box 490 Hays, KS 67601

With photocopies to:

Jon Quinday, City Manager CITY OF RUSSELL 133 W. 8th Street P.O. Box 112 Russell, KS 67665

David M. Traster FOULSTON SIEFKIN LLP 1551 N. Waterfront Parkway, Suite 100 Wichita, Kansas 67206-4466

Daniel J. Buller FOULSTON SIEFKIN LLP 9225 Indian Creek Parkway, Suite 600 Overland Park, Kansas 66210

John T. Bird Todd Powell GLASSMAN BIRD AND POWELL, LLP Attention: Attorneys for the City of Hays, Kansas 200 West Thirteenth Street Hays, KS 67601-0727

Kenneth L. Cole WOELK & COLE 4 S. Kansas St. P.O. Box 431 Russell, KS 67665-0431

Stafford Field Office Stockton Field Office Big Bend Groundwater Management District No. 5

Laren Staff

KANSAS DEPARTMENT OF AGRICULTURE Mike Beam, Acting Secretary of Agriculture

DIVISION OF WATER RESOURCES
David W. Barfield, Chief Engineer

APPROVAL OF APPLICATION TO CHANGE THE PLACE OF USE, THE POINT OF DIVERSION AND THE USE MADE OF THE WATER UNDER AN EXISTING WATER RIGHT

WATER RIGHT FILE NO. 22.340

The Chief Engineer, Division of Water Resources, Kansas Department of Agriculture, after due consideration of the written Application for Approval to Change the Place of Use, the Point of Diversion or the Use Made of the Water Under an Existing Water Right, submitted by Toby Dougherty, City Manager, on behalf of the City of Hays, 1507 Main Street, Hays, Kansas 67601, and by Jon Quinday, City Manager, on behalf of the City of Russell, 133 W. 8th Street, Russell, Kansas 67665, and received in this office on June 26, 2015, as amended (the "Change Application"), for approval of changes in the location of the place of use, the point of diversion, and the use made of water under the Certificate of Appropriation issued on May 21, 1987 (the "Certificate"), pursuant to the application for permit to appropriate water for beneficial use regarding the above-mentioned Water Right, File No. 22,340 (the "Water Right"), finds that the changes requested in the Change Application are reasonable and will not impair existing rights, that such changes relate to the same local source of supply, and that the Change Application should be and is hereby approved pursuant to K.S.A. 82a-708b and as provided herein.

This approval order (the "Change Approval") is attached as an exhibit to, is incorporated in, and is subject to the terms of that certain Master Order Contingently Approving Change Applications Regarding R9 Water Rights (the "Master Order"), issued by the Chief Engineer concurrently with this Change Approval. The effective date of the changes approved herein for the Water Right shall be as provided in the Master Order. Upon effectiveness as provided in the Master Order:

1. The authorized use made of water for the Water Right shall be:

Municipal Use,

and the authorized locations of the places of use shall be those that are specifically described in **Appendix F** to the Master Order,

and the location of the point of diversion for the Water Right shall be authorized from one (1) well located as follows:

one (1) well (Well M) located in the Southwest Quarter of the Northeast Quarter of the Northeast Quarter (SW¼NE¼NE½) of Section 15, more particularly described as being near a point 4,367 feet North and 1,228 feet West of the Southeast corner of said section, in a quantity not to exceed 37.994 million gallons (116.6 acre-feet) of groundwater per calendar year at a diversion rate not in excess of 950 gallons per minute (2.12 c.f.s.), Township 26 South, Range 20 West, Edwards County, Kansas,

File No. 22,340 Page No. 2

to be completed within the mapped boundaries as shown on the maps marked Exhibits O, and P accompanying the Change Application, and pursuant to the Master Order.

- 2. Due to the aforementioned changes, the Water Right shall be reduced to a total authorized quantity not to exceed 37.994 million gallons (116.6 acre-feet) of water per calendar year.
- 3. The following additional conditions of this Change Approval also shall apply to this Water Right:
 - a. Installation of the works for diversion of water shall be completed on or before December 31, 2029, or within any authorized extension of time granted by the Chief Engineer for good cause shown. The Water Right owner shall notify the Chief Engineer when construction of the diversion works has been completed.
 - b. All wells with a diversion rate of 100 gallons per minute or more drilled under the authority of this Change Approval shall have a tube or other device installed in a manner acceptable to, and in accordance with, specifications adopted by the Chief Engineer. This tube or device shall be suitable for making water level measurements and shall be maintained in a condition satisfactory to the Chief Engineer.
 - c. The Water Right owner shall submit to the Chief Engineer a copy of the well log required by the Kansas Department of Health and Environment under the authority of K.S.A. 82a-1212, currently form WWC-5, within 30 days following the drilling of the well at the location authorized herein.
 - d. All diversion works into which any type of chemical or other foreign substance will be injected into the water pumped from the diversion works shall be equipped with an in-line, automatic, quick-closing check valve capable of preventing pollution of the source of the water supply. The type of valve installed shall meet specifications adopted by the Chief Engineer and shall be maintained in an operating condition satisfactory to the Chief Engineer.
 - e. Prior to the use of water, the Water Right owner shall properly install an acceptable water meter on the diversion works authorized for this Water Right, in strict accordance with K.A.R. 5-1-4 through 5-1-12. The Water Right owner shall notify the Chief Engineer when installation of the water meter has been completed. The Water Right owner shall maintain the water meter in an operating condition satisfactory to the Chief Engineer at all times during diversion of water and shall maintain records from which the total quantity of water diverted may be determined. The Water Right owner shall also annually report to the Chief Engineer the reading of said water meter and the total quantity of water diverted. Such records shall be furnished to the Chief Engineer by March 1 following the end of each calendar year.
- 4. Further, the following Limitations (as that term is defined in the Master Order), shall apply to this Water Right, for which Limitations the Chief Engineer specifically retains jurisdiction and authority to review and modify, as provided in the Master Order:

File No. 22,340 Page No. 3

As provided in the Master Order, the authorized quantity of water for municipal use under this Water Right is subject to a Limitation such that when this Water Right is combined with Water Right, File Nos.: 21,729-D1; 21,729-D2; 21,730; 21,731; 21,732-D1; 21,732-D2; 21,733; 21,734; 21,841; 21,842; 22,325; 22,326; 22,327; 22,329; 22,330; 22,331; 22,332; 22,333; 22,334; 22,335; 22,338; 22,339; 22,341; 22,342; 22,343; 22,345; 22,346; 27,760; 29,816; 30,083; and 30,084 the water used shall not exceed a rolling ten-year aggregate Limitation of 15,640,848 million gallons (48,000 acre-feet) during any, each, and every ten (10) consecutive calendar years (the "Ten-Year Rolling Aggregate Limitation" as defined in the Master Order) at the places of use authorized herein.

As provided in the Master Order, the authorized quantity of water for municipal use under this Water Right is subject to a Limitation such that when this Water Right is combined with Vested Right, File No. RS 008; and Water Right, File Nos. 206; 1,267; 1,861; 17,586; 17,587; 21,729-D1; 21,729-D2; 21,730; 21,731; 21,732-D1; 21,732-D2; 21,733; 21,734; 21,841; 21,842; 22,325; 22,326; 22,327; 22,329; 22,330; 22,331; 22,332; 22,333; 22,334; 22,335; 22,338; and 22,339 the water used shall not exceed 600.000 million gallons (1,841.3 acre-feet) per calendar year (the "Reasonable-Need Limitation" for the City of Russell, as such term is defined and calculated in the Master Order).

As provided in the Master Order, the authorized quantity of water for municipal use under this Water Right is subject to a Limitation such that when this Water Right is combined with Vested Right, File No. EL 002 and Water Right, File Nos. 1,248; 5,757; 18,857; 18,858; 21,729-D1; 21,729-D2; 21,730; 21,731; 21,732-D1; 21,732-D2; 21,733; 21,734; 21,841; 21,842; 22,325; 22,326; 22,327; 22,329; 22,330; 22,331; 22,332; 22,333; 22,334; 22,335; 22,338; and 22,339 the water used shall not exceed 1,847.650 million gallons (5,670.23 acre-feet) per calendar year (the "Reasonable-Need Limitation" for the City of Hays, as such term is defined and calculated in the Master Order).

- 5. In all other respects, the Certificate, as modified and amended by the aforementioned orders, including the Master Order, remains as issued.
- 6. This Change Approval is contingent and conditioned upon the terms of the Master Order and will not become effective unless and until such time as the Master Order becomes effective.
- 7. Any person who is aggrieved by this Change Approval may file a petition for administrative review by the Secretary pursuant to K.S.A. 82a-708b, K.S.A. 2016 Supp. 82a-1901, and K.S.A. 77-527. K.S.A. 2016 Supp. 82a-1901 applies because the proceeding regarding this matter began before the 2017 amendments became effective. Any petition for administrative review by the Secretary must include a statement of its basis as provided in K.S.A. 77-527(c). This Change Approval will become a final order, without further notice, unless a petition for administrative review by the Secretary pursuant to K.S.A. 82a-708b, K.S.A. 2016 Supp. 82a-1901, and K.S.A. 77-527 is filed within 15 days after the date of service shown on the Certificate of Service. Any request for administrative review by the Secretary must be in writing and submitted to the attention of:

Chief Legal Counsel, Kansas Department of Agriculture, 1320 Research Park Drive, Manhattan, Kansas 66502, Fax: (785) 564-6777,

with copies to those shown in the Certificate of Service.

Dated at Mar	nhattan, Kansas	s, this 27th day of March , 2019.
		s, this 27th day of March , 2019.
		CHIEF ENGINEER STATES OF WATER RESOurces Kansas Department of Agriculture
State of Kansas)) SS	DEPARTMENT OF ARTHUR
County of Riley) 33	·

The foregoing instrument was acknowledged before me this 27th day of March , 2019, by David W. Barfield, P.E., Chief Engineer, Division of Water Resources, Kansas Department of Agriculture.

KAREN HUNTER
My Appointment Expires
October 24, 2022
Notary Public

CERTIFICATE OF SERVICE

Toby Dougherty, City Manager CITY OF HAYS City Hall, 16th & Main P.O. Box 490 Hays, KS 67601

With photocopies to:

Jon Quinday, City Manager CITY OF RUSSELL 133 W. 8th Street P.O. Box 112 Russell, KS 67665

David M. Traster FOULSTON SIEFKIN LLP 1551 N. Waterfront Parkway, Suite 100 Wichita, Kansas 67206-4466

Daniel J. Buller FOULSTON SIEFKIN LLP 9225 Indian Creek Parkway, Suite 600 Overland Park, Kansas 66210

John T. Bird Todd Powell GLASSMAN BIRD AND POWELL, LLP Attention: Attorneys for the City of Hays, Kansas 200 West Thirteenth Street Hays, KS 67601-0727

Kenneth L. Cole WOELK & COLE 4 S. Kansas St. P.O. Box 431 Russell, KS 67665-0431

Stafford Field Office Stockton Field Office Big Bend Groundwater Management District No. 5

KDA Staff

KANSAS DEPARTMENT OF AGRICULTURE Mike Beam, Acting Secretary of Agriculture

DIVISION OF WATER RESOURCESDavid W. Barfield, Chief Engineer

APPROVAL OF APPLICATION TO CHANGE THE PLACE OF USE, THE POINT OF DIVERSION AND THE USE MADE OF THE WATER UNDER AN EXISTING WATER RIGHT

WATER RIGHT FILE NO. 22,341

The Chief Engineer, Division of Water Resources, Kansas Department of Agriculture, after due consideration of the written Application for Approval to Change the Place of Use, the Point of Diversion or the Use Made of the Water Under an Existing Water Right, submitted by Toby Dougherty, City Manager, on behalf of the City of Hays, 1507 Main Street, Hays, Kansas 67601, and by Jon Quinday, City Manager, on behalf of the City of Russell, 133 W. 8th Street, Russell, Kansas 67665, and received in this office on June 26, 2015, as amended (the "Change Application"), for approval of changes in the location of the place of use, the point of diversion, and the use made of water under the Certificate of Appropriation issued on May 21, 1987 (the "Certificate"), pursuant to the application for permit to appropriate water for beneficial use regarding the above-mentioned Water Right, File No. 22,341 (the "Water Right"), finds that the changes requested in the Change Application are reasonable and will not impair existing rights, that such changes relate to the same local source of supply, and that the Change Application should be and is hereby approved pursuant to K.S.A. 82a-708b and as provided herein.

This approval order (the "Change Approval") is attached as an exhibit to, is incorporated in, and is subject to the terms of that certain Master Order Contingently Approving Change Applications Regarding R9 Water Rights (the "Master Order"), issued by the Chief Engineer concurrently with this Change Approval. The effective date of the changes approved herein for the Water Right shall be as provided in the Master Order. Upon effectiveness as provided in the Master Order:

1. The authorized use made of water for the Water Right shall be:

Municipal Use,

and the authorized locations of the places of use shall be those that are specifically described in **Appendix F** to the Master Order,

and the location of the point of diversion for the Water Right shall be authorized from one (1) well located as follows:

one (1) well (Well M) located in the Southwest Quarter of the Northeast Quarter of the Northeast Quarter (SW¼NE¼NE½) of Section 15, more particularly described as being near a point 4,367 feet North and 1,228 feet West of the Southeast corner of said section, in a quantity not to exceed 61.260 million gallons (188 acre-feet) of groundwater per calendar year at a diversion rate not in excess of 920 gallons per minute (2.05 c.f.s.), Township 26 South, Range 20 West, Edwards County, Kansas,

File No. 22,341 Page No. 2

to be completed within the mapped boundaries as shown on the maps marked Exhibits S, and T accompanying the Change Application, and pursuant to the Master Order.

- 2. The following additional conditions of this Change Approval also shall apply to this Water Right:
 - a. Installation of the works for diversion of water shall be completed on or before December 31, 2029, or within any authorized extension of time granted by the Chief Engineer for good cause shown. The Water Right owner shall notify the Chief Engineer when construction of the diversion works has been completed.
 - b. All wells with a diversion rate of 100 gallons per minute or more drilled under the authority of this Change Approval shall have a tube or other device installed in a manner acceptable to, and in accordance with, specifications adopted by the Chief Engineer. This tube or device shall be suitable for making water level measurements and shall be maintained in a condition satisfactory to the Chief Engineer.
 - c. The Water Right owner shall submit to the Chief Engineer a copy of the well log required by the Kansas Department of Health and Environment under the authority of K.S.A. 82a-1212, currently form WWC-5, within 30 days following the drilling of the well at the location authorized herein.
 - d. All diversion works into which any type of chemical or other foreign substance will be injected into the water pumped from the diversion works shall be equipped with an in-line, automatic, quick-closing check valve capable of preventing pollution of the source of the water supply. The type of valve installed shall meet specifications adopted by the Chief Engineer and shall be maintained in an operating condition satisfactory to the Chief Engineer.
 - e. Prior to the use of water, the Water Right owner shall properly install an acceptable water meter on the diversion works authorized for this Water Right, in strict accordance with K.A.R. 5-1-4 through 5-1-12. The Water Right owner shall notify the Chief Engineer when installation of the water meter has been completed. The Water Right owner shall maintain the water meter in an operating condition satisfactory to the Chief Engineer at all times during diversion of water and shall maintain records from which the total quantity of water diverted may be determined. The Water Right owner shall also annually report to the Chief Engineer the reading of said water meter and the total quantity of water diverted. Such records shall be furnished to the Chief Engineer by March 1 following the end of each calendar year.
- 3. Further, the following Limitations (as that term is defined in the Master Order), shall apply to this Water Right, for which Limitations the Chief Engineer specifically retains jurisdiction and authority to review and modify, as provided in the Master Order:

As provided in the Master Order, this Water Right is subject to a Limitation such that when this Water Right is combined with Water Right, File No. 22,340, the total rate of diversion shall not exceed 950 gallons per minute (2.12 c.f.s.) for municipal use from the point of diversion authorized herein.

File No. 22,341 Page No. 3

As provided in the Master Order, the authorized quantity of water for municipal use under this Water Right is subject to a Limitation such that when this Water Right is combined with Water Right, File Nos.: 21,729-D1; 21,729-D2; 21,730; 21,731; 21,732-D1; 21,732-D2; 21,733; 21,734; 21,841; 21,842; 22,325; 22,326; 22,327; 22,329; 22,330; 22,331; 22,332; 22,333; 22,334; 22,335; 22,338; 22,339; 22,340; 22,342; 22,343; 22,345; 22,346; 27,760; 29,816; 30,083; and 30,084 the water used shall not exceed a rolling ten-year aggregate Limitation of 15,640.848 million gallons (48,000 acre-feet) during any, each, and every ten (10) consecutive calendar years (the "Ten-Year Rolling Aggregate Limitation" as defined in the Master Order) at the places of use authorized herein.

As provided in the Master Order, the authorized quantity of water for municipal use under this Water Right is subject to a Limitation, such that when this Water Right is combined with Vested Right, File No. RS 008; and Water Right, File Nos. 206; 1,267; 1,861; 17,586; 17,587; 21,729-D1; 21,729-D2; 21,730; 21,731; 21,732-D1; 21,732-D2; 21,733; 21,734; 21,841; 21,842; 22,325; 22,326; 22,327; 22,329; 22,330; 22,331; 22,332; 22,333; 22,334; 22,335; 22,338; 22,339; and 22,340 the water used shall not exceed 600.000 million gallons (1,841.3 acre-feet) per calendar year (the "Reasonable-Need Limitation" for the City of Russell, as such term is defined and calculated in the Master Order).

As provided in the Master Order, the authorized quantity of water for municipal use under this Water Right is subject to a Limitation such that when this Water Right is combined with Vested Right, File No. EL 002 and Water Right, File Nos. 1,248; 5,757; 18,857; 18,858; 21,729-D1; 21,729-D2; 21,730; 21,731; 21,732-D1; 21,732-D2; 21,733; 21,734; 21,841; 21,842; 22,325; 22,326; 22,327; 22,329; 22,330; 22,331; 22,332; 22,333; 22,334; 22,335; 22,338; 22,339; and 22,340 the water used shall not exceed 1,847.650 million gallons (5,670.23 acre-feet) per calendar year (the "Reasonable-Need Limitation" for the City of Hays, as such term is defined and calculated in the Master Order).

- 4. In all other respects, the Certificate, as modified and amended by the aforementioned orders, including the Master Order, remains as issued.
- 5. This Change Approval is contingent and conditioned upon the terms of the Master Order and will not become effective unless and until such time as the Master Order becomes effective.
- 6. Any person who is aggrieved by this Change Approval may file a petition for administrative review by the Secretary pursuant to K.S.A. 82a-708b, K.S.A. 2016 Supp. 82a-1901, and K.S.A. 77-527. K.S.A. 2016 Supp. 82a-1901 applies because the proceeding regarding this matter began before the 2017 amendments became effective. Any petition for administrative review by the Secretary must include a statement of its basis as provided in K.S.A. 77-527(c). This Change Approval will become a final order, without further notice, unless a petition for administrative review by the Secretary pursuant to K.S.A. 82a-708b, K.S.A. 2016 Supp. 82a-1901, and K.S.A. 77-527 is filed within 15 days after the date of service shown on the Certificate of Service. Any request for administrative review by the Secretary must be in writing and submitted to the attention of:

Chief Legal Counsel, Kansas Department of Agriculture, 1320 Research Park Drive, Manhattan, Kansas 66502, Fax: (785) 564-6777,

with copies to those shown in the Certificate of Service.

Dated at Mai	nhattan, Kansas	s, this 27th day of March, 2019.
		ALLEN WATER RESOURCE OF THE STATE OF THE STA
		DAVID W. BARFIELD W. David W. Barfield, P.E. Chief Engineer Chief Engineer Chief Resources
		CHIEF CHIEF CHIEF CONTROL OF Water Resources Resources Resources Resources Resources Resources Resources
State of Kansas)) SS	ENGLISH CEPARTMENT OF THE STATE
County of Riley) 33	

The foregoing instrument was acknowledged before me this 27th day of March, 2019, by David W. Barfield, P.E., Chief Engineer, Division of Water Resources, Kansas Department of Agriculture.

NOTARY My Appointment Expires Notary Public October 24, 2022

CERTIFICATE OF SERVICE

On this Z8 day of 2019, I hereby certify that the attached original Approval of Application to Change the Place of Use, the Point of Diversion and the Use Made of the Water Under an Existing Water Right, Water Right, File No. 22,341, dated 27, 2019, was mailed postage prepaid, first class, US mail to the following:

Toby Dougherty, City Manager CITY OF HAYS City Hall, 16th & Main P.O. Box 490 Hays, KS 67601

With photocopies to:

Jon Quinday, City Manager CITY OF RUSSELL 133 W. 8th Street P.O. Box 112 Russell, KS 67665

David M. Traster FOULSTON SIEFKIN LLP 1551 N. Waterfront Parkway, Suite 100 Wichita, Kansas 67206-4466

Daniel J. Buller FOULSTON SIEFKIN LLP 9225 Indian Creek Parkway, Suite 600 Overland Park, Kansas 66210

John T. Bird
Todd Powell
GLASSMAN BIRD AND POWELL, LLP
Attention: Attorneys for the City of Hays, Kansas
200 West Thirteenth Street
Hays, KS 67601-0727

Kenneth L. Cole WOELK & COLE 4 S. Kansas St. P.O. Box 431 Russell, KS 67665-0431

Stafford Field Office Stockton Field Office Big Bend Groundwater Management District No. 5

KDA Staff

KANSAS DEPARTMENT OF AGRICULTURE Mike Beam, Acting Secretary of Agriculture

DIVISION OF WATER RESOURCESDavid W. Barfield, Chief Engineer

APPROVAL OF APPLICATION TO CHANGE THE PLACE OF USE, THE POINT OF DIVERSION AND THE USE MADE OF THE WATER UNDER AN EXISTING WATER RIGHT

WATER RIGHT FILE NO. 22,342

The Chief Engineer, Division of Water Resources, Kansas Department of Agriculture, after due consideration of the written Application for Approval to Change the Place of Use, the Point of Diversion or the Use Made of the Water Under an Existing Water Right, submitted by Toby Dougherty, City Manager, on behalf of the City of Hays, 1507 Main Street, Hays, Kansas 67601, and by Jon Quinday, City Manager, on behalf of the City of Russell, 133 W. 8th Street, Russell, Kansas 67665, and received in this office on June 26, 2015, as amended (the "Change Application"), for approval of changes in the location of the place of use, the point of diversion, and the use made of water under the Certificate of Appropriate water for beneficial use regarding the above-mentioned Water Right, File No. 22,342 (the "Water Right"), as modified and amended by the order of the Chief Engineer dated May 2, 1994, correcting the location of the point of diversion, finds that the changes requested in the Change Application are reasonable and will not impair existing rights, that such changes relate to the same local source of supply, and that the Change Application should be and is hereby approved pursuant to K.S.A. 82a-708b and as provided herein.

This approval order (the "Change Approval") is attached as an exhibit to, is incorporated in, and is subject to the terms of that certain Master Order Contingently Approving Change Applications Regarding R9 Water Rights (the "Master Order"), issued by the Chief Engineer concurrently with this Change Approval. The effective date of the changes approved herein for the Water Right shall be as provided in the Master Order. Upon effectiveness as provided in the Master Order:

1. The authorized use made of water for the Water Right shall be:

Municipal Use,

and the authorized locations of the places of use shall be those that are specifically described in **Appendix F** to the Master Order,

and the location of the point of diversion for the Water Right shall be authorized from one (1) well located as follows:

one (1) well (Well M) located in the Southwest Quarter of the Northeast Quarter of the Northeast Quarter (SW¼NE¼NE½) of Section 15, more particularly described as being near a point 4,367 feet North and 1,228 feet West of the Southeast corner of said section, in a quantity not to exceed 24.439 million gallons (75 acre-feet) of groundwater per calendar year at a diversion rate not in excess of 630 gallons per minute (1.40 c.f.s.), Township 26 South, Range 20 West, Edwards County, Kansas,

File No. 22,342 Page No. 2

to be completed within the mapped boundaries as shown on the maps marked Exhibits O, and P accompanying the Change Application, and pursuant to the Master Order.

- 2. The following additional conditions of this Change Approval also shall apply to this Water Right:
 - a. Installation of the works for diversion of water shall be completed on or before December 31, 2029, or within any authorized extension of time granted by the Chief Engineer for good cause shown. The Water Right owner shall notify the Chief Engineer when construction of the diversion works has been completed.
 - b. All wells with a diversion rate of 100 gallons per minute or more drilled under the authority of this Change Approval shall have a tube or other device installed in a manner acceptable to, and in accordance with, specifications adopted by the Chief Engineer. This tube or device shall be suitable for making water level measurements and shall be maintained in a condition satisfactory to the Chief Engineer.
 - c. The Water Right owner shall submit to the Chief Engineer a copy of the well log required by the Kansas Department of Health and Environment under the authority of K.S.A. 82a-1212, currently form WWC-5, within 30 days following the drilling of the well at the location authorized herein.
 - d. All diversion works into which any type of chemical or other foreign substance will be injected into the water pumped from the diversion works shall be equipped with an in-line, automatic, quick-closing check valve capable of preventing pollution of the source of the water supply. The type of valve installed shall meet specifications adopted by the Chief Engineer and shall be maintained in an operating condition satisfactory to the Chief Engineer.
 - e. Prior to the use of water, the Water Right owner shall properly install an acceptable water meter on the diversion works authorized for this Water Right, in strict accordance with K.A.R. 5-1-4 through 5-1-12. The Water Right owner shall notify the Chief Engineer when installation of the water meter has been completed. The Water Right owner shall maintain the water meter in an operating condition satisfactory to the Chief Engineer at all times during diversion of water and shall maintain records from which the total quantity of water diverted may be determined. The Water Right owner shall also annually report to the Chief Engineer the reading of said water meter and the total quantity of water diverted. Such records shall be furnished to the Chief Engineer by March 1 following the end of each calendar year.
- 3. Further, the following Limitations (as that term is defined in the Master Order), shall apply to this Water Right, for which Limitations the Chief Engineer specifically retains jurisdiction and authority to review and modify, as provided in the Master Order:

As provided in the Master Order, this Water Right is subject to a Limitation such that when this Water Right is combined with Water Right, File Nos. 22,340 and 22,341, the total rate of diversion shall not exceed 950 gallons per minute (2.12 c.f.s.) for municipal use from the point of diversion authorized herein.

File No. 22,342 Page No. 3

As provided in the Master Order, the authorized quantity of water for municipal use under this Water Right is subject to a Limitation such that when this Water Right is combined with Water Right, File Nos.: 21,729-D1; 21,729-D2; 21,730; 21,731; 21,732-D1; 21,732-D2; 21,733; 21,734; 21,841; 21,842; 22,325; 22,326; 22,327; 22,329; 22,330; 22,331; 22,332; 22,333; 22,334; 22,335; 22,338; 22,339; 22,340; 22,341; 22,343; 22,345; 22,346; 27,760; 29,816; 30,083; and 30,084 the water used shall not exceed a rolling ten-year aggregate Limitation of 15,640.848 million gallons (48,000 acre-feet) during any, each, and every ten (10) consecutive calendar, years (the "Ten-Year Rolling Aggregate Limitation" as defined in the Master Order) at the places of use authorized herein.

As provided in the Master Order, the authorized quantity of water for municipal use under this Water Right is subject to a Limitation such that when this Water Right is combined with Vested Right, File No. RS 008; and Water Right, File Nos. 206; 1,267; 1,861; 17,586; 17,587; 21,729-D1; 21,729-D2; 21,730; 21,731; 21,732-D1; 21,732-D2; 21,733; 21,734; 21,841; 21,842; 22,325; 22,326; 22,327; 22,329; 22,330; 22,331; 22,332; 22,333; 22,334; 22,335; 22,338; 22,339; 22,340; and 22,341 the water used shall not exceed 600.000 million gallons (1,841.3 acre-feet) per calendar year (the "Reasonable-Need Limitation" for the City of Russell, as such term is defined and calculated in the Master Order).

As provided in the Master Order, the authorized quantity of water for municipal use under this Water Right is subject to a Limitation such that when this Water Right is combined with Vested Right, File No. EL 002 and Water Right, File Nos. 1,248; 5,757; 18,857; 18,858; 21,729-D1; 21,729-D2; 21,730; 21,731; 21,732-D1; 21,732-D2; 21,733; 21,734; 21,841; 21,842; 22,325; 22,326; 22,327; 22,329; 22,330; 22,331; 22,332; 22,333; 22,334; 22,335; 22,338; 22,339; 22,340; and 22,341 the water used shall not exceed 1,847.650 million gallons (5,670.23 acre-feet) per calendar year (the "Reasonable-Need Limitation" for the City of Hays, as such term is defined and calculated in the Master Order).

- 4. In all other respects, the Certificate, as modified and amended by the aforementioned orders, including the Master Order, remains as issued.
- 5. This Change Approval is contingent and conditioned upon the terms of the Master Order and will not become effective unless and until such time as the Master Order becomes effective.
- 6. Any person who is aggrieved by this Change Approval may file a petition for administrative review by the Secretary pursuant to K.S.A. 82a-708b, K.S.A. 2016 Supp. 82a-1901, and K.S.A. 77-527. K.S.A. 2016 Supp. 82a-1901 applies because the proceeding regarding this matter began before the 2017 amendments became effective. Any petition for administrative review by the Secretary must include a statement of its basis as provided in K.S.A. 77-527(c). This Change Approval will become a final order, without further notice, unless a petition for administrative review by the Secretary pursuant to K.S.A. 82a-708b, K.S.A. 2016 Supp. 82a-1901, and K.S.A. 77-527 is filed within 15 days after the date of service shown on the Certificate of Service. Any request for administrative review by the Secretary must be in writing and submitted to the attention of:

Chief Legal Counsel, Kansas Department of Agriculture, 1320 Research Park Drive, Manhattan, Kansas 66502, Fax: (785) 564-6777,

with copies to those shown in the Certificate of Service.

State of Kansas

County of Riley

Dated at Manhattan, Kansas, this 27th day of March, 2019.

SS

WATER RESOURCE WATER RESOURCE	Send W Berlin
BARFIELD: VS	David W. Barfield, P.E. Chief Engineer Division of Water Resources ansas Department of Agriculture

The foregoing instrument was acknowledged before me this 27th day of March, 2019, by David W. Barfield, P.E., Chief Engineer, Division of Water Resources, Kansas Department of Agriculture.

KAREN HUNTER

My Appointment Expires

October 24, 2022

Notary Public

CERTIFICATE OF SERVICE

On this 28 day of (12019, I hereby certify that the attached original Approval of Application to Change the Place of Use, the Point of Diversion and the Use Made of the Water Under an Existing Water Right, Water Right, File No. 22,342, dated (12019, was mailed postage prepaid, first class, US mail to the following:

Toby Dougherty, City Manager CITY OF HAYS City Hall, 16th & Main P.O. Box 490 Hays, KS 67601

With photocopies to:

Jon Quinday, City Manager CITY OF RUSSELL 133 W. 8th Street P.O. Box 112 Russell, KS 67665

David M. Traster FOULSTON SIEFKIN LLP 1551 N. Waterfront Parkway, Suite 100 Wichita, Kansas 67206-4466

Daniel J. Buller FOULSTON SIEFKIN LLP 9225 Indian Creek Parkway, Suite 600 Overland Park, Kansas 66210

John T. Bird Todd Powell GLASSMAN BIRD AND POWELL, LLP Attention: Attorneys for the City of Hays, Kansas 200 West Thirteenth Street Hays, KS 67601-0727

Kenneth L. Cole WOELK & COLE 4 S. Kansas St. P.O. Box 431 Russell, KS 67665-0431

Stafford Field Office Stockton Field Office Big Bend Groundwater Management District No. 5

KDA Staff

KANSAS DEPARTMENT OF AGRICULTURE Mike Beam, Acting Secretary of Agriculture

DIVISION OF WATER RESOURCES
David W. Barfield, Chief Engineer

APPROVAL OF APPLICATION TO CHANGE THE PLACE OF USE, THE POINT OF DIVERSION AND THE USE MADE OF THE WATER UNDER AN EXISTING WATER RIGHT

WATER RIGHT FILE NO. 22,343

The Chief Engineer, Division of Water Resources, Kansas Department of Agriculture, after due consideration of the written Application for Approval to Change the Place of Use, the Point of Diversion or the Use Made of the Water Under an Existing Water Right, submitted by Toby Dougherty, City Manager, on behalf of the City of Hays, 1507 Main Street, Hays, Kansas 67601, and by Jon Quinday, City Manager, on behalf of the City of Russell, 133 W. 8th Street, Russell, Kansas 67665, and received in this office on June 26, 2015, as amended (the "Change Application"), for approval of changes in the location of the place of use, the point of diversion, and the use made of water under the Certificate of Appropriation issued on May 21, 1987 (the "Certificate"), pursuant to the application for permit to appropriate water for beneficial use regarding the above-mentioned Water Right, File No. 22,343 (the "Water Right"), finds that the changes requested in the Change Application are reasonable and will not impair existing rights, that such changes relate to the same local source of supply, and that the Change Application should be and is hereby approved pursuant to K.S.A. 82a-708b and as provided herein.

This approval order (the "Change Approval") is attached as an exhibit to, is incorporated in, and is subject to the terms of that certain Master Order Contingently Approving Change Applications Regarding R9 Water Rights (the "Master Order"), issued by the Chief Engineer concurrently with this Change Approval. The effective date of the changes approved herein for the Water Right shall be as provided in the Master Order. Upon effectiveness as provided in the Master Order:

1. The authorized use made of water for the Water Right shall be:

Municipal Use,

and the authorized locations of the places of use shall be those that are specifically described in **Appendix F** to the Master Order,

and the location of the point of diversion for the Water Right shall be authorized from one (1) well located as follows:

one (1) well (Well N) located in the Southwest Quarter of the Northwest Quarter of the Southeast Quarter (SW¼NW¼SE¼) of Section 15, more particularly described as being near a point 1,714 feet North and 2,450 feet West of the Southeast corner of said section, in a quantity not to exceed 39.754 million gallons (122 acre-feet) of groundwater per calendar year at a diversion rate not in excess of 810 gallons per minute (1.80 c.f.s.), Township 26 South, Range 20 West, Edwards County, Kansas,

File No. 22,343 Page No. 2

to be completed within the mapped boundaries as shown on the maps marked Exhibits O, and P accompanying the Change Application, and pursuant to the Master Order.

- 2. Due to the aforementioned changes, the Water Right shall be reduced to a total authorized quantity not to exceed 39.754 million gallons (122 acre-feet) of water per calendar year.
- 3. The following additional conditions of this Change Approval also shall apply to this Water Right:
 - a. Installation of the works for diversion of water shall be completed on or before December 31, 2029, or within any authorized extension of time granted by the Chief Engineer for good cause shown. The Water Right owner shall notify the Chief Engineer when construction of the diversion works has been completed.
 - b. All wells with a diversion rate of 100 gallons per minute or more drilled under the authority of this Change Approval shall have a tube or other device installed in a manner acceptable to, and in accordance with, specifications adopted by the Chief Engineer. This tube or device shall be suitable for making water level measurements and shall be maintained in a condition satisfactory to the Chief Engineer.
 - c. The Water Right owner shall submit to the Chief Engineer a copy of the well log required by the Kansas Department of Health and Environment under the authority of K.S.A. 82a-1212, currently form WWC-5, within 30 days following the drilling of the well at the location authorized herein.
 - d. All diversion works into which any type of chemical or other foreign substance will be injected into the water pumped from the diversion works shall be equipped with an in-line, automatic, quick-closing check valve capable of preventing pollution of the source of the water supply. The type of valve installed shall meet specifications adopted by the Chief Engineer and shall be maintained in an operating condition satisfactory to the Chief Engineer.
 - e. Prior to the use of water, the Water Right owner shall properly install an acceptable water meter on the diversion works authorized for this Water Right, in strict accordance with K.A.R. 5-1-4 through 5-1-12. The Water Right owner shall notify the Chief Engineer when installation of the water meter has been completed. The Water Right owner shall maintain the water meter in an operating condition satisfactory to the Chief Engineer at all times during diversion of water and shall maintain records from which the total quantity of water diverted may be determined. The Water Right owner shall also annually report to the Chief Engineer the reading of said water meter and the total quantity of water diverted. Such records shall be furnished to the Chief Engineer by March 1 following the end of each calendar year.
- 4. Further, the following Limitations (as that term is defined in the Master Order), shall apply to this Water Right, for which Limitations the Chief Engineer specifically retains jurisdiction and authority to review and modify, as provided in the Master Order:

As provided in the Master Order, the authorized quantity of water for municipal use under this Water Right is subject to a Limitation such that when this Water Right is combined with Water Right, File Nos.: 21,729-D1; 21,729-D2; 21,730; 21,731; 21,732-D1; 21,732-D2; 21,733; 21,734; 21,841; 21,842; 22,325; 22,326; 22,327; 22,329; 22,330; 22,331; 22,332; 22,333; 22,334; 22,335; 22,338; 22,339; 22,340; 22,341; 22,342; 22,345; 22,346; 27,760; 29,816; 30,083; and 30,084 the water used shall not exceed a rolling ten-year aggregate Limitation of 15,640.848 million gallons (48,000 acre-feet) during any, each, and every ten (10) consecutive calendar years (the "Ten-Year Rolling Aggregate Limitation" as defined in the Master Order) at the places of use authorized herein.

File No. 22,343 Page No. 3

As provided in the Master Order, the authorized quantity of water for municipal use under this Water Right is subject to a Limitation such that when this Water Right is combined with Vested Right, File No. RS 008; and Water Right, File Nos. 206; 1,267; 1,861; 17,586; 17,587; 21,729-D1; 21,729-D2; 21,730; 21,731; 21,732-D1; 21,732-D2; 21,733; 21,734; 21,841; 21,842; 22,325; 22,326; 22,327; 22,329; 22,330; 22,331; 22,332; 22,333; 22,334; 22,335; 22,338; 22,339; 22,340; 22,341; and 22,342 the water used shall not exceed 600.000 million gallons (1,841.3 acre-feet) per calendar year (the "Reasonable-Need Limitation" for the City of Russell, as such term is defined and calculated in the Master Order).

Order).

As provided in the Master Order, the authorized quantity of water for municipal use under this Water Right is subject to a Limitation such that when this Water Right is combined with Vested Right, File No. EL 002 and Water Right, File Nos. 1,248; 5,757; 18,857; 18,858; 21,729-D1; 21,729-D2; 21,730; 21,731; 21,732-D1; 21,732-D2; 21,733; 21,734; 21,841; 21,842; 22,325; 22,326; 22,327; 22,329; 22,330; 22,331; 22,332; 22,333; 22,334; 22,335; 22,338; 22,339; 22,340; 22,341; and 22,342 the water used shall not exceed 1,847.650 million gallons (5,670.23 acre-feet) per calendar year (the "Reasonable-Need Limitation" for the City of Hays, as such term is defined and calculated in the Master Order).

- 5. In all other respects, the Certificate, as modified and amended by the aforementioned orders, including the Master Order, remains as issued.
- 6. This Change Approval is contingent and conditioned upon the terms of the Master Order and will not become effective unless and until such time as the Master Order becomes effective.
- 7. Any person who is aggrieved by this Change Approval may file a petition for administrative review by the Secretary pursuant to K.S.A. 82a-708b, K.S.A. 2016 Supp. 82a-1901, and K.S.A. 77-527. K.S.A. 2016 Supp. 82a-1901 applies because the proceeding regarding this matter began before the 2017 amendments became effective. Any petition for administrative review by the Secretary must include a statement of its basis as provided in K.S.A. 77-527(c). This Change Approval will become a final order, without further notice, unless a petition for administrative review by the Secretary pursuant to K.S.A. 82a-708b, K.S.A. 2016 Supp. 82a-1901, and K.S.A. 77-527 is filed within 15 days after the date of service shown on the Certificate of Service. Any request for administrative review by the Secretary must be in writing and submitted to the attention of:

Chief Legal Counsel, Kansas Department of Agriculture, 1320 Research Park Drive, Manhattan, Kansas 66502, Fax: (785) 564-6777,

with copies to those shown in the Certificate of Service.

Dated at Manhattan, Kansas, this 27th day of March, 2019.

David W. Barfield, P.E.
Chief Engineer
Division of Water Resources

State of Kansas

SS

County of Riley

David W. Barfield, P.E.
Chief Engineer
Division of Water Resources

Kansas Department of Agriculture

The foregoing instrument was acknowledged before me this 27th day of March, 2019, by David W. Barfield, P.E., Chief Engineer, Division of Water Resources, Kansas Department of Agriculture.

KAREN HUNTER

NOTARY

My Appointment Expires

October 24, 2022

Notary Rublic

CERTIFICATE OF SERVICE

On this 20 day of 10 2019, I hereby certify that the attached original Approval of Application to Change the Place of Use, the Point of Diversion and the Use Made of the Water Under an Existing Water Right, Water Right, File No. 22,343, dated 127, 2019, was mailed postage prepaid, first class, US mail to the following:

Toby Dougherty, City Manager CITY OF HAYS City Hall, 16th & Main P.O. Box 490 Hays, KS 67601

With photocopies to:

Jon Quinday, City Manager CITY OF RUSSELL 133 W. 8th Street P.O. Box 112 Russell, KS 67665

David M. Traster FOULSTON SIEFKIN LLP 1551 N. Waterfront Parkway, Suite 100 Wichita, Kansas 67206-4466

Daniel J. Buller FOULSTON SIEFKIN LLP 9225 Indian Creek Parkway, Suite 600 Overland Park, Kansas 66210

John T. Bird Todd Powell GLASSMAN BIRD AND POWELL, LLP Attention: Attorneys for the City of Hays, Kansas 200 West Thirteenth Street Hays, KS 67601-0727

Kenneth L. Cole WOELK & COLE 4 S. Kansas St. P.O. Box 431 Russell, KS 67665-0431

Stafford Field Office Stockton Field Office Big Bend Groundwater Management District No. 5

XDA Staff

KANSAS DEPARTMENT OF AGRICULTURE Mike Beam, Acting Secretary of Agriculture

DIVISION OF WATER RESOURCES

David W. Barfield, Chief Engineer

APPROVAL OF APPLICATION TO CHANGE THE PLACE OF USE, THE POINT OF DIVERSION AND THE USE MADE OF THE WATER UNDER AN EXISTING WATER RIGHT

WATER RIGHT FILE NO. 22,345

The Chief Engineer, Division of Water Resources, Kansas Department of Agriculture, after due consideration of the written Application for Approval to Change the Place of Use, the Point of Diversion or the Use Made of the Water Under an Existing Water Right, submitted by Toby Dougherty, City Manager, on behalf of the City of Hays, 1507 Main Street, Hays, Kansas 67601, and by Jon Quinday, City Manager, on behalf of the City of Russell, 133 W. 8th Street, Russell, Kansas 67665, and received in this office on June 26, 2015, as amended (the "Change Application"), for approval of changes in the location of the place of use, the point of diversion, and the use made of water under the Certificate of Appropriation issued on May 21, 1987 (the "Certificate"), pursuant to the application for permit to appropriate water for beneficial use regarding the above-mentioned Water Right, File No. 22,345 (the "Water Right"), finds that the changes requested in the Change Application are reasonable and will not impair existing rights, that such changes relate to the same local source of supply, and that the Change Application should be and is hereby approved pursuant to K.S.A. 82a-708b and as provided herein.

This approval order (the "Change Approval") is attached as an exhibit to, is incorporated in, and is subject to the terms of that certain Master Order Contingently Approving Change Applications Regarding R9 Water Rights (the "Master Order"), issued by the Chief Engineer concurrently with this Change Approval. The effective date of the changes approved herein for the Water Right shall be as provided in the Master Order. Upon effectiveness as provided in the Master Order:

1. The authorized use made of water for the Water Right shall be:

Municipal Use,

and the authorized locations of the places of use shall be those that are specifically described in **Appendix F** to the Master Order,

and the location of the point of diversion for the Water Right shall be authorized from one (1) well located as follows:

one (1) well (Well N) located in the Southwest Quarter of the Northwest Quarter of the Southeast Quarter (SW¼NW¼SE¼) of Section 15, more particularly described as being near a point 1,714 feet North and 2,450 feet West of the Southeast corner of said section, in a quantity not to exceed 51.810 million gallons (159 acre-feet) of groundwater per calendar year at a diversion rate not in excess of 820 gallons per minute (1.83 c.f.s.), Township 26 South, Range 20 West, Edwards County, Kansas,

to be completed within the mapped boundaries as shown on the maps marked Exhibits O, and P accompanying the Change Application, and pursuant to the Master Order.

File No. 22,345 Page No. 2

2. The following additional conditions of this Change Approval also shall apply to this Water Right:

- a. Installation of the works for diversion of water shall be completed on or before December 31, 2029, or within any authorized extension of time granted by the Chief Engineer for good cause shown. The Water Right owner shall notify the Chief Engineer when construction of the diversion works has been completed.
- b. All wells with a diversion rate of 100 gallons per minute or more drilled under the authority of this Change Approval shall have a tube or other device installed in a manner acceptable to, and in accordance with, specifications adopted by the Chief Engineer. This tube or device shall be suitable for making water level measurements and shall be maintained in a condition satisfactory to the Chief Engineer.
- c. The Water Right owner shall submit to the Chief Engineer a copy of the well log required by the Kansas Department of Health and Environment under the authority of K.S.A. 82a-1212, currently form WWC-5, within 30 days following the drilling of the well at the location authorized herein.
- d. All diversion works into which any type of chemical or other foreign substance will be injected into the water pumped from the diversion works shall be equipped with an in-line, automatic, quick-closing check valve capable of preventing pollution of the source of the water supply. The type of valve installed shall meet specifications adopted by the Chief Engineer and shall be maintained in an operating condition satisfactory to the Chief Engineer.
- e. Prior to the use of water, the Water Right owner shall properly install an acceptable water meter on the diversion works authorized for this Water Right, in strict accordance with K.A.R. 5-1-4 through 5-1-12. The Water Right owner shall notify the Chief Engineer when installation of the water meter has been completed. The Water Right owner shall maintain the water meter in an operating condition satisfactory to the Chief Engineer at all times during diversion of water and shall maintain records from which the total quantity of water diverted may be determined. The Water Right owner shall also annually report to the Chief Engineer the reading of said water meter and the total quantity of water diverted. Such records shall be furnished to the Chief Engineer by March 1 following the end of each calendar year.
- 3. Further, the following Limitations (as that term is defined in the Master Order), shall apply to this Water Right, for which Limitations the Chief Engineer specifically retains jurisdiction and authority to review and modify, as provided in the Master Order:

As provided in the Master Order, this Water Right is subject to a Limitation such that when this Water Right is combined with Water Right, File No. 22,343, the total rate of diversion shall not exceed 1,040 gallons per minute (2.32 c.f.s.) for municipal use from the point of diversion authorized herein.

As provided in the Master Order, the authorized quantity of water for municipal use under this Water Right is subject to a Limitation (as that term is defined in the Master Order) such that when this Water Right is combined with Water Right, File Nos.: 21,729-D1; 21,729-D2; 21,730; 21,731; 21,732-D1; 21,732-D2; 21,733; 21,734; 21,841; 21,842; 22,325; 22,326; 22,327; 22,329; 22,330; 22,331; 22,332; 22,333; 22,334; 22,335; 22,338; 22,339; 22,340; 22,341; 22,342; 22,343; 22,346; 27,760; 29,816; 30,083; and 30,084 the water used shall not exceed a rolling ten-year aggregate Limitation of 15,640.848 million gallons (48,000 acre-feet) during any, each, and every ten (10) consecutive calendar years (the "Ten-Year Rolling Aggregate Limitation" as defined in the Master Order) at the places of use authorized herein.

File No. 22,345 Page No. 3

As provided in the Master Order, the authorized quantity of water for municipal use under this Water Right is subject to a Limitation such that when this Water Right is combined with Vested Right, File No. RS 008; and Water Right, File Nos. 206; 1,267; 1,861; 17,586; 17,587; 21,729-D1; 21,729-D2; 21,730; 21,731; 21,732-D1; 21,732-D2; 21,733; 21,734; 21,841; 21,842; 22,325; 22,326; 22,327; 22,329; 22,330; 22,331; 22,332; 22,333; 22,334; 22,335; 22,338; 22,339; 22,340; 22,341; 22,342; and 22,343 the water used shall not exceed 600.000 million gallons (1,841,3 acre-feet) per calendar year (the "Reasonable-Need Limitation" for the City of Russell, as such term is defined and calculated in the Master Order).

As provided in the Master Order, the authorized quantity of water for municipal use under this Water Right is subject to a Limitation such that when this Water Right is combined with Vested Right, File No. EL 002 and Water Right, File Nos. 1,248; 5,757; 18,857; 18,858; 21,729-D1; 21,729-D2; 21,730; 21,731; 21,732-D1; 21,732-D2; 21,733; 21,734; 21,841; 21,842; 22,325; 22,326; 22,327; 22,329; 22,330; 22,331; 22,332; 22,333; 22,334; 22,335; 22,338; 22,339; 22,340; 22,341; 22,342 and 22,343 the water used shall not exceed 1,847.650 million gallons (5,670.23 acre-feet) per calendar year (the "Reasonable-Need Limitation" for the City of Hays, as such term is defined and calculated in the Master Order).

- 4. In all other respects, the Certificate, as modified and amended by the aforementioned orders, including the Master Order, remains as issued.
- 5. This Change Approval is contingent and conditioned upon the terms of the Master Order and will not become effective unless and until such time as the Master Order becomes effective.
- 6. Any person who is aggrieved by this Change Approval may file a petition for administrative review by the Secretary pursuant to K.S.A. 82a-708b, K.S.A. 2016 Supp. 82a-1901, and K.S.A. 77-527. K.S.A. 2016 Supp. 82a-1901 applies because the proceeding regarding this matter began before the 2017 amendments became effective. Any petition for administrative review by the Secretary must include a statement of its basis as provided in K.S.A. 77-527(c). This Change Approval will become a final order, without further notice, unless a petition for administrative review by the Secretary pursuant to K.S.A. 82a-708b, K.S.A. 2016 Supp. 82a-1901, and K.S.A. 77-527 is filed within 15 days after the date of service shown on the Certificate of Service. Any request for administrative review by the Secretary must be in writing and submitted to the attention of:

Chief Legal Counsel, Kansas Department of Agriculture, 1320 Research Park Drive, Manhattan, Kansas 66502, Fax: (785) 564-6777,

with copies to those shown in the Certificate of Service.

Dated at Manhattan, Kansas, this 27th day of March, 2019.

David W. Barfield, P.E.

Chief Engineer

Division of Water Resources

CHIEF ENGINEER & Division of Agriculture

Notary Public

State of Kansas

SS

County of Riley

The foregoing instrument was acknowledged before me this 27th day of March, 2019, by David W. Barfield, P.E., Chief Engineer, Division of Water Resources, Kansas Department of Agriculture.

KAREN HUNTER
My Appointment Expires

October 24, 2022

CERTIFICATE OF SERVICE

On this 28 day of \(\) 2019, I hereby certify that the attached original Approval of Application to Change the Place of Use, the Point of Diversion and the Use Made of the Water Under an Existing Water Right, Water Right, File No. 22,345, dated \(\) 27, 2019, was mailed postage prepaid, first class, US mail to the following:

Toby Dougherty, City Manager CITY OF HAYS City Hall, 16th & Main P.O. Box 490 Hays, KS 67601

With photocopies to:

Jon Quinday, City Manager CITY OF RUSSELL 133 W. 8th Street P.O. Box 112 Russell, KS 67665

David M. Traster FOULSTON SIEFKIN LLP 1551 N. Waterfront Parkway, Suite 100 Wichita, Kansas 67206-4466

Daniel J. Buller FOULSTON SIEFKIN LLP 9225 Indian Creek Parkway, Suite 600 Overland Park, Kansas 66210

John T. Bird Todd Powell GLASSMAN BIRD AND POWELL, LLP Attention: Attorneys for the City of Hays, Kansas 200 West Thirteenth Street Hays, KS 67601-0727

Kenneth L. Cole WOELK & COLE 4 S. Kansas St. P.O. Box 431 Russell, KS 67665-0431

Stafford Field Office Stockton Field Office Big Bend Groundwater Management District No. 5

KDA-Staff

KANSAS DEPARTMENT OF AGRICULTURE

Mike Beam, Acting Secretary of Agriculture

DIVISION OF WATER RESOURCES

David W. Barfield, Chief Engineer

APPROVAL OF APPLICATION TO CHANGE THE PLACE OF USE, THE POINT OF DIVERSION AND THE USE MADE OF THE WATER UNDER AN EXISTING WATER RIGHT

WATER RIGHT FILE NO. 22,346

The Chief Engineer, Division of Water Resources, Kansas Department of Agriculture, after due consideration of the written Application for Approval to Change the Place of Use, the Point of Diversion or the Use Made of the Water Under an Existing Water Right, submitted by Toby Dougherty, City Manager, on behalf of the City of Hays, 1507 Main Street, Hays, Kansas 67601, and by Jon Quinday, City Manager, on behalf of the City of Russell, 133 W. 8th Street, Russell, Kansas 67665, and received in this office on June 26, 2015, as amended (the "Change Application"), for approval of changes in the location of the place of use, the point of diversion, and the use made of water under the Certificate of Appropriation issued on November 30, 1987 (the "Certificate"), pursuant to the application for permit to appropriate water for beneficial use regarding the above-mentioned Water Right, File No. 22,346 (the "Water Right"), finds that the changes requested in the Change Application are reasonable and will not impair existing rights, that such changes relate to the same local source of supply, and that the Change Application should be and is hereby approved pursuant to K.S.A. 82a-708b and as provided herein.

This approval order (the "Change Approval") is attached as an exhibit to, is incorporated in, and is subject to the terms of that certain Master Order Contingently Approving Change Applications Regarding R9 Water Rights (the "Master Order"), issued by the Chief Engineer concurrently with this Change Approval. The effective date of the changes approved herein for the Water Right shall be as provided in the Master Order. Upon effectiveness as provided in the Master Order:

1. The authorized use made of water for the Water Right shall be:

Municipal Use,

and the authorized locations of the places of use shall be those that are specifically described in **Appendix F** to the Master Order,

and the location of the points of diversion for the Water Right shall be authorized from two (2) wells located as follows:

one (1) well (Well N) located in the Southwest Quarter of the Northwest Quarter of the Southeast Quarter (SW¼NW¼SE¼) of Section 15, more particularly described as being near a point 1,714 feet North and 2,450 feet West of the Southeast corner of said section, in a quantity not to exceed 45.749 million gallons (140.4 acre-feet) of groundwater per calendar year at a diversion rate not in excess of 600 gallons per minute (1.34 c.f.s.), Township 26 South, Range 20 West, Edwards County, Kansas,

File No. 22,346 Page No. 2

to be completed within the mapped boundaries as shown on the maps marked Exhibits O, and P accompanying the Change Application, and pursuant to the Master Order.

- 2. Due to the aforementioned changes, the Water Right shall be reduced to a total authorized quantity not to exceed 45.749 million gallons (140.4 acre-feet) of water per calendar year.
- 3. The following additional conditions of this Change Approval also shall apply to this Water Right:
 - a. Installation of the works for diversion of water shall be completed on or before December 31, 2029, or within any authorized extension of time granted by the Chief Engineer for good cause shown. The Water Right owner shall notify the Chief Engineer when construction of the diversion works has been completed.
 - b. All wells with a diversion rate of 100 gallons per minute or more drilled under the authority of this Change Approval shall have a tube or other device installed in a manner acceptable to, and in accordance with, specifications adopted by the Chief Engineer. This tube or device shall be suitable for making water level measurements and shall be maintained in a condition satisfactory to the Chief Engineer.
 - c. The Water Right owner shall submit to the Chief Engineer a copy of the well log required by the Kansas Department of Health and Environment under the authority of K.S.A. 82a-1212, currently form WWC-5, within 30 days following the drilling of the well at the location authorized herein.
 - d. All diversion works into which any type of chemical or other foreign substance will be injected into the water pumped from the diversion works shall be equipped with an in-line, automatic, quick-closing check valve capable of preventing pollution of the source of the water supply. The type of valve installed shall meet specifications adopted by the Chief Engineer and shall be maintained in an operating condition satisfactory to the Chief Engineer.
 - e. Prior to the use of water, the Water Right owner shall properly install an acceptable water meter on the diversion works authorized for this Water Right, in strict accordance with K.A.R. 5-1-4 through 5-1-12. The Water Right owner shall notify the Chief Engineer when installation of the water meter has been completed. The Water Right owner shall maintain the water meter in an operating condition satisfactory to the Chief Engineer at all times during diversion of water and shall maintain records from which the total quantity of water diverted may be determined. The Water Right owner shall also annually report to the Chief Engineer the reading of said water meter and the total quantity of water diverted. Such records shall be furnished to the Chief Engineer by March 1 following the end of each calendar year.
- 4. Further, the following Limitations (as that term is defined in the Master Order), shall apply to this Water Right, for which Limitations the Chief Engineer specifically retains jurisdiction and authority to review and modify, as provided in the Master Order:

As provided in the Master Order, this Water Right is subject to a Limitation such that when this Water Right is combined with Water Right, File Nos. 22,343 and 22,345, the total rate of diversion shall not exceed 1,040 gallons per minute (2.32 c.f.s.) for municipal use from the point of diversion authorized herein.

File No. 22,346 Page No. 3

As provided in the Master Order, the authorized quantity of water for municipal use under this Water Right is subject to a Limitation (as that term is defined in the Master Order) such that when this Water Right is combined with Water Right, File Nos.: 21,729-D1; 21,729-D2; 21,730; 21,731; 21,732-D1; 21,732-D2; 21,733; 21,734; 21,841; 21,842; 22,325; 22,326; 22,327; 22,329; 22,330; 22,331; 22,332; 22,333; 22,334; 22,335; 22,338; 22,339; 22,340; 22,341; 22,342; 22,343; 22,345; 27,760; 29,816; 30,083; and 30,084 the water used shall not exceed a rolling ten-year aggregate Limitation of 15,640.848 million gallons (48,000 acre-feet) during any, each, and every ten (10) consecutive calendar years (the "Ten-Year Rolling Aggregate Limitation" as defined in the Master Order) at the places of use authorized herein.

As provided in the Master Order, the authorized quantity of water for municipal use under this Water Right is subject to a Limitation such that when this Water Right is combined with Vested Right, File No. RS 008; and Water Right, File Nos. 206; 1,267; 1,861; 17,586; 17,587; 21,729-D1; 21,729-D2; 21,730; 21,731; 21,732-D1; 21,732-D2; 21,733; 21,734; 21,841; 21,842; 22,325; 22,326; 22,327; 22,329; 22,330; 22,331; 22,332; 22,333; 22,334; 22,335; 22,338; 22,339; 22,340; 22,341; 22,342; 22,343; and 22,345 the water used shall not exceed 600.000 million gallons (1,841.3 acre-feet) per calendar year (the "Reasonable-Need Limitation" for the City of Russell, as such term is defined and calculated in the Master Order).

As provided in the Master Order, the authorized quantity of water for municipal use under this Water Right is subject to a Limitation such that when this Water Right is combined with Vested Right, File No. EL 002 and Water Right, File Nos. 1,248; 5,757; 18,857; 18,858; 21,729-D1; 21,729-D2; 21,730; 21,731; 21,732-D1; 21,732-D2; 21,733; 21,734; 21,841; 21,842; 22,325; 22,326; 22,327; 22,329; 22,330; 22,331; 22,332; 22,333; 22,334; 22,335; 22,338; 22,339; 22,340; 22,341; 22,342; 22,343; and 22,345 the water used shall not exceed 1,847.650 million gallons (5,670.23 acre-feet) per calendar year (the "Reasonable-Need Limitation" for the City of Hays, as such term is defined and calculated in the Master Order).

- 5. In all other respects, the Certificate, as modified and amended by the aforementioned orders, including the Master Order, remains as issued.
- 6. This Change Approval is contingent and conditioned upon the terms of the Master Order and will not become effective unless and until such time as the Master Order becomes effective.
- 7. Any person who is aggrieved by this Change Approval may file a petition for administrative review by the Secretary pursuant to K.S.A. 82a-708b, K.S.A. 2016 Supp. 82a-1901, and K.S.A. 77-527. K.S.A. 2016 Supp. 82a-1901 applies because the proceeding regarding this matter began before the 2017 amendments became effective. Any petition for administrative review by the Secretary must include a statement of its basis as provided in K.S.A. 77-527(c). This Change Approval will become a final order, without further notice, unless a petition for administrative review by the Secretary pursuant to K.S.A. 82a-708b, K.S.A. 2016 Supp. 82a-1901, and K.S.A. 77-527 is filed within 15 days after the date of service shown on the Certificate of Service. Any request for administrative review by the Secretary must be in writing and submitted to the attention of:

Chief Legal Counsel, Kansas Department of Agriculture, 1320 Research Park Drive, Manhattan, Kansas 66502, Fax: (785) 564-6777,

Dated at Ma	inhattan, Kansas	this 27th day of March , 2019.
		this 27th day of March, 2019.
		David W. Barfield, P.E. Chief Engineer
		CHIEF ENGINEER Division of Water Resources
State of Kansas)) SS	Kansas Department of Agriculture
County of Riley)	AND MEN HOUSE

The foregoing instrument was acknowledged before me this 27th day of March , 2019, by David W. Barfield, P.E., Chief Engineer, Division of Water Resources, Kansas Department of Agriculture.

KAREN HUNTER
My Appointment Expires
October 24, 2022
Notary Public

CERTIFICATE OF SERVICE

On this 28 day of North, 2019, I hereby certify that the attached original Approval of Application to Change the Place of Use, the Point of Diversion and the Use Made of the Water Under an Existing Water Right, Water Right, File No. 22,346, dated North 27, 2019, was mailed postage prepaid, first class, US mail to the following:

Toby Dougherty, City Manager CITY OF HAYS City Hall, 16th & Main P.O. Box 490 Hays, KS 67601

With photocopies to:

Jon Quinday, City Manager CITY OF RUSSELL 133 W. 8th Street P.O. Box 112 Russell, KS 67665

David M. Traster FOULSTON SIEFKIN LLP 1551 N. Waterfront Parkway, Suite 100 Wichita, Kansas 67206-4466

Daniel J. Buller FOULSTON SIEFKIN LLP 9225 Indian Creek Parkway, Suite 600 Overland Park, Kansas 66210

John T. Bird
Todd Powell
GLASSMAN BIRD AND POWELL, LLP
Attention: Attorneys for the City of Hays, Kansas
200 West Thirteenth Street
Hays, KS 67601-0727

Kenneth L. Cole WOEŁK & COLE 4 S. Kansas St. P.O. Box 431 Russell, KS 67665-0431

Stafford Field Office Stockton Field Office Big Bend Groundwater Management District No. 5

Harry Charles RDA Staff

KANSAS DEPARTMENT OF AGRICULTURE Mike Beam, Acting Secretary of Agriculture

DIVISION OF WATER RESOURCESDavid W. Barfield, Chief Engineer

APPROVAL OF APPLICATION TO CHANGE THE PLACE OF USE, THE POINT OF DIVERSION AND THE USE MADE OF THE WATER UNDER AN EXISTING WATER RIGHT

WATER RIGHT FILE NO. 27,760

The Chief Engineer, Division of Water Resources, Kansas Department of Agriculture, after due consideration of the written Application for Approval to Change the Place of Use, the Point of Diversion or the Use Made of the Water Under an Existing Water Right, submitted by Toby Dougherty, City Manager, on behalf of the City of Hays, 1507 Main Street, Hays, Kansas 67601, and by Jon Quinday, City Manager, on behalf of the City of Russell, 133 W. 8th Street, Russell, Kansas 67665, and received in this office on June 26, 2015, as amended (the "Change Application"), for approval of changes in the location of the place of use, the point of diversion, and the use made of water under the Certificate of Appropriation issued on June 13, 1997 (the "Certificate"), pursuant to the application for permit to appropriate water for beneficial use regarding the above-mentioned Water Right, File No. 27,760 (the "Water Right"), as modified and amended by the order of the Chief Engineer dated August 18, 1998, approving the application to change the point of diversion, finds that the changes requested in the Change Application are reasonable and will not impair existing rights, that such changes relate to the same local source of supply, and that the Change Application should be and is hereby approved pursuant to K.S.A. 82a-708b and as provided herein.

This approval order (the "Change Approval") is attached as an exhibit to, is incorporated in, and is subject to the terms of that certain Master Order Contingently Approving Change Applications Regarding R9 Water Rights (the "Master Order"), issued by the Chief Engineer concurrently with this Change Approval. The effective date of the changes approved herein for the Water Right shall be as provided in the Master Order. Upon effectiveness as provided in the Master Order:

1. The authorized use made of water for the Water Right shall be:

Municipal Use,

and the authorized locations of the places of use shall be those that are specifically described in **Appendix F** to the Master Order,

and the location of the points of diversion for the Water Right shall be authorized from two (2) wells located as follows:

one (1) well (Well K) located in the Northwest Quarter of the Southwest Quarter of the Northeast Quarter (NW¼SW¼NE¼) of Section 11, more particularly described as being near a point 3,646 feet North and 2,143 feet West of the Southeast corner of said section, in a quantity not to exceed 46.466 million gallons (142.6 acre-feet) of groundwater per calendar year at a diversion rate not in excess of 670 gallons per minute (1.49 c.f.s.), and

File No. 27,760 Page No. 2

one (1) well (Well L) located in the Southwest Quarter of the Northeast Quarter of the Southeast Quarter (SW¼NE¼SE¼) of Section 10, more particularly described as being near a point 1,863 feet North and 883 feet West of the Southeast corner of said section, in a quantity not to exceed 46.434 million gallons (142.5 acre-feet) of groundwater per calendar year at a diversion rate not in excess of 800 gallons per minute (1.78 c.f.s.),

both in Township 26 South, Range 20 West, Edwards County, Kansas,

to be completed within the mapped boundaries as shown on the maps marked Exhibits R, S, T, and U accompanying the Change Application, and pursuant to the Master Order.

- 2. Due to the aforementioned changes, the Water Right shall be reduced to a total authorized quantity not to exceed 92.900 million gallons (285.1 acre-feet) of water per calendar year.
- 3. The following additional conditions of this Change Approval also shall apply to this Water Right:
 - a. Installation of the works for diversion of water shall be completed on or before December 31, 2029, or within any authorized extension of time granted by the Chief Engineer for good cause shown. The Water Right owner shall notify the Chief Engineer when construction of the diversion works has been completed.
 - b. All wells with a diversion rate of 100 gallons per minute or more drilled under the authority of this Change Approval shall have a tube or other device installed in a manner acceptable to, and in accordance with, specifications adopted by the Chief Engineer. This tube or device shall be suitable for making water level measurements and shall be maintained in a condition satisfactory to the Chief Engineer.
 - c. The Water Right owner shall submit to the Chief Engineer a copy of the well log required by the Kansas Department of Health and Environment under the authority of K.S.A. 82a-1212, currently form WWC-5, within 30 days following the drilling of the well at the location authorized herein.
 - d. All diversion works into which any type of chemical or other foreign substance will be injected into the water pumped from the diversion works shall be equipped with an in-line, automatic, quick-closing check valve capable of preventing pollution of the source of the water supply. The type of valve installed shall meet specifications adopted by the Chief Engineer and shall be maintained in an operating condition satisfactory to the Chief Engineer.
 - e. Prior to the use of water, the Water Right owner shall properly install an acceptable water meter on the diversion works authorized for this Water Right, in strict accordance with K.A.R. 5-1-4 through 5-1-12. The Water Right owner shall notify the Chief Engineer when installation of the water meter has been completed. The Water Right owner shall maintain the water meter in an operating condition satisfactory to the Chief Engineer at all times during diversion of water and shall maintain records from which the total quantity of water diverted may be determined. The Water Right owner shall also annually report to the Chief Engineer the reading of said water meter and the total quantity of water diverted. Such records shall be furnished to the Chief Engineer by March 1 following the end of each calendar year.

File No. 27,760 Page No. 3

4. Further, the following Limitations (as that term is defined in the Master Order), shall apply to this Water Right, for which Limitations the Chief Engineer specifically retains jurisdiction and authority to review and modify, as provided in the Master Order:

As provided in the Master Order, this Water Right's rate of diversion from the well described as (Well K): located in the Northwest Quarter of the Southwest Quarter of the Northeast Quarter (NW¼SW¼NE¼) of Section 11, more particularly described as being near a point 3,646 feet North and 2,143 feet West of the Southeast corner of said section, Township 26 South, Range 20 West, Edwards County, Kansas, is subject to a Limitation such that the rate of diversion shall not exceed 700 gallons per minute (1.56 c.f.s.), when this Water Right is combined with Water Right, File Nos. 22,333; 22,334 and 22,335, for municipal use.

As provided in the Master Order, this Water Right's rate of diversion from the well described as (Well L) located in the Southwest Quarter of the Northeast Quarter of the Southeast Quarter (SW¼NE¼SE¼) of Section 10, more particularly described as being near a point 1,863 feet North and 883 feet West of the Southeast corner of said section, Township 26 South, Range 20 West, Edwards County, Kansas, is subject to a Limitation such that the rate of diversion shall not exceed 950 gallons per minute (2.12 c.f.s.), when this Water Right is combined with Water Right, File Nos. 22,338 and 22,339, for municipal use.

As provided in the Master Order, the authorized quantity of water for municipal use under this Water Right is subject to a Limitation (as that term is defined in the Master Order) such that when this Water Right is combined with Water Right, File Nos.: 21,729-D1; 21,729-D2; 21,730; 21,731; 21,732-D1; 21,732-D2; 21,733; 21,734; 21,841; 21,842; 22,325; 22,326; 22,327; 22,329; 22,330; 22,331; 22,332; 22,333; 22,334; 22,335; 22,338; 22,339; 22,340; 22,341; 22,342; 22,343; 22,345; 22,346; 29,816; 30,083; and 30,084 the water used shall not exceed a rolling ten-year aggregate Limitation of 15,640.848 million gallons (48,000 acre-feet) during any, each, and every ten (10) consecutive calendar years (the "Ten-Year Rolling Aggregate Limitation" as defined in the Master Order) at the places of use authorized herein.

As provided in the Master Order, the authorized quantity of water for municipal use under this Water Right is subject to a Limitation such that when this Water Right is combined with Vested Right, File No. RS 008; and Water Right, File Nos. 206; 1,267; 1,861; 17,586; 17,587; 21,729-D1; 21,729-D2; 21,730; 21,731; 21,732-D1; 21,732-D2; 21,733; 21,734; 21,841; 21,842; 22,325; 22,326; 22,327; 22,329; 22,330; 22,331; 22,332; 22,333; 22,334; 22,335; 22,338; 22,339; 22,340; 22,341; 22,342; 22,343; 22,345; and 22,346 the water used shall not exceed 600.000 million gallons (1,841.3 acre-feet) per calendar year (the "Reasonable-Need Limitation" for the City of Russell, as such term is defined and calculated in the Master Order).

As provided in the Master Order, the authorized quantity of water for municipal use under this Water Right is subject to a Limitation such that when this Water Right is combined with Vested Right, File No. EL 002 and Water Right, File Nos. 1,248; 5,757; 18,857; 18,858; 21,729-D1; 21,729-D2; 21,730; 21,731; 21,732-D1; 21,732-D2; 21,733; 21,734; 21,841; 21,842; 22,325; 22,326; 22,327; 22,329; 22,330; 22,331; 22,332; 22,333; 22,334; 22,335; 22,338; 22,339; 22,340; 22,341; 22,342; 22,343; 22,345; and 22,346 the water used shall not exceed 1,847.650 million gallons (5,670.23 acre-feet) per calendar year (the "Reasonable-Need Limitation" for the City of Hays, as such term is defined and calculated in the Master Order).

File No. 27,760 Page No. 4

5. In all other respects, the Certificate, as modified and amended by the aforementioned orders, including the Master Order, remains as issued.

- 6. This Change Approval is contingent and conditioned upon the terms of the Master Order and will not become effective unless and until such time as the Master Order becomes effective.
- 7. Any person who is aggrieved by this Change Approval may file a petition for administrative review by the Secretary pursuant to K.S.A. 82a-708b, K.S.A. 2016 Supp. 82a-1901, and K.S.A. 77-527. K.S.A. 2016 Supp. 82a-1901 applies because the proceeding regarding this matter began before the 2017 amendments became effective. Any petition for administrative review by the Secretary must include a statement of its basis as provided in K.S.A. 77-527(c). This Change Approval will become a final order, without further notice, unless a petition for administrative review by the Secretary pursuant to K.S.A. 82a-708b, K.S.A. 2016 Supp. 82a-1901, and K.S.A. 77-527 is filed within 15 days after the date of service shown on the Certificate of Service. Any request for administrative review by the Secretary must be in writing and submitted to the attention of:

Chief Legal Counsel. Kansas Department of Agriculture, 1320 Research Park Drive, Manhattan, Kansas 66502, Fax: (785) 564-6777.

with copies to those shown in the Certificate of Service.

MATER RESO, Dated at Manhattan, Kansas, this 27th day of March, 2019.

State of Kansas

SS

County of Riley

CHIEF ENGINEER David W. Barfield, P.E.
Chief Engineer
Chief Engine The foregoing instrument was acknowledged before me this 27th day of March, 2019, by David W. Barfield, P.E., Chief Engineer, Division of Water Resources, Kansas Department of Agriculture.

KAREN HUNTER My Appointment Expires

Notary Public

CERTIFICATE OF SERVICE

On this 28 day of \(\), 2019, I hereby certify that the attached original Approval of Application to Change the Place of Use, the Point of Diversion and the Use Made of the Water Under an Existing Water Right, Water Right, File No. 27,760, dated \(\)

Toby Dougherty, City Manager CITY OF HAYS City Hall, 16th & Main P.O. Box 490 Hays, KS 67601

With photocopies to:

Jon Quinday, City Manager CITY OF RUSSELL 133 W. 8th Street P.O. Box 112 Russell, KS 67665

David M. Traster FOULSTON SIEFKIN LLP 1551 N. Waterfront Parkway, Suite 100 Wichita, Kansas 67206-4466

Daniel J. Buller FOULSTON SIEFKIN LLP 9225 Indian Creek Parkway, Suite 600 Overland Park, Kansas 66210

John T. Bird Todd Powell GLASSMAN BIRD AND POWELL, LLP Attention: Attorneys for the City of Hays, Kansas 200 West Thirteenth Street Hays, KS 67601-0727

Kenneth L. Cole WOELK & COLE 4 S. Kansas St. P.O. Box 431 Russell, KS 67665-0431

Stafford Field Office Stockton Field Office Big Bend Groundwater Management District No. 5

KDA Staff

KANSAS DEPARTMENT OF AGRICULTURE Mike Beam, Acting Secretary of Agriculture

DIVISION OF WATER RESOURCESDavid W. Barfield, Chief Engineer

APPROVAL OF APPLICATION TO CHANGE THE PLACE OF USE, THE POINT OF DIVERSION AND THE USE MADE OF THE WATER UNDER AN EXISTING WATER RIGHT

WATER RIGHT FILE NO. 29,816

The Chief Engineer, Division of Water Resources, Kansas Department of Agriculture, after due consideration of the written Application for Approval to Change the Place of Use, the Point of Diversion or the Use Made of the Water Under an Existing Water Right, submitted by Toby Dougherty, City Manager, on behalf of the City of Hays, 1507 Main Street, Hays, Kansas 67601, and by Jon Quinday, City Manager, on behalf of the City of Russell, 133 W. 8th Street, Russell, Kansas 67665, and received in this office on June 26, 2015, as amended (the "Change Application"), for approval of changes in the location of the place of use, the point of diversion, and the use made of water under the Certificate of Appropriation issued on May 10, 1988 (the "Certificate"), pursuant to the application for permit to appropriate water for beneficial use regarding the above-mentioned Water Right, File No. 29,816 (the "Water Right"), as modified and amended by the order of the Chief Engineer dated September 13, 1991, approving the application to change the place of use, finds that the changes requested in the Change Application are reasonable and will not impair existing rights, that such changes relate to the same local source of supply, and that the Change Application should be and is hereby approved pursuant to K.S.A. 82a-708b and as provided herein.

This approval order (the "Change Approval") is attached as an exhibit to, is incorporated in, and is subject to the terms of that certain Master Order Contingently Approving Change Applications Regarding R9 Water Rights (the "Master Order"), issued by the Chief Engineer concurrently with this Change Approval. The effective date of the changes approved herein for the Water Right shall be as provided in the Master Order. Upon effectiveness as provided in the Master Order:

1. The authorized use made of water for the Water Right shall be:

Municipal Use,

and the authorized locations of the places of use shall be those that are specifically described in **Appendix F** to the Master Order,

and the location of the points of diversion for the Water Right shall be authorized from two (2) wells located as follows:

one (1) well (Well E) located in the Northwest Quarter of the Southeast Quarter (NW¼SE¼SE¼) of Section 5, more particularly described as being near a point 1,577 feet North and 901 feet West of the Southeast corner of said section, in a quantity not to exceed 31.933 million gallons (98 acre-feet) of groundwater per calendar year at a diversion rate not in excess of 800 gallons per minute (1.78 c.f.s.), and

File No. 29,816 Page No. 2

one (1) well (Well F) located in the Northwest Quarter of the Southeast Quarter of the Northeast Quarter (NW¼SE¼NE¼) of Section 4, more particularly described as being near a point 4,545 feet North and 1,311 feet West of the Southeast corner of said section, in a quantity not to exceed 29.327 million gallons (90 acre-feet) of groundwater per calendar year at a diversion rate not in excess of 750 gallons per minute (1.67 c.f.s.), and

both in Township 26 South, Range 19 West, Edwards County, Kansas,

to be completed within the mapped boundaries as shown on the maps marked Exhibits N, O, P, and Q accompanying the Change Application, and pursuant to the Master Order.

- 2. The following additional conditions of this Change Approval also shall apply to this Water Right:
 - a. Installation of the works for diversion of water shall be completed on or before December 31, 2029, or within any authorized extension of time granted by the Chief Engineer for good cause shown. The Water Right owner shall notify the Chief Engineer when construction of the diversion works has been completed.
 - b. All wells with a diversion rate of 100 gallons per minute or more drilled under the authority of this Change Approval shall have a tube or other device installed in a manner acceptable to, and in accordance with, specifications adopted by the Chief Engineer. This tube or device shall be suitable for making water level measurements and shall be maintained in a condition satisfactory to the Chief Engineer.
 - c. The Water Right owner shall submit to the Chief Engineer a copy of the well log required by the Kansas Department of Health and Environment under the authority of K.S.A. 82a-1212, currently form WWC-5, within 30 days following the drilling of the well at the location authorized herein.
 - d. All diversion works into which any type of chemical or other foreign substance will be injected into the water pumped from the diversion works shall be equipped with an in-line, automatic, quick-closing check valve capable of preventing pollution of the source of the water supply. The type of valve installed shall meet specifications adopted by the Chief Engineer and shall be maintained in an operating condition satisfactory to the Chief Engineer.
 - e. Prior to the use of water, the Water Right owner shall properly install an acceptable water meter on the diversion works authorized for this Water Right, in strict accordance with K.A.R. 5-1-4 through 5-1-12. The Water Right owner shall notify the Chief Engineer when installation of the water meter has been completed. The Water Right owner shall maintain the water meter in an operating condition satisfactory to the Chief Engineer at all times during diversion of water and shall maintain records from which the total quantity of water diverted may be determined. The Water Right owner shall also annually report to the Chief Engineer the reading of said water meter and the total quantity of water diverted. Such records shall be furnished to the Chief Engineer by March 1 following the end of each calendar year.
- 3. Further, the following Limitations (as that term is defined in the Master Order), shall apply to this Water Right, for which Limitations the Chief Engineer specifically retains jurisdiction and authority to review and modify, as provided in the Master Order:

File No. 29,816 Page No. 3

As provided in the Master Order, this Water Right's rate of diversion from the well described as (Well E) located in the Northwest Quarter of the Southeast Quarter of the Southeast Quarter (NW¼SE¼SE¼) of Section 5, more particularly described as being near a point 1,577 feet North and 901 feet West of the Southeast corner of said section, Township 26 South, Range 19 West, Edwards County, Kansas, is subject to a Limitation such that the rate of diversion shall not exceed 1,270 gallons per minute (2.83 c.f.s.), when this Water Right is combined with Water Right, File No. 21,842, for municipal use.

As provided in the Master Order, this Water Right's rate of diversion from the well described as one (1) well (Well F) located in the Northwest Quarter of the Southeast Quarter of the Northeast Quarter (NW¼SE¼NE¼) of Section 4, more particularly described as being near a point 4,545 feet North and 1,311 feet West of the Southeast corner of said section, Township 26 South, Range 19 West, Edwards County, Kansas, is subject to a Limitation such that the rate of diversion shall not exceed 1,040 gallons per minute (2.32 c.f.s.), when this Water Right is combined with Water Right, File No. 21,841, for municipal use.

As provided in the Master Order, the authorized quantity of water for municipal use under this Water Right is subject to a Limitation (as that term is defined in the Master Order) such that when this Water Right is combined with Water Right, File Nos.: 21,729-D1; 21,729-D2; 21,730; 21,731; 21,732-D1; 21,732-D2; 21,733; 21,734; 21,841; 21,842; 22,325; 22,326; 22,327; 22,329; 22,330; 22,331; 22,332; 22,333; 22,334; 22,335; 22,338; 22,339; 22,340; 22,341; 22,342; 22,343; 22,345; 22,346; 27,760; 30,083; and 30,084 the water used shall not exceed a rolling ten-year aggregate Limitation of 15,640.848 million gallons (48,000 acre-feet) during any, each, and every ten (10) consecutive calendar years (the "Ten-Year Rolling Aggregate Limitation" as defined in the Master Order) at the places of use authorized herein.

As provided in the Master Order, the authorized quantity of water for municipal use under this Water Right is subject to a Limitation such that when this Water Right is combined with Vested Right, File No. RS 008; and Water Right, File Nos. 206; 1,267; 1,861; 17,586; 17,587; 21,729-D1; 21,729-D2; 21,730; 21,731; 21,732-D1; 21,732-D2; 21,733; 21,734; 21,841; 21,842; 22,325; 22,326; 22,327; 22,329; 22,330; 22,331; 22,332; 22,333; 22,334; 22,335; 22,338; 22,339; 22,340; 22,341; 22,342; 22,343; 22,345; 22,346; and 27,760 the water used shall not exceed 600.000 million gallons (1,841.3 acre-feet) per calendar year (the "Reasonable-Need Limitation" for the City of Russell, as such term is defined and calculated in the Master Order).

As provided in the Master Order, the authorized quantity of water for municipal use under this Water Right is subject to a Limitation such that when this Water Right is combined with Vested Right, File No. EL 002 and Water Right, File Nos. 1,248; 5,757; 18,857; 18,858; 21,729-D1; 21,729-D2; 21,730; 21,731; 21,732-D1; 21,732-D2; 21,733; 21,734; 21,841; 21,842; 22,325; 22,326; 22,327; 22,329; 22,330; 22,331; 22,332; 22,333; 22,334; 22,335; 22,338; 22,339; 22,340; 22,341; 22,342; 22,343; 22,345; 22,346; and 27,760 the water used shall not exceed 1,847.650 million gallons (5,670.23 acre-feet) per calendar year (the "Reasonable-Need Limitation" for the City of Hays, as such term is defined and calculated in the Master Order).

4. In all other respects, the Certificate, as modified and amended by the aforementioned orders, including the Master Order, remains as issued.

Page No. 4 File No. 29,816

5. This Change Approval is contingent and conditioned upon the terms of the Master Order and will not become effective unless and until such time as the Master Order becomes effective.

6. Any person who is aggrieved by this Change Approval may file a petition for administrative review by the Secretary pursuant to K.S.A. 82a-708b, K.S.A. 2016 Supp. 82a-1901, and K.S.A. 77-527. K.S.A. 2016 Supp. 82a-1901 applies because the proceeding regarding this matter began before the 2017 amendments became effective. Any petition for administrative review by the Secretary must include a statement of its basis as provided in K.S.A. 77-527(c). This Change Approval will become a final order, without further notice, unless a petition for administrative review by the Secretary pursuant to K.S.A. 82a-708b, K.S.A. 2016 Supp. 82a-1901, and K.S.A. 77-527 is filed within 15 days after the date of service shown on the Certificate of Service. Any request for administrative review by the Secretary must be in writing and submitted to the attention of:

> Chief Legal Counsel, Kansas Department of Agriculture, 1320 Research Park Drive. Manhattan, Kansas 66502, Fax: (785) 564-6777,

with copies to those shown in the Certificate of Service.

Dated at Manhattan, Kansas, this 27th day of March, 2019.

David W. Barfield, P.E. Chief Engineer ivision of Water Resources insas Department of Agriculture

State of Kansas

SS

County of Riley

DAVID W. BAL CHIEF ENGINE CHIEF ENGINE The foregoing instrument was acknowledged before me this 27th day of March, 2019, by David W. Barfield, P.E., Chief Engineer, Division of Water Resources, Kansas Department of Agriculture.

> KAREN HUNTER My Appointment Expires October 24, 2022

CERTIFICATE OF SERVICE

On this 26 day of Now, 2019, I hereby certify that the attached original Approval of Application to Change the Place of Use, the Point of Diversion or the Use Made of the Water Under an Existing Water Right, Water Right, File No. 29,816, dated Now, 27, 2019, was mailed postage prepaid, first class, US mail to the following:

Toby Dougherty, City Manager CITY OF HAYS City Hall, 16th & Main P.O. Box 490 Hays, KS 67601

With photocopies to:

Jon Quinday, City Manager CITY OF RUSSELL 133 W. 8th Street P.O. Box 112 Russell, KS 67665

David M. Traster FOULSTON SIEFKIN LLP 1551 N. Waterfront Parkway, Suite 100 Wichita, Kansas 67206-4466

Daniel J. Buller FOULSTON SIEFKIN LLP 9225 Indian Creek Parkway, Suite 600 Overland Park, Kansas 66210

John T. Bird
Todd Powell
GLASSMAN BIRD AND POWELL, LLP
Attention: Attorneys for the City of Hays, Kansas
200 West Thirteenth Street
Hays, KS 67601-0727

Kenneth L. Cole WOELK & COLE 4 S. Kansas St. P.O. Box 431 Russell, KS 67665-04301

Stafford Field Office Stockton Field Office Big Bend Groundwater Management District No. 5

KDA Staff

KANSAS DEPARTMENT OF AGRICULTURE

Mike Beam, Acting Secretary of Agriculture

DIVISION OF WATER RESOURCES
David W. Barfield, Chief Engineer

APPROVAL OF APPLICATION TO CHANGE THE PLACE OF USE, THE POINT OF DIVERSION AND THE USE MADE OF THE WATER UNDER AN EXISTING WATER RIGHT

WATER RIGHT FILE NO. 30,083

The Chief Engineer, Division of Water Resources, Kansas Department of Agriculture, after due consideration of the written Application for Approval to Change the Place of Use, the Point of Diversion or the Use Made of the Water Under an Existing Water Right; submitted by Toby Dougherty, City Manager, on behalf of the City of Hays, 1507 Main Street, Hays, Kansas 67601, and by Jon Quinday, City Manager, on behalf of the City of Russell, 133 W. 8th Street, Russell, Kansas 67665, and received in this office on June 26, 2015, as amended (the "Change Application"), for approval of changes in the location of the place of use, the point of diversion, and the use made of water under the Certificate of Appropriate water for beneficial use regarding the above-mentioned Water Right, File No. 30,083 (the "Water Right"), as modified and amended by the order of the Chief Engineer dated June 1, 2007, correcting the location of the point of diversion, finds that the changes requested in the Change Application are reasonable and will not impair existing rights, that such changes relate to the same local source of supply, and that the Change Application should be and is hereby approved pursuant to K.S.A. 82a-708b and as provided herein.

This approval order (the "Change Approval") is attached as an exhibit to, is incorporated in, and is subject to the terms of that certain Master Order Contingently Approving Change Applications Regarding R9 Water Rights (the "Master Order"), issued by the Chief Engineer concurrently with this Change Approval. The effective date of the changes approved herein for the Water Right shall be as provided in the Master Order. Upon effectiveness as provided in the Master Order:

1. The authorized use made of water for the Water Right shall be:

Municipal Use,

and the authorized locations of the places of use shall be those that are specifically described in **Appendix F** to the Master Order,

and the location of the point of diversion for the Water Right shall be authorized from one (2) wells located as follows:

one (1) well (Well M) located in the Southwest Quarter of the Northeast Quarter (SW¼NE¼NE½) of Section 15, more particularly described as being near a point 4,367 feet North and 1,228 feet West of the Southeast corner of said section, in a quantity not to exceed 22.712 million gallons (69.7 acre-feet) of groundwater per calendar year at a diversion rate not in excess of 455 gallons per minute (1.02 c.f.s.), Township 26 South, Range 20 West, Edwards County, Kansas,

File No. 30,083 Page No. 2

to be completed within the mapped boundaries as shown on the maps marked Exhibits L, and M accompanying the Change Application, and pursuant to the Master Order.

- 2. Due to the aforementioned changes, the Water Right shall be reduced to a total authorized rate of diversion not to exceed 455 gallons per minute (1.02 c.f.s.).
- 3. The following additional conditions of this Change Approval also shall apply to this Water Right:
 - a. Installation of the works for diversion of water shall be completed on or before December 31, 2029, or within any authorized extension of time granted by the Chief Engineer for good cause shown. The Water Right owner shall notify the Chief Engineer when construction of the diversion works has been completed.
 - b. All wells with a diversion rate of 100 gallons per minute or more drilled under the authority of this Change Approval shall have a tube or other device installed in a manner acceptable to, and in accordance with, specifications adopted by the Chief Engineer. This tube or device shall be suitable for making water level measurements and shall be maintained in a condition satisfactory to the Chief Engineer.
 - c. The Water Right owner shall submit to the Chief Engineer a copy of the well log required by the Kansas Department of Health and Environment under the authority of K.S.A. 82a-1212, currently form WWC-5, within 30 days following the drilling of the well at the location authorized herein.
 - d. All diversion works into which any type of chemical or other foreign substance will be injected into the water pumped from the diversion works shall be equipped with an in-line, automatic, quick-closing check valve capable of preventing pollution of the source of the water supply. The type of valve installed shall meet specifications adopted by the Chief Engineer and shall be maintained in an operating condition satisfactory to the Chief Engineer.
 - e. Prior to the use of water, the Water Right owner shall properly install an acceptable water meter on the diversion works authorized for this Water Right, in strict accordance with K.A.R. 5-1-4 through 5-1-12. The Water Right owner shall notify the Chief Engineer when installation of the water meter has been completed. The Water Right owner shall maintain the water meter in an operating condition satisfactory to the Chief Engineer at all times during diversion of water and shall maintain records from which the total quantity of water diverted may be determined. The Water Right owner shall also annually report to the Chief Engineer the reading of said water meter and the total quantity of water diverted. Such records shall be furnished to the Chief Engineer by March 1 following the end of each calendar year.
- 4. Further, the following Limitations (as that term is defined in the Master Order), shall apply to this Water Right, for which Limitations the Chief Engineer specifically retains jurisdiction and authority to review and modify, as provided in the Master Order:

As provided in the Master Order, this Water Right is subject to a Limitation such that when this Water Right is combined with Water Right, File Nos. 22,340; 22,341; and 22,342, the total rate of diversion shall not exceed 950 gallons per minute (2.12 c.f.s.) for municipal use from the point of diversion authorized herein.

File No. 30,083 Page No. 3

As provided in the Master Order, the authorized quantity of water for municipal use under this Water Right is subject to a Limitation (as that term is defined in the Master Order) such that when this Water Right is combined with Water Right, File Nos.: 21,729-D1; 21,729-D2; 21,730; 21,731; 21,732-D1; 21,732-D2; 21,733; 21,734; 21,841; 21,842; 22,325; 22,326; 22,327; 22,329; 22,330; 22,331; 22,332; 22,333; 22,334; 22,335; 22,338; 22,339; 22,340; 22,341; 22,342; 22,343; 22,345; 22,346; 27,760; 29,816; and 30,084 the water used shall not exceed a rolling ten-year aggregate Limitation of 15,640.848 million gallons (48,000 acre-feet) during any, each, and every ten (10) consecutive calendar years (the "Ten-Year Rolling Aggregate Limitation" as defined in the Master Order) at the places of use authorized herein.

As provided in the Master Order, the authorized quantity of water for municipal use under this Water Right is subject to a Limitation such that when this Water Right is combined with Vested Right, File No. RS 008; and Water Right, File Nos. 206; 1,267; 1,861; 17,586; 17,587; 21,729-D1; 21,729-D2; 21,730; 21,731; 21,732-D1; 21,732-D2; 21,733; 21,734; 21,841; 21,842; 22,325; 22,326; 22,327; 22,329; 22,330; 22,331; 22,332; 22,333; 22,334; 22,335; 22,338; 22,339; 22,340; 22,341; 22,342; 22,343; 22,345; 22,346; 27,760; and 29,816 the water used shall not exceed 600.000 million gallons (1,841.3 acre-feet) per calendar year (the "Reasonable-Need Limitation" for the City of Russell, as such term is defined and calculated in the Master Order).

As provided in the Master Order, the authorized quantity of water for municipal use under this Water Right is subject to a Limitation such that when this Water Right is combined with Vested Right, File No. EL 002 and Water Right, File Nos. 1,248; 5,757; 18,857; 18,858; 21,729-D1; 21,729-D2; 21,730; 21,731; 21,732-D1; 21,732-D2; 21,733; 21,734; 21,841; 21,842; 22,325; 22,326; 22,327; 22,329; 22,330; 22,331; 22,332; 22,333; 22,334; 22,335; 22,338; 22,339; 22,340; 22,341; 22,342; 22,343; 22,345; 22,346; 27,760; and 29,816 the water used shall not exceed 1,847.650 million gallons (5,670.23 acre-feet) per calendar year (the "Reasonable-Need Limitation" for the City of Hays, as such term is defined and calculated in the Master Order).

- 5. In all other respects, the Certificate, as modified and amended by the aforementioned orders, including the Master Order, remains as issued.
- 6. This Change Approval is contingent and conditioned upon the terms of the Master Order and will not become effective unless and until such time as the Master Order becomes effective.
- 7. Any person who is aggrieved by this Change Approval may file a petition for administrative review by the Secretary pursuant to K.S.A. 82a-708b, K.S.A. 2016 Supp. 82a-1901, and K.S.A. 77-527. K.S.A. 2016 Supp. 82a-1901 applies because the proceeding regarding this matter began before the 2017 amendments became effective. Any petition for administrative review by the Secretary must include a statement of its basis as provided in K.S.A. 77-527(c). This Change Approval will become a final order, without further notice, unless a petition for administrative review by the Secretary pursuant to K.S.A. 82a-708b, K.S.A. 2016 Supp. 82a-1901, and K.S.A. 77-527 is filed within 15 days after the date of service shown on the Certificate of Service. Any request for administrative review by the Secretary must be in writing and submitted to the attention of:

Chief Legal Counsel, Kansas Department of Agriculture, 1320 Research Park Drive, Manhattan, Kansas 66502, Fax: (785) 564-6777, Dated at Manhattan, Kansas, this 27th day of March, 2019.

TER RESOLUTION BARFELD ON BARFELD	Mand w Derlin
OSMANDW BARFIELD ON CHIEF ENGINEER	David W. Barfield, P.E. Chief Engineer Givision of Water Resources Chief Engineer Chief Engineer

State of Kansas

SS

County of Riley

The foregoing instrument was acknowledged before me this 27th day of March, 2019, by David W. Barfield, P.E., Chief Engineer, Division of Water Resources, Kansas Department of Agriculture.

KAREN HUNTER | / My Appointment Expires October 24, 2022

Notary Public

CERTIFICATE OF SERVICE

On this 26 day of (120, 2019, I hereby certify that the attached original Approval of Application to Change the Place of Use, the Point of Diversion and the Use Made of the Water Under an Existing Water Right, Water Right, File No. 30,083, dated (127), 2019, was mailed postage prepaid, first class, US mail to the following:

Toby Dougherty, City Manager CITY OF HAYS City Hall, 16th & Main P.O. Box 490 Hays, KS 67601

With photocopies to:

Jon Quinday, City Manager CITY OF RUSSELL 133 W. 8th Street P.O. Box 112 Russell, KS 67665

David M. Traster FOULSTON SIEFKIN LLP 1551 N. Waterfront Parkway, Suite 100 Wichita, Kansas 67206-4466

Daniel J. Buller FOULSTON SIEFKIN LLP 9225 Indian Creek Parkway, Suite 600 Overland Park, Kansas 66210

John T. Bird Todd Powell GLASSMAN BIRD AND POWELL, LLP Attention: Attorneys for the City of Hays, Kansas 200 West Thirteenth Street Hays, KS 67601-0727

Kenneth L. Cole WOELK & COLE 4 S. Kansas St. P.O. Box 431 Russell, KS 67665-0431

Stafford Field Office Stockton Field Office Big Bend Groundwater Management District No. 5

Larr KDA Staff

KANSAS DEPARTMENT OF AGRICULTURE Mike Beam, Acting Secretary of Agriculture

DIVISION OF WATER RESOURCESDavid W. Barfield, Chief Engineer

APPROVAL OF APPLICATION TO CHANGE THE PLACE OF USE, THE POINT OF DIVERSION AND THE USE MADE OF THE WATER UNDER AN EXISTING WATER RIGHT

WATER RIGHT FILE NO. 30,084

The Chief Engineer, Division of Water Resources, Kansas Department of Agriculture, after due consideration of the written Application for Approval to Change the Place of Use, the Point of Diversion or the Use Made of the Water Under an Existing Water Right, submitted by Toby Dougherty, City Manager, on behalf of the City of Hays, 1507 Main Street, Hays, Kansas 67601, and by Jon Quinday, City Manager, on behalf of the City of Russell, 133 W. 8th Street, Russell, Kansas 67665, and received in this office on June 26, 2015, as amended (the "Change Application"), for approval of changes in the location of the place of use, the point of diversion, and the use made of water under the Certificate of Appropriation issued on June 11, 1987 (the "Certificate"), pursuant to the application for permit to appropriate water for beneficial use regarding the above-mentioned Water Right, File No. 30,084 (the "Water Right"), as modified and amended by the order of the Chief Engineer dated January 3, 1994, approving the application to change the location of the place of use and point of diversion, finds that the changes requested in the Change Application are reasonable and will not impair existing rights, that such changes relate to the same local source of supply, and that the Change Application should be and is hereby approved pursuant to K.S.A. 82a-708b and as provided herein.

This approval order (the "Change Approval") is attached as an exhibit to, is incorporated in, and is subject to the terms of that certain Master Order Contingently Approving Change Applications Regarding R9 Water Rights (the "Master Order"), issued by the Chief Engineer concurrently with this Change Approval. The effective date of the changes approved herein for the Water Right shall be as provided in the Master Order. Upon effectiveness as provided in the Master Order:

1. The authorized use made of water for the Water Right shall be:

Municipal Use.

and the authorized locations of the places of use shall be those that are specifically described in **Appendix F** to the Master Order,

and the location of the point of diversion for the Water Right shall be authorized from one (2) wells located as follows:

one (1) well (Well J) located in the Northeast Quarter of the Southwest Quarter of the Southwest Quarter (NE½SW½SW½) of Section 1, more particularly described as being near a point 1,634 feet North and 4,078 feet West of the Southeast corner of said section, in a quantity not to exceed 24.439 million gallons (75 acre-feet) of groundwater per calendar year at a diversion rate not in excess of 700 gallons per minute (1.56 c.f.s.), Township 26 South, Range 20 West, Edwards County, Kansas,

File No. 30,084 Page No. 2

to be completed within the mapped boundaries as shown on the maps marked Exhibits L, and M accompanying the Change Application, and pursuant to the Master Order.

- 2. Due to the aforementioned changes, the Water Right shall be reduced to a total authorized rate of diversion not to exceed 700 gallons per minute (1.56 c.f.s.).
- 3. The following additional conditions of this Change Approval also shall apply to this Water Right:
 - a. Installation of the works for diversion of water shall be completed on or before December 31, 2029, or within any authorized extension of time granted by the Chief Engineer for good cause shown. The Water Right owner shall notify the Chief Engineer when construction of the diversion works has been completed.
 - b. All wells with a diversion rate of 100 gallons per minute or more drilled under the authority of this Change Approval shall have a tube or other device installed in a manner acceptable to, and in accordance with, specifications adopted by the Chief Engineer. This tube or device shall be suitable for making water level measurements and shall be maintained in a condition satisfactory to the Chief Engineer.
 - c. The Water Right owner shall submit to the Chief Engineer a copy of the well log required by the Kansas Department of Health and Environment under the authority of K.S.A. 82a-1212, currently form WWC-5, within 30 days following the drilling of the well at the location authorized herein.
 - d. All diversion works into which any type of chemical or other foreign substance will be injected into the water pumped from the diversion works shall be equipped with an in-line, automatic, quick-closing check valve capable of preventing pollution of the source of the water supply. The type of valve installed shall meet specifications adopted by the Chief Engineer and shall be maintained in an operating condition satisfactory to the Chief Engineer.
 - e. Prior to the use of water, the Water Right owner shall properly install an acceptable water meter on the diversion works authorized for this Water Right, in strict accordance with K.A.R. 5-1-4 through 5-1-12. The Water Right owner shall notify the Chief Engineer when installation of the water meter has been completed. The Water Right owner shall maintain the water meter in an operating condition satisfactory to the Chief Engineer at all times during diversion of water and shall maintain records from which the total quantity of water diverted may be determined. The Water Right owner shall also annually report to the Chief Engineer the reading of said water meter and the total quantity of water diverted. Such records shall be furnished to the Chief Engineer by March 1 following the end of each calendar year.
- 4. Further, the following Limitations (as that term is defined in the Master Order), shall apply to this Water Right, for which Limitations the Chief Engineer specifically retains jurisdiction and authority to review and modify, as provided in the Master Order:

As provided in the Master Order, this Water Right is subject to a Limitation such that when this Water Right is combined with Water Right, File Nos. 22,329; 22,330; 22,331 and 22,332, the total rate of diversion shall not exceed 700 gallons per minute (1.56 c.f.s.) for municipal use from the point of diversion authorized herein.

File No. 30,084 Page No. 3

As provided in the Master Order, the authorized quantity of water for municipal use under this Water Right is subject to a Limitation (as that term is defined in the Master Order) such that when this Water Right is combined with Water Right, File Nos.: 21,729-D1; 21,729-D2; 21,730; 21,731; 21,732-D1; 21,732-D2; 21,733; 21,734; 21,841; 21,842; 22,325; 22,326; 22,327; 22,329; 22,330; 22,331; 22,332; 22,333; 22,334; 22,335; 22,338; 22,339; 22,340; 22,341; 22,342; 22,343; 22,345; 22,346; 27,760; 29,816; and 30,083 the water used shall not exceed a rolling ten-year aggregate Limitation of 15,640.848 million gallons (48,000 acre-feet) during any, each, and every ten (10) consecutive calendar years (the "Ten-Year Rolling Aggregate Limitation" as defined in the Master Order) at the places of use authorized herein.

As provided in the Master Order, the authorized quantity of water for municipal use under this Water Right is subject to a Limitation such that when this Water Right is combined with Vested Right, File No. RS 008; and Water Right, File Nos. 206; 1,267; 1,861; 17,586; 17,587; 21,729-D1; 21,729-D2; 21,730; 21,731; 21,732-D1; 21,732-D2; 21,733; 21,734; 21,841; 21,842; 22,325; 22,326; 22,327; 22,329; 22,330; 22,331; 22,332; 22,333; 22,334; 22,335; 22,338; 22,339; 22,340; 22,341; 22,342; 22,343; 22,345; 22,346; 27,760; 29,816; and 30,083 the water used shall not exceed 600,000 million gallons (1,841.3 acre-feet) per calendar year (the "Reasonable-Need Limitation" for the City of Russell, as such term is defined and calculated in the Master Order).

As provided in the Master Order, the authorized quantity of water for municipal use under this Water Right is subject to a Limitation such that when this Water Right is combined with Vested Right, File No. EL 002 and Water Right, File Nos. 1,248; 5,757; 18,857; 18,858; 21,729-D1; 21,729-D2; 21,730; 21,731; 21,732-D1; 21,732-D2; 21,733; 21,734; 21,841; 21,842; 22,325; 22,326; 22,327; 22,329; 22,330; 22,331; 22,332; 22,333; 22,334; 22,335; 22,338; 22,339; 22,340; 22,341; 22,342; 22,343; 22,345; 22,346; 27,760; 29,816; and 30,083 the water used shall not exceed 1,847.650 million gallons (5,670.23 acre-feet) per calendar year (the "Reasonable-Need Limitation" for the City of Hays, as such term is defined and calculated in the Master Order).

- 5. In all other respects, the Certificate, as modified and amended by the aforementioned orders, including the Master Order, remains as issued.
- 6. This Change Approval is contingent and conditioned upon the terms of the Master Order and will not become effective unless and until such time as the Master Order becomes effective.
- 7. Any person who is aggrieved by this Change Approval may file a petition for administrative review by the Secretary pursuant to K.S.A. 82a-708b, K.S.A. 2016 Supp. 82a-1901, and K.S.A. 77-527. K.S.A. 2016 Supp. 82a-1901 applies because the proceeding regarding this matter began before the 2017 amendments became effective. Any petition for administrative review by the Secretary must include a statement of its basis as provided in K.S.A. 77-527(c). This Change Approval will become a final order, without further notice, unless a petition for administrative review by the Secretary pursuant to K.S.A. 82a-708b, K.S.A. 2016 Supp. 82a-1901, and K.S.A. 77-527 is filed within 15 days after the date of service shown on the Certificate of Service. Any request for administrative review by the Secretary must be in writing and submitted to the attention of:

Chief Legal Counsel, Kansas Department of Agriculture, 1320 Research Park Drive, Manhattan, Kansas 66502, Fax: (785) 564-6777,

Dated at Ma	inhattan, Kansa	s, this 27th day of March, 2019.
•		MATER RESOURCE
		David W. Barfield, P.E. Chief Engineer Division of Water Resources
State of Kansas)	OF PARTMENT OF KINNS Department of Agriculture
County of Riley) SS)	

The foregoing instrument was acknowledged before me this 27th day of March, 2019, by David W. Barfield, P.E., Chief Engineer, Division of Water Resources, Kansas Department of Agriculture.

KAREN HUNTER
My Appointment Expires
October 24, 2022
Notary Public

CERTIFICATE OF SERVICE

On this 20day of March, 2019, I hereby certify that the attached original Approval of Application to Change the Place of Use, the Point of Diversion and the Use Made of the Water Under an Existing Water Right, Water Right, File No. 30,084, dated March 27, 2019, was mailed postage prepaid, first class, US mail to the following:

Toby Dougherty, City Manager CITY OF HAYS City Hall, 16th & Main P.O. Box 490 Hays, KS 67601

With photocopies to:

Jon Quinday, City Manager CITY OF RUSSELL 133 W. 8th Street P.O. Box 112 Russell, KS 67665

David M. Traster FOULSTON SIEFKIN LLP 1551 N. Waterfront Parkway, Suite 100 Wichita, Kansas 67206-4466

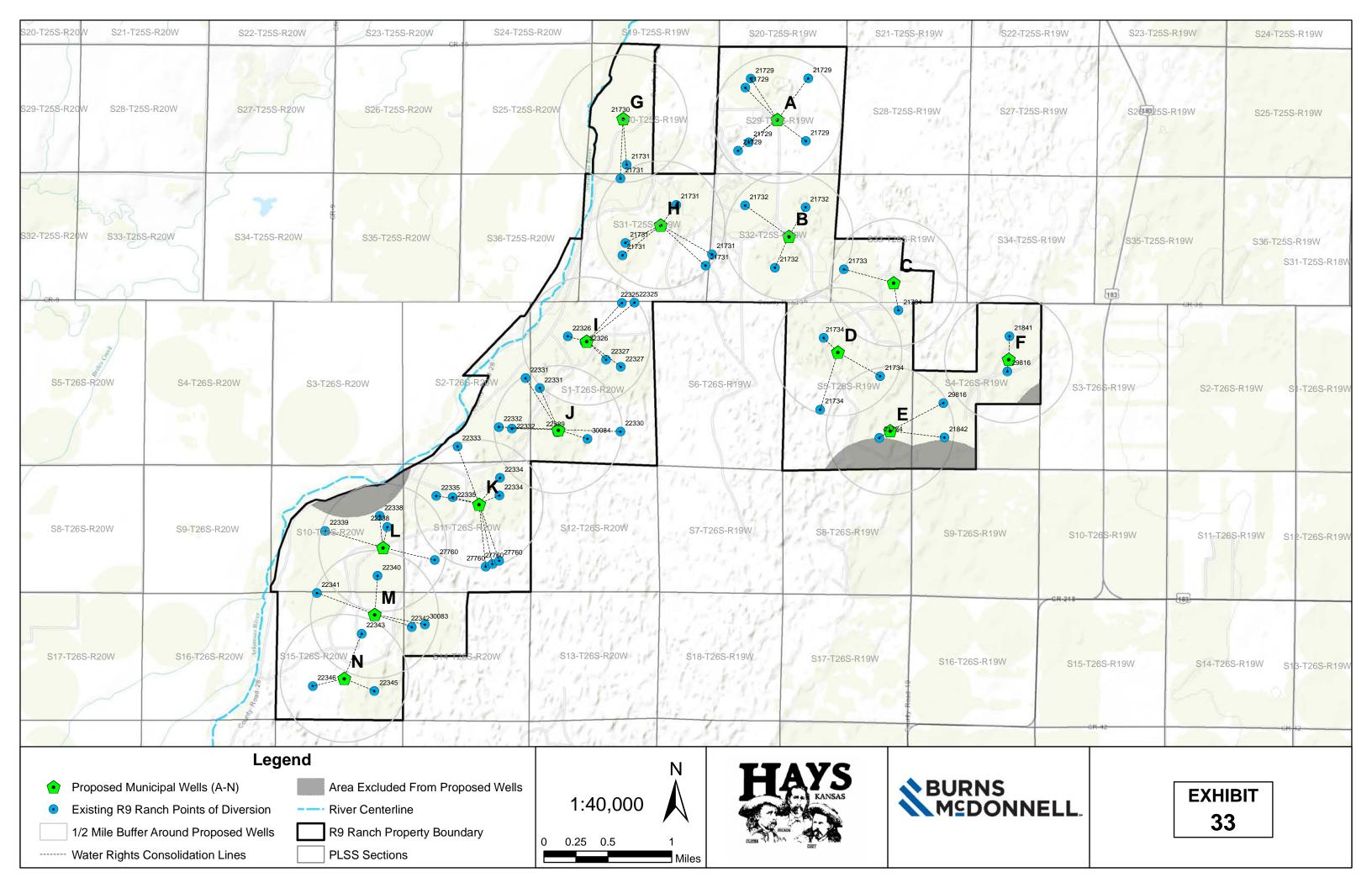
Daniel J. Buller FOULSTON SIEFKIN LLP 9225 Indian Creek Parkway, Suite 600 Overland Park, Kansas 66210

John T. Bird Todd Powell GLASSMAN BIRD AND POWELL, LLP Attention: Attorneys for the City of Hays, Kansas 200 West Thirteenth Street Hays, KS 67601-0727

Kenneth L. Cole WOELK & COLE 4 S. Kansas St. P.O. Box 431 Russell, KS 67665-0431

Stafford Field Office Stockton Field Office Big Bend Groundwater Management District No. 5

KDA Staff




Water Level & Water Quality Monitoring Plan for the R9 Ranch

prepared for

City of Hays, Kansas



City of Russell, Kansas



February 2019



1.0 Introduction

Burns & McDonnell, Inc. (Burns & McDonnell) has developed this Water Level and Water Quality Monitoring Plan (Plan) for the R9 Ranch to support the development and operation of the property for municipal water supply. This Plan outlines the standard practices that will be used to monitor the groundwater levels and quality throughout the aquifer underlying the R9 Ranch. Since the water will be used as a public drinking water supply, the Cities of Hays and Russell, KS (Cities) will also be conducting water quality sampling in accordance with the Kansas Department of Health and Environment (KDHE) regulations and the Safe Drinking Water Act (SDWA) requirements.

The purpose of this Plan is to provide a detailed scope of work and methodology for the gathering of water quality and water level information. The primary objectives of the water level and water quality monitoring plan include:

- Establish the locations of observation wells on the R9 Ranch property.
- Describe water level measurement sites, method of measurement, and frequency of measurement.
- Describe water quality sample collection sites, methodology, frequency, and constituents to be sampled for in addition to KDHE and SDWA requirements for the development and operation of a public water supply.

2.0 OBSERVATION WELLS

The R9 Ranch property contains a total of fifteen (15) existing observation wells. These wells were originally installed as part of an initial site evaluation completed by Groundwater Associates in 1995. These observation wells were completed in the aquifer at total depths ranging from 38 to 131 feet. Each well is constructed of 2-inch PVC casing and mill cut PVC screen. The names and coordinates of the observation wells are listed in Table 1, and shown on Figure 1.

3.0 MUNICIPAL WELLS

The municipal well field that will be constructed for municipal water supply at the R9 Ranch is currently anticipated to be constructed in multiple phases. Each municipal well will be constructed with a water level measurement port such that manual measurements can be taken utilizing an electronic measurement tape. The names and coordinates of the currently proposed municipal wells are listed in Table 2, and shown on Figure 1.



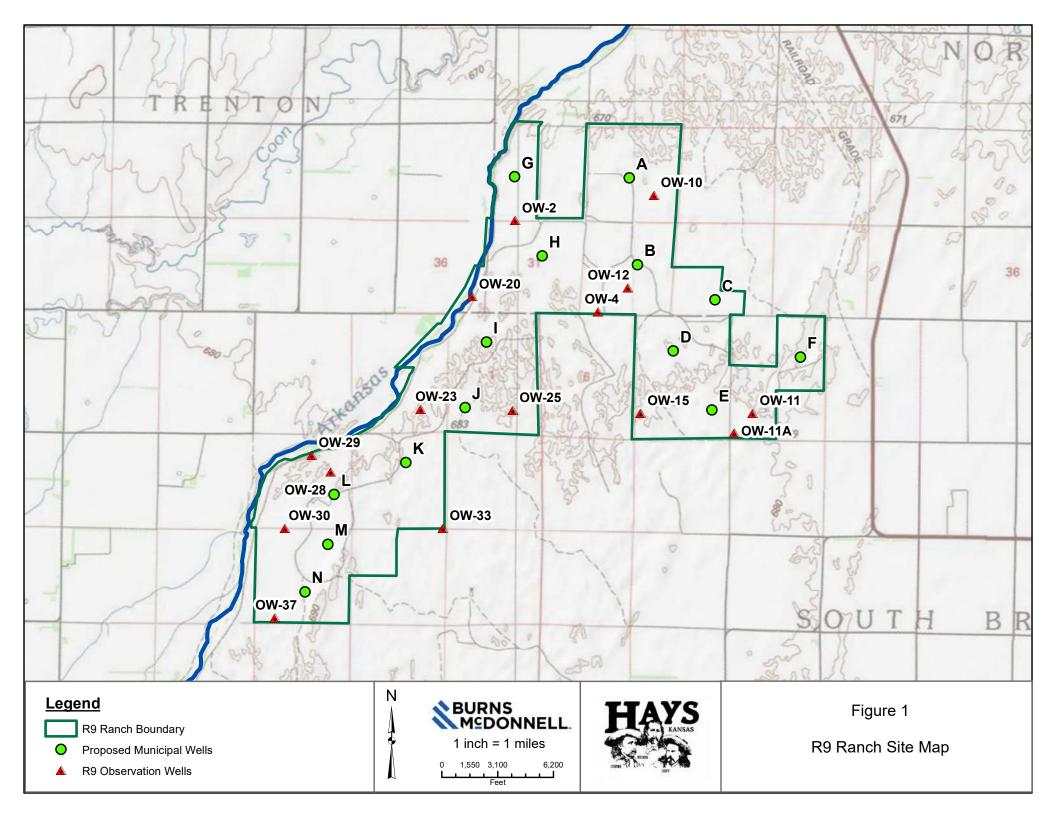


Table 1
R9 Ranch Observation Well Locations

Observation	UTM NAD83	UTM NAD83	Legal
Well Name	Easting	Northing	Description
OW-2	459934	4188151	30FT NE OF PIVOT
OW-4	461346	4186613	SE OF CIRCLE 4
OW-10	462281	4188587	22FT NE OF PIVOT
OW-11	463663	4184572	30FT NE OF PIVOT
OW-11A	463973	4184906	SW OF CIRCLE 11
OW-12	461850	4187020	24FT SW OF PIVOT
OW-15	462074	4184897	SW OF CIRCLE 15
OW-20	459211	4186856	N OF CIRCLE 20
OW-23	458351	4184946	30FT N OF PIVOT
OW-25	459908	4184937	30 FT N OF PIVOT
OW-28	456834	4183880	30FT N OF PIVOT
OW-29	456512	4184154	NE OF CIRCLE 29
OW-30	456063	4182921	29FT W OF PIVOT
OW-33	458736	4182935	SE OF CIRCLE 33
OW-37	455904	4181403	SW OF CIRCLE 37
Future OW	To Be Determined	To Be Determined	East of Municipal Well F

Table 2
R9 Ranch Municipal Well Locations

Municipal	UTM NAD83	UTM NAD83
Well Name	Easting	Northing
Α	461875	4188879
В	462020	4187410
С	463337	4186824
D	462635	4185953
E	463292	4184960
F	464785	4185861
G	459934	4188890
Н	460406	4187550
I	459473	4186087
J	459116	4184975
K	458120	4184039
L	456908	4183492
M	456804	4182650
N	456422	4181844



3.0 WATER LEVEL MONITORING

Water levels will be collected from the observation wells identified in Table 1 and each of the municipal wells once they are constructed. Once Municipal Well F is constructed, an Observation Well will be installed between it and the property boundary and added to the monitoring schedule. Water level measurement procedures and water level measurement frequency are described below.

3.1 Measurement Procedures

Water levels will be collected manually from the observation wells identified in Table 1 and each municipal well at the R9 Ranch after they are constructed using a calibrated electronic or steel measurement tape. The following items shall be recorded at each site during a manual measurement of water levels:

- Well Name, Time of Day, Date, and Personnel completing the measurement.
- Depth to Water to the nearest hundredth of an inch from an established static measuring point.
- Where possible, the total depth of the well shall be verified with a weighted tape to check for signs of casing failure or sedimentation.

The municipal wells may be constructed with water level transducers that provide feedback to a central City Supervisory Control and Data Acquisition (SCADA) system. This system may also facilitate additional digital logging and trending of water level information.

3.2 Measurement Frequency

Manual water level measurements will be collected quarterly. The quarterly water level measurement frequency is ideal for capturing water level changes and responses over a range of varying groundwater demand and hydrologic conditions. To achieve consistent annual trending of static water level conditions, the first quarterly measurement will be taken during January. Water level measurements will be collected at the times described below:

- Quarterly Measurement 1 (Static Conditions Q1) January
- Quarterly Measurement 2 (Q2) March/April
- Quarterly Measurement 3 (Q3) July/August
- Quarterly Measurement 4 (Q4) September/October

If water level transducers and a SCADA system are implemented at the municipal wells, the digital recording of water levels will occur on a monthly basis at a minimum. Quarterly manual



water level measurements can be compared to SCADA equipment recordings for verification of SCADA equipment and transducer accuracy.

4.0 WATER QUALITY MONITORING

There are several key parameters in the groundwater at the R9 Ranch with the potential to impact the development and operation of the property as a public water supply. These parameters mainly include nitrate and elevated sulfate concentrations. Additionally, chloride and hardness have also been detected at elevated levels on the R9 Ranch property.

To monitor the groundwater quality on the R9 Ranch, the Cities will complete a full water quality analysis as required to meet the KDHE and SDWA water quality testing parameters for development and testing of public water supply sources. In addition, water quality monitoring will be completed for the following constituents at each of the observation wells identified in Table 1:

Nitrate	Chloride	Potassium	Sodium
Fluoride	Sulfate	Iron	Manganese
Alkalinity	Bicarbonate	рН	Total Dissolved Solids (TDS)
Calcium	Magnesium	Hardness	

4.1 Sampling Procedures

Samples will be collected from the observation wells identified in Table 1 in accordance with the standard methods defined in the United States Environmental Protection Agency (EPA) Handbook for Sampling and Sample Preservation of Water and Wastewater. Samples will be collected in containers prepared by the lab contracted for completion of the analysis as well as packaged and delivered in a manner consistent with lab requirements. Field measurements of temperature, pH, and conductivity will be recorded for each sample.

4.2 Sampling Frequency

Water quality samples will be collected semi-annually from the observation wells identified in Table 1. This monitoring frequency is ideal for capturing any changes in the groundwater chemistry over a range of varying groundwater demand and hydrologic conditions. Semi-annual sampling of the observation wells will be completed according to the following schedule:

- Observation wells will be sampled once during the during the month of January
- Observation wells be sampled once during the month of either July or August



4.3 Laboratory Analysis

Water quality samples from the observation wells identified in Table 1 will be sent to a KDHE certified laboratory for analysis.

5.0 REPORTING & DATA ANALYSIS

Water level and water quality information will be evaluated, and a report generated annually and submitted to DWR and GMD5. The DWR Chief Engineer may periodically review the results of the report and authorize a reduction in the scope of the monitoring plan or reporting requirements if appropriate.

The report will include:

- an evaluation of the analytical results,
- a groundwater surface elevation contour map,
- a map showing the areal distribution of nitrate concentrations,
- a map showing the areal distribution of sulfate concentrations,
- a map showing the areal distribution of chloride concentrations,
- a map showing the areal distribution of TDS concentrations,
- hydrographs of the observation well water levels illustrating the historical water level trends with time, and
- tables containing the analytical data results.

